

## SAVANNAH SPORT FISHING CLUB



## **2023 MEMBER HANDBOOK**

www.ssfc.org

## **46 YEARS**

### **FORD F-SERIES**

**AMERICAS BEST SELLING TRUCKS** 

THANK YOU FOR BUYING FROM OC! MAY GOD BLESS AMERICA! 843-288-0101 www.goseeocford.com COME SEE THE NEW BRONCO



#### CONTENTS

Letter from President	
From the Chaplain	
Officers and Directors	
Committees	
Tournament Committees	6
Tournament and Membership Meeting Schedule	8
Club History	10-18
SSFC Special Funds At Work	18-19
Bylaws	21-25
Committee Responsibilities	26-28
Tournament Procedures and Rules	29-34
IGFA International Angling Rules	35-48
Record Catch Regulations	49-56
Application for Certification of Record Fish and Billfish Registry	
Member Roster	
Boat Roster	67-73
Georgia's Artificial Reef and Grays Reef	75-106
Tide Čalendar	107-119
Perpetual Trophies Descriptions	
Annual Award Recipients	122-129
2022 Championship Standings	
2022 Tournament Results	130-134
Line Class Club Records	
Billfish & Tarpon Registries	
State of Georgia Gamefish Records	149-150
Offshore Maps/Drops	
Tournament Scoring Sheet	

Advertisers	
Ambos Oyster Company Atlantic Waste Services	
Atlantic Waste Services	Membership Tab
Bahama Joe's	
Barksdale	
Bruce Greene Construction	
Carco Properties	
Classic Craft Dental	Awards Tab
Coomer Coomer & Routhier	Back Cover (Outside)
Crescent Towing	
Dobbs Equipment	Reef Info Tab
Donnelly Yachts	
Enmark	
First Chatham Bank	
Flow South	
Gro-Masters	
Hale Marine Services	Rules Tab
Harkleroad	
Harkleroad Inflatables	

Intracoastal Concrete Construction	
Islands Travel	
J. Parker LTD	
JIT Warehousing & Logistics	Records Tab
Joey's Bait House	
Kev Contact	
Live by the Tides Designs	
M3 Electronics	
MarineMax	
McKee Court Reporting	
McManamy Jackson Hollis	
Mingledorff's	Membership Tab
OC Welch	Front Cover (Inside)
Peca Farms	Reef Info Tab
Premier Landscape Management	Rules Tab
Pro South Irrigation	
Release Marine	9
Richard Geriner Jr. (Northwestern Mutual)	
River Supply/River Services	
Sadowski & Company Sandfly Convenience	
Sandfly Convenience	Back Cover (Inside)
Savannah Candy Kitchen	Awards Tab
Savannah Lures	
Savannah Marine Towing & Recovery Savannah Pilot's Association	
Savannah Pilot's Association	
Scott's Auto Body	
SGA Dental Partners	Tide Info Tab
Supply Chain Management	Bylaws Tab
Supply Chain Management Terracon	
Inurston Group	Iide Info Iab
Truist	Bylaws Tab
Wammock Farm Service	
William McCuen, Jr. (Raymond James)	
ZirLifeUSA	7

#### Letter From The President

2023 is the Club's 56th year, and the Blue Water Tournament's 51st year. The Savannah Sport Fishing Club is one of the finest in the world, and it is a constant in some of the best fishing and fellowship stories ever told. Our collective experiences, history, and traditions are the club. We are blessed to be part of it!

We are indebted to all the leaders and members who worked hard to get us where we are today, and we are infinitely thankful for them. We miss those who are no longer with us, but we honor them by continuing to fish hard while having a great time!

Take every opportunity to thank past and present board members for their passion and tireless efforts. The high quality of our events is a result of their time and creativity. Everyone is a volunteer, and none of our events would be possible without their service.

Please continue to support our great sponsors and advertisers. These are the best businesses around, and it is an honor to have their support. They continue to allow us to have the highest quality events. If you enjoy an event, thank a sponsor, and patronize their business as much as possible!

I wish everyone a safe and successful year. I look forward to seeing you at the next weigh in!

Tight Lines,

Ryan S. Martin President

#### Chaplain's Corner

" blessed be the Lord, who daily loadeth us with benefits", Psalm 68:19, KJV

Often times upon returning from a days fishing, I have heard an angler describe his success as "loading the boat ".Certainly it is a good feeling to bring back a cooler loaded down with fish. It makes me think of all the many blessings with which the Lord has loaded all of us.

Tight lines,

Jack Eades



OFFICERS	
President:	Ryan Martin
Vice President:	Bruce Greene, Jr.
Treasurer:	Stephen Coomer
	•
Secretary:	RJ Schmelter
BOARD MEMBERS	
Zack Bentley	
Billy Groves	
John Beasley	
Jordan McCullough-Hecl	ht
Chris Lain	
Ben Liipfert	
Lynn Tootle	
David Holton	
Jackson Timmons	
Drew Zeigler	
Will Schubert	Past President
FORMER PRESIDENTS	
Arthur T Fleming	
WW Buckhaults MD	
William I Honkins Ir	
Dr S Llovd Newberry I	r
William P Friday	
Robert H Demere Ir	
Frwin "Woody" Woodwa	ard, III
Darvin S Nease	
Michael L Eleming	1992-93
William P McCuen Ir	
Patrick R Hahn	
Richard D Long	
Duane Furek	
	2020-21
CLUB HISTORIANS	0010 0000
Pat Hahn	

#### 2023 STANDING COMMITTEES AND CHAIRMEN

2023 STAINDING COMMITTEES AND CHAIRMEIN				
Awards:	Del Love (Chair), Ben Liipfert (Co-Chair), David Holton (Co-Chair)			
Communications:	RJ Schmelter (Chair), Chris Lain (Co-Chair)			
Cooking:	Del Love (Chair), Billy Groves, John Beasley, Christopher Lain (Co-Chair), Lynn Tootle (Co-Chair)			
Finance:	Stephen Coomer (Chair), Ryan S. Martin (Co-Chair), Bruce Greene Jr (Co-Chair)			
Handbook:	Christopher Lain(Chair), Lynn Tootle (Co- Chair)			
Game-fish Records:	Jordan McCullough-Hecht (Chair), Jackson Timmons (Co-Chair)			
General Tournaments:	Bruce Greene, Jr. (Chair), Del Love (Co- Chair), David Holton (Co-Chair)			
Weigh-In Team:	Del Love, Jordan McCullough-Hecht, John Beasley, Drew Zeigler, Lynn Tootle			
Programs:	Jason Johnson (Chair), Jackson Timmons (Co-Chair)			
Tournament Rules:	Ryan Martin (Chair), Bruce, Stephen, & RJ (Co- Chair)			
Long Range Planning:	Will Schubert (Chair)			
2023 TOURNAMENT STAFF				
Artificial:	Del Love (Chair), Jordan McCullough-Hecht (Co- Chair)			
Shakedown:	Ben Liipfert (Chair), Drew Zeigler (Co- Chair)			
Blue Water:	Zach Bentley (Chair), Ben Liipfert (Co-Chair), Christopher Lain, Jackson Timmons, Billy Groves			
Powder Puff:	Jordan McCullough-Hecht (Chair), Jackson Timmons, Drew Zeigler, Zack Bentley, RJ Schmelter			
Young Anglers:	John Beasley (Chair), Jordan McCullough-Hecht (Co- Chair), Del Love, Jackson Timmons, David Holton			
Green Water:	Christopher Lain (Chair), Ben Liipfert (Co-Chair), Jason Johnson (Co-Chair), Drew Zeigler (Co-Chair), Lynn Tootle (Co-Chair),			
Inshore:	Jason Johnson (Chair), Jordan McCullough-Hecht (Co-Chair), Lynn Tootle (Co-Chair), David Holton (Co-Chair)			



#### SAVANNAH SPORT FISHING CLUB 2023 SCHEDULE

#### Subject to Change

January	Saturday, January 28	Artificial Fishing Tournament
February	Saturday, February 4	Oyster Roast & General Tournament
March	Thursday, March 30	Shakedown Capt. Meeting
April	Saturday, April 1 Saturday, April 29	Gen. Tournament #1 Shakedown Tournament General Tournament #2
Мау	Saturday, May 13 May 15-20 Saturday, May 27	Bluewater Capt. Meeting Bluewater Tournament Fish Days General Tournament #3
June	Thursday, June 8 Saturday, June 10 Saturday, June 24	Powderpuff Capt. Meeting Powderpuff Fish Day Gen. Tournament #4 / Powderpuff Backup
July	Saturday, July 8 Saturday, July 15 Sunday, July 23	Young Angler Tournament Fish Day 1 Young Angler Tournament Fish Day 2 Young Angler Awards Party
August	Thursday, August 10 Saturday, August 12	Greenwater Capt. Meeting Greenwater
September	Saturday, September 9 Saturday, September 23	General Tournament #5 General Tournament #6
October	Saturday, October 7 Saturday, October 21	General Tournament #7 General Tournament #8
November	Thursday, November 2 Saturday, November 4 Sunday, November 5	Inshore Tournament Capt. Meeting Inshore Tournament Inshore Fish Fry & Awards
December	Saturday, December 9	Annual Banquet



#### HONORARY MEMBERS:

<u>Active Honorary Members:</u> Cindy Sanders, Bruce Greene, Pat Hahn, Michael Fleming, Barney Portman

Past Honorary Members: (Deceased) Neil Mingledorff, Arthur Fleming, Archie Morris, Bill Hopkins, Gene Tanner, W.W. "Buck" Buckhaults, Olin "T" Smith, Stan Strickland, Fred Buck



### ALWAYS LEAD NEVER FOLLOW

#### PROUDLY MADE IN SAVANNAH, GA 2100 Roger Lacey Avenue Savannah, GA 31404 www.releasemarine.com

#### HISTORY

The Savannah Sport Fishing Club is an organization whose principal objectives are founded on the beliefs that the sport of gamefish angling is an important recreational, economic, and social activity which its members should pursue in a manner consistent with sound sporting and conservation practices.

The objectives of the Club are many: To promote offshore gamefish angling by holding regularly scheduled tournaments and maintaining records to recognize anglers and skippers; To promote fair angling regulations and compile and maintain Club record data for fish caught according to these regulations; To keep its members informed through various activities such as educational programs, newsletter, annual handbook and subscriptions to sportfishing magazines; To support the gamefish tagging program to aid scientific and educational institutions; To promote safety among its members and to provide social activities for the sharing of ideas and experiences.

The Savannah Sport Fishing Club was begun in 1966 by an enthusiastic and ambitious group of sportfishermen whose main objectives were to have organized tournaments and promote safety among its members. Members of the newly formed Club had been fishing offshore for many years. However, organized tournaments were not seriously considered until a severe storm caught six boats fishing offshore in 1966. A disaster was averted, but the incident provided the stimulus for the foundation of organized activities. Neil Mingledorff was instrumental in organizing the Club, and served as its first president in 1967. The history of the Club is filled with events which are worthy of mention:

1968 - Tournament rules were written and a scoring system was devised to provide recognition to anglers and skippers. The Kerr-McGee Co. was denied a permit to mine phosphate in the Little Tybee Island area. The Club had a membership of 108, with over 90 owning boats.

1969 - Buoys were made for fishing drops to be designated by the Chart Committee. A subscription to "Salt Water Sportsman" was ordered for each member for the first time.

1970 - Buoys were placed on fifteen offshore fishing drops. A fishing chart was prepared and printed. Tommy "T" Smith caught the first blue marlin off the Georgia coast. The marlin weighed 280 pounds. Rules governing the Club, conduct of tournaments, and recognition of anglers and skippers were approved.

1971 - Buoys placed on the fifteen fishing drops a year earlier were missing, and were replaced. A Club handbook was compiled and given to all members. The Club was incorporated as of August 23, 1971.

1972 - Fishing drop buoys were again missing and had to be replaced. The first Club invitational billfish tournament was held, and two marlin and one sailfish were caught. The Club began participating in the Woods Hole Tagging Program.

1973 - A tire reef was built, 105° and five miles off R2W. The reef was officially named "Kitten's Corner" in recognition of W.W. Buckhaults' contribution to the establishment of the reef. Club member Dr. Frank Carlton, formed the National Coalition for Marine Conservation.

1974 - The State of Georgia, using the support of the Club, established state gamefish records. Plans were implemented to establish a joint VHF radio station with the Savannah Yacht Club.

1975 - A base station VHF radio and a 100' tower with a superstation master antenna were installed at the Savannah Yacht Club as a joint project of the two clubs. A trophy was given to the Club in remembrance of Ted Darvoe to be used to recognize the top angler of the year.

1976 - The first white marlin caught off Georgia was landed by Joe Frazier. The mount was donated to the Club. A Club burgee was adopted.

1977 - The Bobby Haynes Memorial Trophy, a perpetual trophy, was established to recognize the top skipper in the Billfish Tournament in remembrance of Captain Bobby Haynes. Bruce Ford caught the first swordfish in this area. The first annual Kingfish Tournament was held.

1978 - A letter-writing campaign appeared to have assured the relocation of Coast Guard Station Tybee to Cockspur Island. Because of a lack of participation in monthly tournaments, a special committee proposed rules to recognize boats and skippers fishing in three different offshore areas.

1979 - New fishing tournament rules were adopted by the general membership. The maximum membership was increased to 175.

1980 - A Club Handbook was published for each of the members. Social activities and improved weigh-in procedures were instituted to encourage increased tournament participation.

1981 - The By-Laws were revised and adopted by the membership. The Club reached the allowed 175 members.

1982 - An artificial reef program was begun. Reef material was donated, but a barge was unavailable for transporting the material to the site. A new club burgee was adopted.



1983 - The Club added 400 tons of concrete pipe to artificial reef "L." The first annual Young Peoples' Fishing Tournament was held.

1984 - The Reef Committee coordinated the sinking of an 80 x 35 foot barge at the "KC" reef.

1985 - Participation and record catches characterized the year. Members set new State records for Blue Marlin and Dolphin. Renewed interest in surf fishing and the use of live baits offshore resulted in new Club line class records for a number of species.

1986 - Continuing its support of sound conservation practices, the Club revised its tournament rules to accommodate the new Federal and State limitations placed on diminished fish stocks.

1987 - The Club takes a more active role in preserving coastal resources, particularly in the protection of "live bottom" habitats in the South Atlantic, including the Snapper Banks.

1988 - The continued participation and increasingly active role in conservation practices, as well as dedication to our young anglers, characterized the Club's interest in promoting a clean and wholesome future for the next generation, the environment, and sport fishing.

1989 - The Club Directors and membership created a new Honorary Member category to recognize the original charter members of the club who were continuously active members at the 1989 Annual Meeting. They are: Neil Mingledorff, Arthur Fleming, Archie Morris, Bill Hopkins, Gene Tanner and W.W. Buckhaults, M.D.

1990 - The Club reversed a sliding financial outlook and became more financially sound during 1990. Also, a significant increase in tournament participation was achieved.

1991 - The Club celebrated its 25th year. A separate category was established for competition for the Inshore fishermen. The Club purchased portable electronic scales for tournament weigh-ins.

1992 - The Club reached 200 members and the maximum membership level was raised to 225. The Annual Membership Meeting included a slide presentation covering the first 25 years of SSFC activities.

1993 - The Club membership reached 225. The Club's financial position was strong enough to structure a Long Range Planning Committee for implementation starting in 1994.

1994 - The Long Range Planning Committee was implemented and chaired by Past President Woody Woodward. The committee's efforts resulted in an expanded Powder Puff Tournament and several "no cost to members" events such as an oyster roast and a special meeting to honor retiring Weigh Master Cindy Sanders. These and other recommendations will result in greater member benefits in the future. 1995 - A new perpetual trophy was created to be presented annually to the top Young Angler of the Year. This trophy was given to the Club by several members in memory of Past President Woody Woodward, who passed away in 1995. A new tournament format was inaugurated in 1995 to combine the Kingfish and Billfish Tournaments into a new Shoot-Out Tournament. The first event was a great success.

1996 - Following a Club donation to build the nearshore reef "DUA," a permanent Fund Raising Committee was established, the purpose of which is to coordinate fund raising efforts throughout the year, to establish guidelines for sponsor recognition, and to provide a special projects fund which can then be applied to our marine environment. Such projects would include continuing support of Georgia's offshore artificial reef program, assistance for marker buoy lighting and maintenance, and other worthy projects which would promote the safe and enjoyable use of our coastal resources.

1997 - The first Annual Fund Raising Banquet and Auction was held at the Forest City Gun Club and was an unqualified success. Interest far outweighed tickets available for the event and funds generated for the Club's Special Projects Fund met and exceeded projected estimates.

1998 - The Club assisted the Georgia DNR in the placing of the first deep water reef in the history of the state. The Club's Special Projects Fund paid for a tug to tow a 200 foot barge fifty miles offshore to 150 feet of water, between the Deli and the South Ledge. The barge was then sunk to provide the first deep water reef off Georgia's coast.

1999 - Innovation was the byword for the year. Many new ideas were tried, including fewer tournaments, tournaments within tournaments, scoring changes, weigh-in time changes, and others. Some ideas were discarded, some kept into the new millennium. 1999 also marked the year the Club went on the World Wide Web, with the formation of its Internet Website at www.ssfc.org.

In recognition of the Club's origins and continued relationship with the Savannah Yacht Club, memorabilia from the past season, a copy of the 1999 Member Handbook and a copy of the Shoot-Out '99 program, is presented to the SYC for inclusion in their time capsule honoring the new millennium.

2000 - The Club participated in two high profile endeavors on the State level. First, the Club's annual Shoot-Out Tournament hosted a leg of the Georgia Governor's Cup Billfish Series. A total of 45 boats fished the tournament, 8 of the top 10 places in the 40 boat field were captured by Club members.

Second, with our largest donation to the DNR to date, the Club assisted in a very ambitious and significant project- the renourishment of four artificial reefs off the Georgia coast. Four tugboats were purchased and sunk, including two in our waters- an 88' tug at the "J" reef, and a 98' tug at the "W.W." (Woody Woodward) reef.

2001 - The Club's membership held firm at 225 with several on the waiting list. The Club's financial position was leaner than years past but all events were funded and the special projects fund received 100% of its annual allotment. Involvement in the Georgia Governor's Cup Billfish Series continued.

2002 - The Club continued its growth thanks to a very sound financial position. Emphasis was placed on increasing tournament participation and offering opportunities for all fisherman in every event. The Club continued its support of the Georgia Governors Cup Billfish Series and our special projects fund was fully funded.

2003 - During our annual Shakedown Tournament the Club held for the first time a "Sponsor Appreciation" night. Sponsors were invited for dinner, socializing, and were encouraged to showcase their products for members and guests. For the first time in recent memory a club member, Greg Cole, caught and released a Bluefin Tuna in our coastal waters. This new and exciting winter fishery was explored by many of our club members as the Bluefin Tuna were being caught 10 to 20 miles offshore.

2004 - The In-shore Tournament is always a favorite among club members. This year's tournament set a club record with eighty-two anglers participating. Through our Special Projects Fund, we are continuing to work with the Department of Natural Resources to obtain suitable vessels and locations with-in our waters to establish a new artificial reef. The National Weather Service has been in contact with our club to solicit opinions from our fishermen, whom frequently depend on the marine forecast. They are in the process of establishing new criteria that will be more helpful to boaters.

2005 - The In-Shore tournament broke last year's record setting participation of eighty two anglers by an amazing 20% pushing the number of anglers fished to 98, weighing in over 400 lbs of fish, almost every piece of which was consumed at the fish fry on Sunday following the event. This puts this event at the top of our tournament scheduled in terms of participation. The club returned to full capacity, 225 members, for the first time following our dues increase a few years back, and the membership ratified a board recommendation to establish a waiting list not to exceed 25 people. As of this writing, we have eight people on the waiting list, and this process will help us maintain the membership at our capacity.

The club has pledged \$10,000 of our special projects fund to support the Peach State Reds stocking program, which will take place in Wassaw Sound in 2006, assuming all goes well with the hatching project. It will be interesting to see what impact this has on the in-shore fishing over time. As a club, we need to encourage our members to retain a portion of the fins of cleaned fish to give to the DNR for DNA analysis. This is the primary manner by which the success of this program will be measured. We continue to pursue reef development with the DNR; however, their funding has been severely limited over the past few years due to State budget constraints. Perhaps 2006 will be the year for further development of our offshore reef system.

## **Pro South Irrigation**

### 912-398-3721

2006 - The In-Shore tournament broke last year's record setting participation. This puts this event at the top of our tournament schedule in terms of participation. The club maintained full capacity, 225 members, throughout the year with a few names on the waiting list at year-end. The DNR/CCA Peach State Reds first year stocking program released around 1,000,000 fish about 2 centimeters long at several release sites along the Wilmington River and in Wassaw Sound. Only time will tell us if the program achieves the anticipated results. It will be interesting to see what impact this has on the in-shore fishing over time. As a club, we need to encourage our members to retain a portion of the fins of cleaned fish to give to the DNR for DNA analysis. This is the primary manner by which the success of this program will be measured. We continue to pursue reef development with the DNR; however, their funding has been severely limited over the past few years due to State budget constraints. It remains to be seen if 2007 will offer us an opportunity to participate in new reef development.

2007- For the first time in club history a waiting list for membership was established. By year end, there were 22 prospective members on the list. Participation in the club tournaments was higher than in previous years and with the influx of new members over the last couple of years, participation should continue to increase in 2008. After a number of years the club was actually able to find a reef project to fund. The board voted at the last official meeting of the year to fund the Peach State Reds Initiative and the reef project with a combined \$36,000. The tournament committees still find it to be a challenge to establish tournament rules that enable as many boaters to fish the tournaments while still keeping the safety of the fisherman in mind. Again weather wreaked havoc on the Blue Water and the Powder Puff tournaments. 2008 will bring another year of change in the rules by which we fish due to the enforcement of the circle hook rule for tournaments that target billfish.

2008- The club ended the year with 9 people on the waiting list and the participation at tournaments was high. The members voted a dues increase at the August general meeting and also established a process to have smaller increment increase each year which should prevent any large dues increase in future years.

In April, Richard Coomer, Brent Bazemore and Lee Yates attended the Department of Natural Resources Board Meeting and accepted a Declaration thanking the club for contributions over the years building the offshore reefs.

The Bluewater and inshore tournaments were once again well attended, and with a lot of planning, the participants actually got to fish the Bluewater tournament. Thanks to the number of volunteers the club's events went well, and the cooking and cleaning committee did a stellar job with the food.

2009- Our cooking crew has surpassed itself, if that was possible, by continuing to upgrade the food quality and selections, while using creative funding to allow them to maintain budgets and increase their cooking equipment. Even during tough economic times our sponsors have stepped up and continued to support the club.

2010- Board meetings were exciting due to changes made in the tournament fish day for areas A, B, and C. In an effort to increase participation and safety offshore anglers now are permitted to fish any day they choose starting Saturday before a general tournament through the Saturday scheduled for the tournament.

The 2010 cooking crew ROCKS! Our guys and their wives are the best. They continually offer the membership a tremendous variety on each occasion. Our guests cannot believe our buffets are provided by club members and not catered.

2011- The year started with a bang, or rather a hail storm during the shakedown meeting that had everyone looking for cover. The Young Angler's Tournament was once again extremely well attended. The club saw multiple Billfish and Tarpon releases thru the season. Even thru a slumping economy, the fund raising committee did a great job allowing the club to enter 2012 in a sound fiscal position. It's getting to be old hat, but once again the cooking committee blew everyone away with the diversity and quality of food at our events.

2012 - The year started off with another great major fund-raising event. Despite a continued stagnant economy, our members really stepped up and contributed over 30K to the Club. Our major tournaments were blessed with good weather this year were all well attended and the Club's Annual Bluewater Invitational Tournament celebrated it's 40th Anniversary. General tournament participants also continued to enjoy expanded fishing days, in order to accommodate as many anglers as possible. Of course, the Cooking Crew surpassed all expectations yet again, with an ever increasing menu variety and wonderful food. As the year came to an end, the Board looked forward to implementing an online member's forum and considering other exciting sites to host special tournaments.

2013 - The Annual Angler Championship Awards resulted in ties for both Inshore and Offshore divisions. It was definitely a competitive year. Although the Powder Puff offshore was blown out, all the other specialty tournaments went off well. In fact, Bojangle's Famous Chicken 'n Biscuits donated \$10,000 towards the Blue Water top award to spice things up! The Club also held its May 4th General Tournament at River Street thanks to sponsorship by Savannah Candy Kitchen.

2014 - After stabilizing over the past few years, the SSFC club membership ranks began to grow again. Tournament participation was outstanding with many new members taking part. In fact, there were a number of tournaments where we completely filled up the leaderboard! The Georgia DNR approached the SSFC about funding for the Joe's Cut Artificial Reef Restoration. The club agreed to fund \$12,000 once the DNR demonstrates that it can build a sustainable reef structure there.

2015 – The Club continued its work with Georgia DNR on two projects, Joe's Cut Inshore Reef and a new nearshore reef called BSF. The DNR will finish up their test deployment assessments at Joe's Cut early next year and will finally determine if it is a sustainable site. If so, the Club will fund the initial Joe's Cut reef development in 2016 (\$12,000). With the Club's help, the DNR determined a suitable site for the BSF reef and has moved into the permitting phase for this project. At the October 2015 Board Meeting, Olin "T" Smith was designated as a Honorary Member and he was officially honored during the Inshore Awards Banquet. To improve member knowledge in inshore artificial lure fishing, the Club held an artificial lure only inshore tournament that included seminars by our more accomplished lure fisherman. The Club continued to have excellent Board activity and member participation while remaining fiscally stable.

2016 – The club turned 50 years old this year and we did so in grand fashion with food at every weigh-in, a 50th year logo for all shirts and merchandise and an anniversary party at the Savannah Yacht Club. The entire year was a great success and everyone that contributed deserves a huge thank you. The membership was capped at 165 this year. It was a tough year for offshore fishing with numerous tournament days cancelled. Our inshore angler competition continues to be strong with increased participation. Sponsorship was again very generous and allowed us to have high quality events and tournaments.

2017 - It was another difficult year for the offshore fishing teams, especially the Bluewater Division, only two boats were able to fish Area C. We did have a number of boats fish Areas A and B, but they were limited to only 4 fishable tournaments, the rest of the tournaments were cancelled due to weather. The inshore division continues to be strong with 33 boats fishing and 56 anglers. The Lady's Powderpuff and Kid's Young Angler Tournaments continued to be very successful with a large amount of participation. The Annual Bluewater Tournament was also a success with a few more boats participating than the previous year. The Greenwater Tournament had a very large turnout this year. It was the largest number of boats and anglers participating for this tournament in many years. The inshore tournament was dedicated to current and past veterans and was a huge success. The club reached its membership cap of 165 with a waiting list. The club sponsored the Georgia Department of Natural Resources near shore reef project called BSF50 (Beach Sport Fishing 50 Years). Club Sponsorship was again very generous and allowed us to have high quality events and tournaments.

2018 – It was another great year for the club. Participation was up in both general and major tournaments. The club membership cap was increased to 175 members. At our annual meeting the board of directors introduced Bruce Greene as our newest "Honorary Member." Older Than Dirt - really isn't true but he has been an active member of the club since 1974. He was very instrumental in advancing fishing techniques and practices, as well as being a very dedicated board member. The club continued its conservation practice by supporting the Georgia DNR's enhancement of the BSF Reef with funds from our Special Projects account.

2020 – The year started with much optimism and a hugely successful Oyster Roast that fortunately fell before the beginning of the COVID-19 pandemic and Shelter in Place orders began. The Board resolved to provide a great member experience while remaining committed to not jeopardizing health and safety of its members and guests. Despite being in "Uncharted Waters" all year, the Club successfully modified weigh in locations (Savannah Bend Marina) and implemented safety protocols to facilitate some great competitive fishing tournaments. Although the Powderpuff Tournament was cancelled, the Club did hold 5 General Tournaments as well as the Bluewater, Young Angler, Greenwater, and Inshore Tournaments. The Bluewater Tournament was marked by the first Mary Buck Trophy, which is awarded to the top Lady Angler in the Bluewater Tournament. Due to limited social activities relating to the COVID 19 Pandemic, there were no winners of the Rosalind Demere Memorial Trophy or the James Lynah Perpetual Trophy. We wrapped up the year up by honoring Fred Buck, Michael Fleming, Pat Hahn and Barnie Portman with honorary memberships. 2021 – The year got off to a somewhat slow start as the Oyster Roast had to be postponed due to continued COVID-19 concerns. Fortunately, the club was able to successfully combine the Oyster Roast with the Shakedown captain's meeting for a great event to kick off the year. The club was able to return its tournament weigh ins to the Savannah Yacht Club with great success. The tournaments had some of the highest levels of participation and competition on record. The year was capped off by honoring Stan Strickland, a great long time member and advocate of Sport Fishing, with honorary membership.

2022 – This was the first year we could truely get back to normal. No more pandemic, no more shutdowns, and a club full of members ready to get back to doing what we love. Starting with the Oyster Roast, and into the Shakedown; every event was attended with great numbers showing the healthy state of the club. Speaking of the health of the club, by mid year the membership as well as waiting list was fully capped. Tournament wise, area I was very highly competitive, with the club seeing increased participation in both numbers of boats and individuals weighing in. The offshore areas had a tougher year just trying to find good weather windows, but when we got them they brought fish to the scales. The Bluewater was the standout event of the year. More boats fishing and more billfish being caught than ever and setting the foundation for the future. The club's recommendation was instrumental in the USCG's decision to permanently convert DBN 38 to LT 38 and improve safe navigation.

#### CLUB HISTORIAN(S)

Duties and responsibilities: The Club historian(s) are to document and archive all significant events and milestones pertaining to the Club. Through interviews with charter members, others, and records research, they shall reconstruct and maintain the historical records of the Club. They may utilize a variety of media in preserving the Club's history, including but not limited to paper documents, photographs, videos, newspaper articles and electronic files. They should coordinate with the Secretary to publish, as needed, specific historical information on the web site.

Reports to: The historian reports to the current President and receives guidance from the executive board.

Appointment: The historian(s) are a non-board, ongoing position appointed as needed by the current past president.

SSFC SPECIAL PROJECT FUNDS AT WORK

1996 The Board votes to create and implement a Special Project Fund which will enable the Club to participate financially when the DNR approaches us with a project.

1996 DUA Reef — \$10,000.00 (sunk barge and high relief materials)

1997 Dues increase from \$100.00/year to \$130.00/year for the specific purpose of allowing the Club to fund the Special Projects account with \$6,000.00/year.

1998 Deep Water "DW" Reef — \$3,000.00 (sunk 200' barge)

2000 Woody Woodward "WW" Reef — \$10,000.00 (sunk 98' foot tug boat Semarca 40)

2000 J Reef — \$10,000.00 (sunk 88' tug boat Rio Apon)

2005 Peach State Reds Initiative — \$10,000.00 (Redfish stocking program in Wassaw Sound)

2007 Peach State Reds Initiative — \$10,000.00; NYC subway cars deployed at "L" reef in recognition of conservation efforts of Jim Lynah — \$26,000.00

2009 Special Project Funds were funded at the normal annual rate of \$6,000. On January 6, 2010 forty-four New York Transit Authority Subway Cars that the SSFC help fund were sunk at Reef JY. The rendezvous site was 31 35.535N 80 49.276W. The actual coordinates are to be released by the DNR before June 1, 2010.

2016 The club elected to use funds from our Special Projects Account to assist the Georgia Department of Natural Resources with reef enhancements for the inshore reed project at Joe's Cut. The club allocated \$12,000.00.

2017 This year we were able to continue our involvement with the Georgia Department of Natural Recourses on a near shore reef project called BSF50 (Beach Sport Fishing 50 Years). BSF50 is located four nautical miles southeast of Little Tybee Island in an area 30 feet deep at high tide. Seventy-two pallet balls, 5ft in diameter, 3ft tall and weighing approximately 1,300 tons and 24 concrete sinkers, 5ft wide, 2ft tall and weighing between 2 and 3 tons were deployed outward from the reef center point (31°54.089'N / 80°50.073'W) along a north - south path over the reef site in order to create a trolling alley for those targeting king and Spanish mackerel. The concrete materials will soon be colonized by barnacles, soft corals and sponges providing the basis of a food web that will attract saltwater gamefish such as grouper, sheepshead, black sea bass and king mackerel, as well as numerous other species that use the reef as foraging and refuge habitat. The members of the SSFC have always been very generous in support of projects that enhance fishing in and around Savannah. We hope to continue to provide funding to enhance this reef project as well as others in order to provide years of enjoyment for anglers of all ages.

2018 \$5000.00 was funded from our Special Projects Account for further enhancements to the BSF Reef.





# Bruce Greene Construction

General Contractor since 1970

# Building Relationships for 53 years

## 912-210-2188

# TRUIST HH

# When you start with care, you get a different kind of bank.

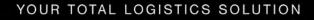
Care isn't just what we do at Truist—it's who we are. We make sure people around us feel supported and more in control. We find out what's important to our clients, and make it important to us. We get involved in meaningful ways with our communities. Why? Because real connections and real care create better outcomes. Now that's powerful.

#### To learn more, contact:

**Ryan S. Martin** Senior Vice President Market President, Commercial Banking 912-944-1243 ryan.martin@truist.com

#### Truist.com

Truist Bank, Member FDIC. © 2023 Truist Financial Corporation. Truist, the Truist logo and Truist Purple are service marks of Truist Financial Corporation.



# SUPPLY CHAIN MANAGEMENT LLC (800)433-0588

SAVANNAH - KNOXVILLE - HOUSTON AUSTIN - DALLAS



AMENDED BYLAWS OF THE SAVANNAH SPORT FISHING CLUB, INC.

#### ARTICLE I

This club shall be known as the Savannah Sport Fishing Club, Inc. The membership of the club shall be limited to a number as fixed from time to time by the Board of Directors.

#### ARTICLE II

Board of Directors

- 1. The Board of Directors shall be composed of twelve (12) members, with the President, Vice-President, Secretary, Treasurer and the Immediate Past President as ex-officio members. Four of the twelve Directors shall be elected at the annual meeting to serve for a period of three years. Immediately following the annual meeting of the Club, the new Board of Directors shall elect a president, vice-president, secretary and treasurer who shall hold office for one year, from the time of the election or until their successors are elected. No director can succeed himself without a lapse of one year, except that any director who has not served a full term may be re-elected.
- 2. The Board shall have general charge of the affairs, funds and property of the Club, shall have the power to prescribe rules and regulations for the proper government of the Club's affairs, and is vested with the full power to carry out the purposes of the Club according to its Charters and Bylaws.
- 3. The Board shall have full power to fill vacancies that may occur among the members of the board.
- 4. A Nominating Committee, appointed by the President, consisting of not less than five members, and including at least one board member and the Immediate Past President, shall make the selection of nominees for directors. A meeting of the Nominating Committee shall be held at least two weeks prior to the election.
- 5. Any board member who misses three board meetings during the year shall be replaced unless such absences have been excused by the Board.

#### ARTICLE III

#### Meetings

- 1. The Annual Banquet and Awards meeting of the Club shall be held during December at a time and place designated by the President, and a notice of this meeting shall be sent to each member at least twenty (20) days in advance of the meeting. Ten per cent of the membership shall constitute a quorum.
- 2. Special meetings shall be called by the Board of Directors at a written request of ten per cent of the membership, and notice of such a meeting setting forth the purpose of the call shall be sent to each member at least

five (5) days before the day appointed for said meeting.

- 3. The Board of Directors shall meet monthly, except that any monthly meeting may be omitted by a majority vote of the Directors present at the preceding meeting.
- 4. Nine members and/or ex-officio members shall constitute a quorum of the Board of Directors.
- 5. General membership meetings will be held each year as scheduled by the Board of Directors. The membership must be notified of the meeting schedule prior to the first Club tournament.

#### ARTICLE IV

Duties of the Officers

- 1. It shall be the duty of the President to preside at all meetings of the Club and the Board of Directors. He shall sign all written contracts and obligations of the Club and shall perform such other duties as the Board of Directors may assign, or are usually incumbent upon, a presiding officer.
- 2. It shall be the duty of the Vice-President to assist the President in the discharge of his duties and, in his absence, to officiate in his stead. He shall also serve as General Chairman of Tournament Committees.
- 3. It shall be the duty of the Secretary to assist the President and Vice-President in the discharge of their duties and, in their absence, to officiate in their stead. It shall also be the duty of the Secretary to attend all meetings of the Club and the Board of Directors; to record the minutes of all such meetings and furnish a copy of such minutes to the board members within ten (10) days after each meeting; and to notify, in writing, new members of their election within five (5) days of their approval by the Board. A copy of this notification will be sent to the Treasurer. He shall also notify board members of the time and place of the next Board meeting.
- 4. It shall be the duty of the Treasurer to bill and collect all monies due to the Club, pay all bills approved by the Board of Directors or certified by the duly authorized representatives of the Club. He shall render monthly financial reports to the Board of Directors and also a financial report to the annual meeting. He shall keep appropriate books of account, and such accounts shall be subject to annual audits. He shall discharge such other duties as may be prescribed by the Board of Directors.
- 5. The Assistant Secretary shall assist the Secretary in his duties, and shall, in the absence of the Secretary, act in his stead.

#### ARTICLE V

Membership

- 1. No person under 21 years of age can be a member of the Club.
- 2. Every member of the club shall be elected by the Board of Directors. The application forms of persons proposed for membership and the

members proposing them shall be kept by the Secretary. The name must be vouched for by at least two members of the Club. To be eligible for resident membership a person shall have resided in Savannah, or within 50 miles thereof, for at least six months immediately prior to his election. There shall be no period of residence required for a former member of the Club who resigned while in good standing.

- 3. If a person proposed for membership is known by three (3) or more Board Members present at the Board meeting where the person is considered, the Board may vote whether to post the person's name in the monthly bulletin.
- 4. The name of each candidate posted in the monthly bulletin may be voted on for membership at the next Board meeting. Each name will be voted on in order of the receipt of the complete nomination.
- 5. The vote on the election of members by the Board of Directors shall be by ballot, and two negative votes shall exclude the person proposed for membership. The name of any person rejected shall not be proposed again within six (6) months from the date of his rejection.
- 6. When the club has reached maximum membership, applications will be processed by the board according to established procedures. A waiting



list of approved applicants, not more than 10% of the membership, will be maintained by the secretary. As openings become available, invitations to join the club will be mailed.

- 7. Non-resident: Persons residing fifty (50) miles from the corporate limits of the City of Savannah and spending less than two months of any one year in the area may be non-resident members.
- 8. Honorary: Members of the Club who have served the Club with distinction and whom the Club may wish to honor may be designated as Honorary Members by the Board of Directors. Such members shall not be required to pay dues.
- 9. Military: Officers of the United States Armed Services stationed in Savannah or its vicinity may be admitted to the privileges of the Club during the period of their stay. They will be exempt from initiation fee, but shall pay dues. They shall be proposed and balloted as for any member.
- 10. Any member who is called to active service in the Armed Forces of the United States and moves more than fifty (50) miles from the corporate limits of the City of Savannah shall, during such service, remain on the active roll of the Club and during such service have his dues waived for a period not to exceed five (5) years.
- 11. The initiation fee for resident and non-resident members shall be \$300. There will be a reduced initiation fee of \$150 for members who resign in good standing.

#### ARTICLE VI

Dues

- 1. The treasurer will send all members a bill for annual dues by December 10th to be payable by January 10th. A second notice will be electronically delivered to all delinquent members by January 15th to be payable by February 1st. All unpaid members as of February 2nd will be dropped from the membership.
- 2. The annual dues for the Club shall be \$400 for resident members and \$300 for non-resident members effective Jan. 1, 2023. Thereafter, the Board, at its discretion, shall assess an annual cost of living adjustment to become effective January 1st of each fiscal year.
- 3. Any tax on dues, initiation fees or assessments shall be paid by the members.
- 4. Only members in good standing after February 10th will receive a fishing magazine.
- 5. New members' dues paid after September 1st will be applied to the following year.
- 6. The Secretary and Treasurer shall be exempt from annual dues. An Assistant Secretary shall not be exempt from dues.

#### ARTICLE VII

Resignations

All resignations shall be in writing, addressed to the Secretary of the Club, and the Board of Directors is authorized to accept such resignations provided the member has discharged all of his indebtedness to the Club.

#### ARTICLE VIII

Alterations of Bylaws

The Bylaws may be altered at any general meeting by 2/3 affirmative vote of the members present at such meetings.

#### ARTICLE IX

Rules

- 1. Members shall be responsible to the Club for any debt, damage or breakage caused by them or their visitors.
- 2. The Club will exercise normal precautions to safeguard personal property but assumes no responsibility.
- 3. Members are requested to bring infractions of the laws and rules of the Club to the attention of the Board of Directors.
- 4. Guests: Any member, or wife of a member, may invite to the Club at any time during Club functions, non-residents or non-member residents of Chatham County, provided they are accompanied by the member.
- 5. Trophies: All perpetual trophies shall remain in the custody of the Club.

#### ARTICLE X

Committees

- 1. There shall be the following Standing Committees: Tournament Committee; Trophy Committee; Program Committee; Tournament Rules Committee; "What's Biting" Committee: Editor to serve as Assistant Secretary.
- 2. Chairmen of these committees are appointed by the President with the approval of the Board of Directors. These chairmen may or may not be members of the Board.

### **Steve Scott**

2304 Rowland Avenue Savannah, Ga 31404

Phone 912-356-5880 Fax 912-356-5597 scottsautobody11@yahoo.com



scottsautobody.biz

#### SAVANNAH SPORT FISHING CLUB COMMITTEE RESPONSIBILITIES

#### AWARDS

- Procure awards for timely presentation at general membership meetings in accordance with "Tournament Procedures and Rules," Section I Awards.
- Work jointly with the various tournament committee chairmen in obtaining information necessary for supplying awards.
- Arrange for the proper care of trophies displayed in the trophy case.

#### COMMUNICATIONS

Design, produce and coordinate the distribution or presentation of the following materials on a timely basis and in accordance with Board policy:

1. "What's Biting" Newsletter

To be distributed within ten (10) days following each monthly Board meeting. To contain membership proposals, new record fish awards, notice of general membership meetings and programs, tournament notices, promotion and other items of interest.

- 2. Minutes of Board and General Membership Meetings To be distributed to the Board within ten (10) days after meeting.
- 3. Board Meeting Notification Board members are to be notified of date and location of Board meetings ten (10) days prior to meeting.
- 4. Printed Materials

Maintain letterhead and envelopes, and coordinate production of other necessary supplies and forms.

 Mailings/Printing Supply updated mailing list and coordinate mailings with printer.

#### COOKING CREW

Coordinate with members of the Board on events requiring cooking which typically include the Oyster Roast, Shakedown, Blue Water, Young Anglers and Inshore. Duties include organizing a committee to plan and cook meals, oversee the stocking and maintenance of the Club Cooking Trailer, ensuring equipment is cleaned and stored after use.

#### FINANCE

- · Plan, budget, review and manage the financial operations of the Club.
- Insure that financial documentation is kept in accordance with generally accepted accounting principles.
- Keep the Board and general membership abreast of the Club's financial condition.

#### FUND RAISING

Coordinate committee to solicit, invoice and collect contributions from sponsors for advertising in the Club Handbook, Bluewater Tournament Program and specific tournament events.

#### GAMEFISH RECORDS

- Maintain a supply of record fish and billfish registry application forms and provide appropriate methods of member access to them.
- · Evaluate record fish applications.
- · Maintain the Club's record fish and billfish statistics.
- Provide new record fish data to the General Tournament Committee Chairman for credit toward annual awards and to the Communications Committee Chairman for recognition in the "What's Biting" newsletter and the Club handbook.
- Provide certificates for new records and new billfish registry and forward to the President for presentation to the recipients.
- Provide new record fish and billfish registry data to the Chairman of the Awards Committee by November 1 of each year so that appropriate awards may be given at the annual meeting.

#### GENERAL TOURNAMENTS

Organize tournaments within Tournaments, including: communication via Secretary, gather General Tournament Score Sheets from Weigh-In Chairman, calculate General Tournament and Annual Award winners, provide information to Secretary for communication and to Awards Chairman for trophy order and organize and present trophies at various meetings.

#### HANDBOOK

Design, produce and distribute the handbook annually prior to the first Club tournament.

#### LONG RANGE PLANNING

Coordinate a committee to provide the Board with a list of long range objectives.

#### NOMINATING

- Select and propose to the membership candidates to fill four expiring directorships annually (Bylaws Article II (4)).
- $\cdot$  Select and propose to the newly elected Board, candidates for Officers for the new year.

#### PROGRAMS/EDUCATION

- Arrange for programs, presentations and activities at general membership meetings that promote angling participation and education.
- · Provide for a sharing of ideas and experiences among members.
- · Arrange for audio-visual equipment or other necessary accommodations as needed.

#### WEIGH-IN

Coordinate network of volunteers who handle, weigh and score all of the fish caught during the Club's General and Special Tournaments. Score sheets are then forwarded to the General Tournaments Chairman.

#### TOURNAMENT COMMITTEES


(The Club Vice-President shall be the General Chairman.)

- Oversee and coordinate the activities of all Tournament Committees. The Vice-President shall be ex-officio member of each Tournament Committee.
- Recommend, for Board consideration at the first scheduled Board meeting of the year, dates for all tournaments during the season.
- Provide finalized schedule and other tournament information to the Communications Committee Chairman for publication.
- Maintain "general" tournament procedures and rules that encourage member participation, sportsmanship, and safety.
- Advise the Board on emerging issues or problems that may warrant rules changes; propose solutions to these problems.
- Insure that all tournaments classified as "General Tournaments" are served by these rules.
- The Tournament Committee Chairman will prepare and present for approval by the Board of Directors a budget outlining all projected income and expenses for a particular tournament. The budget must be presented to the Board for approval a minimum of two Board meetings prior to the tournament date.



## K. Lynn Tootle, Jr.

## (912) 210-1703 LynnTootle@Gro-Masters.com





Get out on the water with one of our Mercury Re-powers



2604 Causton Bluff Road • Savannah, GA (912) 376-8776 • HaleMarineInc@gmail.com





# William Schubert

## Savannah (912) 213-2318

Email: wpschubert@hotmail.com

PO Box 14187 • Savannah, GA 31416

#### TOURNAMENT RULES AND PROCEDURES

- The Tournament Committee Chairman will prepare and present for approval by the Board of Directors an outline of all tournament rules and procedures to be used in a tournament. They shall be modeled after the "GENERAL TOURNAMENT RULES AND PROCEDURES" and modified as necessary to coincide with the particular tournament.
- All tournament rules and procedures must include the following provisions:
- 1. A General Tournament will be automatically cancelled for Areas A, B & C if at **1800 (6PM)** the evening before the fish day there is a "small craft advisory" forecast for "any time" the following tournament day out to 60 nautical miles from the Savannah River, GA to Altamaha Sound, GA. Area I will still fish.

"Tournament Day" is not the same as "Tournament Date." "Tournament Day" does not include the "PM night" of the Tournament Date but does include "AM Night/Morning" of the tournament date. Offshore divisions will not be canceled if a small craft advisory is only included in the forecast for "Saturday Night" but is not included in any of the weather forecasts of any earlier segments of the tournament date.

- 2. Any protests initiated by tournament participants against the Tournament Committee will be referred to, and resolved by, the Executive Committee of the Savannah Sport Fishing Club.
- 3. Submission of an illegal fish will disqualify the boat and all anglers on that boat for that tournament.
- 4. Tournament rules and procedures must be presented to the Board for approval a minimum of two Board meetings prior to the tournament date.
- 5. It is the responsibility of the Captain and each angler to comply with all State and Federal (NOAA) regulations applicable on the fish date of any fishing tournament sponsored by the Savannah Sport Fishing Club.

#### AUTHORITY OF THE TOURNAMENT COMMITTEES

Upon approval by the Board of Directors, any subsequent changes or variations to the tournament rules and procedures referenced above will not be allowed without prior approval by the Board.

#### INDIVIDUAL TOURNAMENT COMMITTEE RESPONSIBILITIES

- $\cdot$  General, Shakedown, Blue Water, Inshore, Powder Puff and Young Anglers Tournaments
- Organize and manage tournaments in accordance with "Tournament Procedures and Rules" and with Board policy.
- Recommend, at the first Board meeting of the year, a date for the tournament that best serves the Club's interests.

- Recommend, for Board consideration, tournament rules including weighin arrangements and awards to be presented.
- Maintain itemized records of income and expenses for the Finance Committee review and records.
- $\cdot$  Supply tournament promotion and results information to the Communications Committee and the Awards Committee Chairmen.

#### PROCEDURES AND RULES FOR GENERAL TOURNAMENTS

#### A. COMMITTEE FUNCTIONS

- 1. Promotion The Committee will promote each tournament. Notification will be sent to the membership which shall contain necessary information on the tournament.
- 2. Exceptions Items not specifically provided for in these rules will be subject to the jurisdiction of the Committee and all Committee decisions will be final.

#### **B. TOURNAMENT PARTICIPANTS**

- 1. Persons Eligible Club members, their spouses, dependent children, and guests.
- 2. Vessels Eligible Any vessel. A vessel must have a SSFC member on board. A vessel is the same as a boat.
- 3. Club Member Spouses and Dependent Children may fish as Club Members

#### C. TOURNAMENT DURATION

Fishing Hours - Fishing hours start 30 minutes before sunrise, stop as necessary to be at the Savannah Yacht Club weigh-in dock to comply with weigh-in hours.

D. TOURNAMENT CATEGORIES

Areas - Four distinct areas of competition shall be available during each tournament. Any body of water that is posted as closed and/or is closed to public fishing is excluded from all areas.



Scott Buck

3111 River Drive Savannah, GA 31404 (912) 313-8567 www.intracoastalconcrete.com

- Area I Inshore waters out to the US COLREGS Demarcation Lines. Also included in Area I are areas such as the front of Cabbage Island, Little and Big Slough in Ossabaw, Williamson Slough, Tybee Slough and any other inshore location which does not front the ocean.
- Area A 70 feet of water or less. Area A is defined as fishing on any land mass which fronts the ocean, or in the ocean in a boat in up to 70 feet of water.
- · Area B 71-160 feet of water.
- $\cdot$  Area C 161 feet of water or greater.

# E. TOURNAMENT ANGLING PROCEDURES

- 1. Standard International Angling Rules will govern.
- 2. Exception Metal lines and treble hooks may be used.
- 3. Release A release is considered valid if a crew member or angler touches the leader with their hand. The intention of releasing the fish must be made by the angler before the actual release.

# F. TOURNAMENT COCKPIT PROCEDURES

- 1. Rods No limit on rods fished.
- 2. Rod Assignments Rods must be fished equitably by all anglers as determined by skipper.
- 3. Interference Boat may display a square red flag when fighting a fish. Other boats must then stay clear. Offending vessels, if causing a cut-off, will be disqualified from the tournament.

# G. TOURNAMENT WEIGH-IN PROCEDURES

- 1. Weigh Station Savannah Yacht Club.
- 2. Hours 1730-1900.
- 3. Exception Vessels who are aiding a vessel in distress may petition the Committee Boat for a delayed weigh-in.
- 4. Skipper The skipper is responsible for his anglers.
- 5. Anglers-The angler must provide an effective method of identifying his catch and verify its accurate recording.
- 6. Areas The weighmaster must be informed of the area fished. This is determined by the deepest depth fished, and not by where the fish was/were caught.
- 7. Official Scoring can be found on page number 147. Weigh-in by car is permitted.

# H. TOURNAMENT SCORING

(Two separate point systems shall be maintained. One, by area, for tournament competition, and another for Annual "Championship" competition).

- 1. Tournament Competition Scoring
  - a. Anglers Points shall be awarded, as indicated on the official sheet, for various species of fish weighed-in, tagged or released. A maximum of ten (10) fish may be weighed in by each angler. However, only five fish comprised of trout, bass and flounder may be weighed in for the Inshore category (2 of which may be bass).
  - b. Young Anglers The entire scoresheet is open to Young Anglers. There is no limitation to the number of species weighed in for the Inshore Category. A maximum of (10) fish may be weighed in by each Young Angler for all areas. Young Anglers compete against other Young Anglers for Tournament and Championship Scoring Points. The Young Angler accruing the most Championship Points will be eligible for the Woody Woodward Young Angler of the Year award. Young Anglers may compete in the Adult Division and their fish included in the boat weight, but all Angler Tournament ScoringRules (Section H.1.a) above will apply.
  - c. Boats Same as (a), maximum of five (5) may be weighed in for the boat for Inshore category and ten (10) fish may be weighed in for other categories

d. Winners – Winning anglers and boats will be determined by their total points in the tournament.

- e. Ties In the event of a total weight tie; earliest weigh in time will be employed to break the tie.
- 2. Annual "Championship" Competition Scoring
  - a. Anglers and Boats Points shall be accrued based on records from each tournament as follows:

Each tournament first place - 10 points. Each tournament second place - 8 points. Each tournament third place - 6 points. Each tournament fourth place - 4 points. Each check-in at weigh station - 3 points.

- b. Winners Winning anglers and boats will be determined by the total number of points accrued in their best four (4) tournament finishes of the scheduled general tournaments. The club will recognize 1st, 2nd & 3rd place anglers and boats for each area.
- c. In the event of an Annual Championship Tie, the "Cumulative Total Points of the best four (4) general tournament finishes will be employed to break the tie. "Cumulative Total Points" is defined as total weight and/or release points for the top four tournaments, added together. In the event that this is also a tie, the winner will then be determined by boat or angler having the earliest first place finish in a general tournament.

- d. Exceptions Only members, their spouses, dependent children, and member vessels may accrue "Championship" points.
- e. If a member owns multiple vessels, each vessel shall weigh in under a unique name and accrue Championship Points individually.
- f. Fish not caught from the vessel shall be eligible for angler points only.
- g. If a member purchases a replacement vessel during the season, any Championship Points earned by the replacement vessel will be added to the points already earned by the member's original vessel.
- h. "Substitution" vessels may not accrue Championship Points for a member's vessel unless a member petitions for and receives approval from the Vice President or Board designee prior the tournament only in the event of a mechanical breakdown.

# I. AWARDS

- 1. Official Tournaments Each of the four fishing areas (I, A, B, C) may have first, second and third place boat and first, second and third place angler awards providing an eligible fish is weighed-in by each respective boat and angler.
- 2. Annual "Championship" Awards There will be first through third place angler awards, and first through third place boat awards. The Club perpetual trophies will be awarded for the first angler and first boat, regardless of areas fished during the season. There will be separate angler and boat awards for the Inshore (Areas I, A, B, & C will each be a separate area of competition for both individual General Tournaments & Year End Standings)

Special Awards - In the opinion of the Committee, should there be an outstanding catch, a special award will be presented.

# J. SPECIAL RULES FOR POWDER PUFF TOURNAMENT


The Powder Puff Tournament follows the format of the General Tournament procedures and rules with these exceptions:

- 1. When a fish strikes the rod may be removed from the rod holder and handed to the lady angler.
- 2. The overall winners of the Powder Puff Tournament (winners of the Rosalind Demere Trophy) are determined by the highest individual lady angler score in each area.
- 3. Final decision of these rules and any others in the Powder Puff Tournament is up to the Powder Puff Tournament Committee.

K. SPECIAL RULES FOR AREA C Billfish will be scored as follows:

> Blue Marlin – 300 Points White Marlin - 200 Points Sailfish - 100 Points Unidentifiable Billfish will be scored as Sailfish Mandatory Hook requirements: Non-offset Circle Hooks are mandatory when deploying any dead or live natural baits. "J" hooks are allowed on artificial lures only. Any Boat that fishes Area C shall use Circle Hooks when deploying any dead or live natural baits for its entire fish day, including if the boat moves to or from shallower water areas such as A and /or B.

> > Anglers & Captains are STRONGLY encouraged to produce photographic evidence of all released fish.



# INTERNATIONAL ANGLING RULES

The following angling rules have been formulated by the International Game Fish Association to promote ethical and sporting angling practices, to establish uniform regulations for the compilation of world game fish records, and to provide basic angling guidelines for use in fishing tournaments and any other group angling activities.

The word "angling" is defined as catching or attempting to catch fish with a rod, reel, line, and hook as outlined in the international angling rules. There are some aspects of angling that cannot be controlled through rule making, however. Angling regulations cannot insure an outstanding performance from each fish, and world records cannot indicate the amount of difficulty in catching the fish. Captures in which the fish has not fought or has not had a chance to fight do not reflect credit on the fisherman, and only the angler can properly evaluate the degree of achievement in establishing the record. Only fish caught in accordance with IGFA international angling rules, and within the intent of these rules, will be considered for world records. Following are the rules for freshwater and saltwater fishing and a separate set of rules for All-Tackle Length and Flyfishing.

# RULES FOR FISHING IN FRESH AND SALT WATER

(Also see Rules for All-Tackle Length and Rules for Flyishing) **EQUIPMENT REGULATIONS** 

- A. LINE & BACKING
- 1. Monofilament, multifilament, and lead core multifilament lines may be used. For line classes, see World Record Requirements.
- 2. Wire lines are prohibited.
- 3. The use of backing is permissible.
- 4. The catch shall be classified under the breaking strength of the first 16.5 feet (5 meters) of line directly preceding the double line, leader, or hook. This section must be comprised of a single, homogenous piece of line.

#### B. DOUBLE LINE

The use of a double line is not required. If one is used, it must meet the following specifications:

- 1. A double line must consist of the actual line used to catch the fish.
- 2. Double lines are measured from the start of the knot, braid, roll or splice making the double to the farthermost end of the knot, splice, snap, swivel or other device used for securing the trace, leader, lure or hook to the double line.

Saltwater species: In all line classes up to and including 20 lb (10 kg), the double line shall be limited to 15 feet (4.57 meters). The combined length of the double line and leader shall not exceed 20 feet (6.1 meters).

The double line on all classes of tackle over 20 lb (10 kg) shall be limited to 30 feet (9.14 meters). The combined length of the double line and leader shall not exceed 40 feet (12.19 meters).

Freshwater species: The double line on all classes of tackle shall not exceed 6 feet (1.82 meters). The combined length of the double line and the leader shall not exceed 10 feet (3.04 meters).

# C. LEADER

The use of a leader is not required. If one is used, it must meet the following specifications:

The length of the leader is the overall length including any lure, hook arrangement or other device, and is measured to the bend of the last hook. The leader must be connected to the line with a snap, knot, splice, swivel or other device. Holding devices are prohibited. There are no regulations regarding the material or strength of the leader.

Saltwater species: In all line classes up to and including 20 lb (10 kg), the leader shall be limited to 15 feet (4.57 meters). The combined length of the double line and leader shall not exceed 20 feet (6.1 meters).

The leader on all classes of tackle over 20 lb (10 kg) shall be limited to 30 feet (9.14 meters). The combined length of the double line and leader shall be limited to 40 feet (12.19 meters).

Freshwater species: The leader on all classes of tackle shall be limited to 6 feet (1.82 meters). The combined length of the double line and leader shall not exceed 10 feet (3.04 meters).

# D. ROD

- 1. Rods must comply with sporting ethics and customs. Considerable latitude is allowed in the choice of a rod, but rods giving the angler an unfair advantage will be disqualified. This rule is intended to eliminate the use of unconventional rods.
- 2. The rod tip must be a minimum of 40 inches (101.6 cm) in length. The rod butt cannot exceed 27 inches (68.58 cm) in length. These measurements must be made from a point directly beneath the center of the reel. A curved butt is measured in a straight line. When the rod butt is placed in a gimbal, the measurement from the center of the reel seat to the pivot point of the gimbal can be no more than 27 inches. (The above measurements do not apply to surfcasting rods.)

#### E. REEL

- 1. Reels must comply with sporting ethics and customs.
- 2. Power¬ driven reels are acceptable under the following situation and configuration.
  - a) Reels that have power accessories (e.g., electric drill attachments, motors, or other power accessories specifically designed for a reel) that can be physically removed from the reel may be used strictly for the purpose of retrieving a deployed bait or lure at depth all the way to the boat.
  - b) Power accessories may only be used to retrieve a bait or lure completely to the boat and are not permitted for adjusting the position of a bait or lure in the water column. Once a power accessory is attached to the reel, the bait or lure may no longer be legally used to catch a fish and the bait or lure must be retrieved all the way to the boat for manual redeployment before it may be legally used to hook or catch a fish. Power accessories may not be attached to the reel during the deployment of a bait or lure.
  - c) Power accessories must be physically removed from the reel before the act of or hooking or fighting a fish. Any fish that strikes a bait or lure being fished with a reel with power accessories still attached¬ whether or not under electric

operation¬ will not be eligible for record consideration.

- d) Electric reels that do not have removable electronic components that allow them to be completely manually driven are prohibite
- 3. Ratchet handle reels are prohibited.
- 4. Reels designed to be cranked with both hands at the same time are prohibited.

### F. HOOKS FOR BAIT FISHING

- 1. For live or dead bait fishing no more than two single hooks may be used. Both must be firmly imbedded in or securely attached to the bait. The eyes of the hooks must be no less than a hook's length (the length of the largest hook used) apart and no more than 18 inches (45.72 cm) apart. The only exception is that the point of one hook may be passed through the eye of the other hook. A hook may not precede bait, lure or bait/lure combo by more than one hook's length.
- 2. The use of a dangling or swinging hook is prohibited. Double or treble hooks are prohibited.
- 3. A two hook rig for bottom fishing is acceptable if it consists of two single hooks on separate leaders or drops. Both hooks must be imbedded in the respective baits and separated sufficiently so that a fish caught on one hook cannot be foul hooked by the other.
- 4. A photograph or sketch of the hook arrangement must accompany all record applications made for fish caught on two-hook tackle.

#### G. HOOKS & LURES

- 1. When using an artificial lure with a skirt or trailing material, no more than two single hooks may be attached to the line, leader, or trace. The hooks need not be attached separately. The eyes of the hooks must be no less than an overall hook's length (the overall length of the largest hook used) apart and no more than 30.48 centimeters (12 inches) apart. The only exception is that the point of one hook may be passed through the eye of the other hook. The trailing hook may not extend more than a hook's length beyond the skirt of the lure. A hook may not precede bait, lure or bait/lure combo by more than one hook's length. A photograph or sketch showing the hook arrangement must accompany a record application.
- 2. Gang hooks are permitted when attached to plugs and other artificial lures that are specifically designed for this use. Gang hooks must be free swinging and shall be limited to a maximum of three hooks (single, double, or treble, or a combination of any three). It is permissible to imbed or securely attach a gang hook to a lure provided that the hook becomes free swinging once the fish takes the lure. Gang hooks may not be used with live or dead baits. A photograph or sketch of the plug or lure should be submitted with record applications.
- 3. Assist hooks or other such single hooks that are attached to a lure with a lead constructed of monofilament, multifilament, wire or other such material must conform to the following: When using assist hooks on any artificial lure, other than a skirted lure, the lead cannot be more than 1 ½ hook's length and the bend of the hook may not be more than 10.1 centimeters (4 inches), whichever is less, from the closest point of attachment on the lure. Double and treble hooks may not be used as assist hooks.
- 4. Only one lure containing hooks may be used at a time.

### H. OTHER EQUIPMENT

- 1. Fighting chairs may not have any mechanically propelled devices that aid the angler in fighting a fish.
- 2. Gimbals must be free swinging, which includes gimbals that swing in a vertical plane only. Any gimbal that allows the angler to reduce strain or to rest while fighting the fish is prohibited. 3. Gaffs (including flying gaffs) and nets used to boat or land a fish must not exceed 2.44 meters (8 feet) in overall length. In using a flying or detachable gaff, the rope may not exceed 9.14 meters (30 feet). The gaff rope must be measured from the point where it is secured to the detachable head to the other end. Only the effective length will be considered. If a fixed head gaff is used, the same limitations shall apply and the gaff rope shall be measured from the same location on the gaff hook. Only a single hook is permitted on any gaff. Harpoons or lances are prohibited. Tail ropes are limited to 9.14 meters (30 feet). When fishing from a bridge, pier, or other high platform or structure, this length limitation does not apply.
- 3. Entangling devices, either with or without a hook, are prohibited and may not be used for any purpose including baiting, hooking, fighting, or landing the fish.
- 4. Outriggers, downriggers, spreader bars and kites are permitted to be used provided that the actual fishing line is attached to the snap or other release device, either directly or with some other material. The leader or double line may not be connected to the release mechanism either directly or with the use of a connecting device. Spreader bars are also acceptable when used strictly as a teaser.
- 5. Daisy chains, birds, floats and similar devices may only be used if they do not unfairly hamper or inhibit the normal swimming or fighting ability of the fish, thereby giving the angler or crew an unfair advantage in fighting, landing or boating the fish.



6. A safety line may be attached to the rod, reel or harness provided that it does not in any way assist the angler in fighting the fish.

# ANGLING REGULATIONS

- 1. From the time that a fish strikes or takes a bait or lure, the angler must hook, fight, and land or boat the fish without the aid of any other person, except as provided in these regulations.
- 2. If a rod holder is used, once the fish is hooked, the angler must remove the rod from the rod holder as quickly as possible.
- 3. In the event of a multiple strike on separate lines being fished by a single angler, only the first fish fought by the angler will be considered for a world record.
- 4. If a double line is used, the intent of the regulations is that the fish will be fought on the single line most of the time that it takes to land the fish.
- 5. Use of a rod belt or waist gimbal is permitted.
- 6. When angling from a boat, once the leader is brought within the grasp of the mate, or the end of the leader is wound to the rod tip, more than one person is permitted to hold the leader. Anyone assisting a shore-bound or wading angler must be within a rods length of the angler before touching the leader or netting or gaffing the fish.
- 7. One or more gaffers may be used in addition to persons holding the leader. The gaff handle must be in hand when the fish is gaffed.
- 8. The angling and equipment regulations shall apply until the fish is weighed.

# The following acts will disqualify a catch:

- 1. Failure to comply with equipment or angling regulations.
- 2. The act of persons other than the angler in touching any part of the rod, reel, or line (including the double line) either bodily or with any device, from the time a fish strikes or takes the bait or lure, until the fish is either landed or released, or in giving any aid other than that allowed in the rules and regulations. If an obstacle to the passage of the line through the rod guides has to be removed from the line, then the obstacle (whether chum, floatline, rubber band, or other material) shall be held and cut free. Under no circumstances should the line be held or touched by anyone other than the angler during this process.
- 3. Resting the rod in a rod holder, on the gunwale of the boat, or any other object while playing the fish.
- 4. Handlining or using a handline or rope attached in any manner to the angler's line or leader for the purpose of holding or lifting the fish.
- 5. Shooting, harpooning, or lancing any fish (including sharks and halibuts) at any stage of the catch.
- 6. Chumming with or using as bait the flesh, blood, skin, or any part of mammals other than hair or pork rind used in lures designed for trolling or casting.
- 7. Using a boat or device to beach or drive a fish into shallow water in order to deprive the fish of its normal ability to swim.
- 8. Changing the rod or reel while the fish is being played.
- 9. Splicing, removing, or adding to the line while the fish is being played.
- 10. Intentionally foul hooking a fish.
- 11. Catching a fish in a manner that the double line never leaves the rod tip.
- 12. Using a size or kind of bait that is illegal to possess.
- 13. Attaching the angler's line or leader to part of a boat or other object for the

purpose of holding or lifting the fish.

- 14. If a fish escapes before gaffing or netting and is recaptured by any method other than as outlined in the angling rules.
- 15. Holding or touching an angler in a manner that assists them in fighting the fish or takes pressure off of the angler. Touching or briefly holding the angler to prevent them from falling does not constitute a disqualification.





# ILLUSTRATED GUIDE TO EQUIPMENT REGULATIONS Double Lines and Leaders




Double lines are measured from the start of the knot, braid, roll or splice making the double line to the farthermost end of the knot, splice, snap, swivel or other device used for securing the trace, leader lure or hook to the double line. A double line must consist of the actual line used to atch the fish. For saltwater species, the double line shall be limited to 15 feet (4.57 meters) for all line classes up to and including 20 lb (10 kg); and shall be limited to 30 feet(9.14 meters) for line classes over 20 lb (10 kg). For freshwater species, the double line on all classes of tackle shall not exceed 6 feet (1.82 meters).



The leader shall be limited to 15 feet (4.57 meters) for saltwater species in line classes up to and including 20 lb (10 kg), and 30 feet (9.14 meters) for all line classes over 20 lb (10 kg). For fresh water species, the leader on all classes of tackle shall be limited to 6 feet (1.82 meters).



The length of the leader is the overall length including any lure, hook arrangements or other device.



The combined length of the double line and leader shall not exceed 20 ft (6.1 meters) in line classes up to and including 20 lb (10 kg) and 40 feet (12.19 meters) in line classes over 20 lb (10 kg) for saltwater species. The combined length of the double line and leader shall not exceed 10 feet (3.04 meters) for freshwater species.





LEGAL if eyes of hooks no more than 18 inches(45.72cm) apart in baits and no more than 12 inches(30.45cm) apart in lures. ILLEGAL if eyes further apart than these distances.



NOT LEGAL as the second or trailing hook extends more than the hook's length beyond skirt. See also two hook rigs.



NOT LEGAL in bait or lures as eyes of hooks are less than a hook's length (the length of the largest hook) apart.



LEGAL as eyes of hooks are no less than a hook's length apart and no more than 18 inches (45.72 cm) in baits and 12 inches (30.45 cm) in lures.



LEGAL in baits and lures. The point of one hook is passed through the eye of the other hook



LEGAL as eyes of hooks are no less than a hook's length apart and no more than 12 inches (30.45 cm) apart, and the trailing hook does not extend more than a hook's length beyond the skirt.



LEGAL as hook is contained within the skirt.



NOTLEGAL as the single hook extends more than its length beyond the skirt.

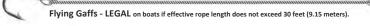


NOT LEGAL as back hook is not firmly imbedded in or securely attached to bait and is a dangling or swinging hook.



LEGAL as both hooks are firmly imbedded or securely attached to bait. Would not be legal if eyes of hooks were more than 18 inches (45.72 cm)apart

#### GAFFS







# ILLUSTRATED GUIDE TO HOOK REGULATIONS Assist Hooks

Assist hooks are hooks that are attached to lures with leads typically constructed of multifilament, wire, monofilament or other similar material. Assist hooks have become wildly popular with vertical jigs and are also being increasingly used with plugs in place of traditional treble hooks.

Assist hooks or other such single hooks that are attached to a lure with a lead constructed of monofilament, multifilament, wire or other such material must conform to the following: When using assist hooks on any artificial lure, other than a skirted lure, the lead cannot be more than 1 ½ hook's length and the bend of the hook may not be more than 101 millimeters (4 inches), whichever is less, from the closest point of attachment on the lure. Double and treble hooks may not be used as assist hooks.



# INTERNATIONAL FLYFISHING RULES EQUIPMENT REGULATIONS

# A. LINE

Any type of fly line and backing may be used. The breaking strength of the fly line and backing are not restricted.

# B. LEADER

Leaders must conform to generally accepted fly fishing customs. A leader includes a class tippet and, optionally, a shock tippet. A butt or taper section between the fly line and the class tippet shall also be considered part of the leader and there are no limits on its length, material, or strength. A class tippet must be made of nonmetalic material and either attached directly to the fly or to the shock tippet if one is used. The class tippet must be at least 15 inches (38.10 cm) long (measured inside connecting knots). With respect to knotless, tapered leaders, the terminal 15 inches (38.10 cm) will also determine tippet class. There is no maximum length limitation. A shock tippet, not to exceed 12 inches (30.48 cm) in length, may be added to the class tippet and tied to the lure. It can be made of any type of material, and there is no limit on its breaking strength. The shock tippet is measured from the eye of the hook to the single strand of class tippet and includes any knots used to connect the shock tippet to the class tippet. In the case of a tandem hook fly, the shock tippet shall be measured from the eye of the leading hook.



# C. ROD

Regardless of material used or number of sections, rods must conform and cast according to generally accepted fly fishing customs and practices. A rod shall not measure less than 6 feet (1.82 m) in overall length and any rod that gives the angler an unsporting advantage will be disqualified. Overall butt length may not exceed six inches when measured from the center of the reel foot to the end of the butt. Overall butt length for two-handed or spey rods longer than 11 feet may not exceed 10 inches when measured from the center of the reel foot to the end of the butt.

# D. REEL

The reel must be designed expressly for fly fishing. There are no restrictions on gear ratio or type of drag employed except where the angler would gain an unfair advantage. Electric or electronically operated reels are prohibited.

# E. HOOKS

A conventional fly may be dressed on a single or double hook or two single hooks in tandem. The second hook in any tandem fly must not extend beyond the wing material. The eyes of the hooks shall be no farther than 6 inches (15.24 cm) apart. Treble hooks are prohibited.

# F. FLIES

The fly must be a recognized type of artificial fly, which includes streamer, bucktail, tube fly, wet fly, dry fly, nymph, popper and bug. The use of any other type of lure or natural or preserved bait, either singularly or attached to the fly, is expressly prohibited. The fact that a fly can be cast with a fly rod is not evidence in itself that it fits the definition of a fly. The use of any fly designed to entangle or foul hook a fish is prohibited. No scent, either natural or artificial is allowed on flies. The use of scented material in a fly is prohibited.

Only a single fly is allowed with the exception of dropper flies that may be used only in the circumstances described below.

Dropper flies are permissible only for fishing for Salmonid species (e.g., trout, grayling, salmon, etc.) under the following

configuration:

1. Dropper flies may consist of no more than two flies fished in tandem that are surface flies, subsurface flies or a combination of the two.

2. The material connecting the two flies must be equal to or less than the breaking strength of the class tippet material connecting the lead fly to the fly leader.

3. Catches will be categorized by the breaking strength of the class tippet preceding the lead fly, no matter which fly the fish is caught on.

# G. GAFFS & NETS

Gaffs and nets used to boat or land a fish must not exceed 8 feet (2.44 meters) in overall length. (When fishing from a bridge, pier or other high stationary structure, this length limitation does not apply.) The use of a flying gaff is not permitted. Only a single hook is permitted on any gaff. Harpoon or lance attachments are prohibited. A rope or any extension cannot be attached to the gaff.

# ANGLING REGULATIONS

1. The angler must cast, hook, fight, and bring the fish to gaff or net unaided by any other person. No other person may touch any part of the tackle during the playing of the fish or give aid other than taking the leader for gaffing or netting purposes. Anyone assisting a shore-bound or wading angler must be within a rods length of the angler before touching the leader or netting or gaffing the fish.

2. Casting and retrieving must be carried out in accordance with normal customs and generally accepted practices. The major criterion in casting is that the weight of the line must carry the fly rather than the weight of the fly carrying the line. Trolling a fly behind a moving water craft is not permitted. The craft must be completely out of gear both at the time the fly is presented to the fish and during the retrieve. The maximum amount of line that can be stripped off the reel is 120 feet (36.57 meters) from the fly.

3. Once a fish is hooked, the tackle may not be altered in any way, with the exception of adding an extension butt. A harness cannot be attached to the fly rod.

4. Fish must be hooked on the fly in use. If a small fish takes the fly and a larger fish swallows the smaller fish, the catch will be disallowed.

5. One or more people may assist in gaffing or netting the fish.

6. The angling and equipment regulations shall apply until the fish is weighed.

# The Following Acts Will Disqualify a Catch:

1. Failure to comply with equipment or angling regulations.

2. The act of persons other than the angler in touching any part of the rod, reel, or line either bodily or with any device during the playing of the fish, or in giving any aid other than that allowed in the rules and regulations. If an obstacle to the passage of the line through the rod guides has to be removed from the line, then the obstacle shall be held and cut free. Under no circumstances should the line be held or touched by anyone other than the angler during this process.

3. Resting the rod on any part of the boat, or on any other object while playing the fish.

4. Handlining or using a handline or rope attached in any manner to the angler's line or leader for the purpose of holding or lifting the fish.

5. Intentionally foul hooking or snagging a fish.

6. Shooting, harpooning, or lancing any fish (including sharks and halibut) at any stage of the catch.

7. Chumming with the flesh, blood, skin, or any part of mammals.

8. Using a boat or device to beach or drive a fish into shallow water in order to deprive the fish of its normal ability to swim.

9. Attaching the angler's line or leader to part of a boat or other object for the purpose of holding or lifting the fish. If a fish escapes before gaffing or netting and is recaptured by any method other than as outlined in the angling rules.

10. When a rod breaks (while the fish is being played) in a manner that reduces its length below minimum dimensions or severely impairs its angling characteristics.

11. When a fish is hooked or entangled on more than one line.

12. Mutilation to the fish, prior to landing or boating the catch, caused by sharks, other fish, mammals, or propellers that remove or penetrate the flesh. (Injuries caused by leader or line, scratches, old healed scars or regeneration deformities are not considered to be disqualifying injuries.) Any mutilation on the fish must be shown in a photograph and fully explained in a separate report accompanying the record application.

13. Holding or touching an angler in a manner that assists them in fighting the fish or takes pressure off of the angler. Touching or briefly holding the angler to prevent them from falling does not constitute a disqualification.

#### ALL-TACKLE LENGTH RULES

GENERAL INFORMATION

All fish entered for Length Records must be measured by anglers at the site of capture and released so that it swims away on their own and in good condition. Fish should be revived by moving it forward in the water to ensure a healthy release. Fish caught and entered for length records are not eligible for weighing and submission for other record categories.

# RULES AND EQUIPMENT REGULATIONS

All IGFA rules and equipment regulations stipulated for fishing with conventional and fly tackle in fresh and saltwater shall apply with the exceptions below. All angling and equipment regulations shall apply until the fish is measured and released alive.

#### A. GAFFS & NETS

1. The use of gaffs to land fish is prohibited.

2. Nets used to boat or land a fish must not exceed 8 feet (2.44 meters) in over all length. (When fishing from a bridge, pier or other high stationary structure, this

length limitation does not apply.)

3. The use of knotless, rubber coated nets or other similarly designed nets that minimize slime and scale removal is strongly recommended.

# B. MEASURING DEVICE

1. All fish must be measured using an official IGFA measuring device.

2. The measuring device mat may be shortened by cutting it, but it may not be rejoined after it has been shortened.

# ANGLING REGULATIONS

# The Following Acts Will Disqualify a Catch:

1. Failure to comply with IGFA equipment or angling rules.

2. If the fish dies during the documentation process, or does not swim away on its accord after release

# LENGTH RECORD REQUIREMENTS

All fish entered for Length Records are subject to the same requirements stipulated for other record categories with following additions and exceptions. Species eligible for All Tackle

Length World Records may be found in the World Record Game Fishes book or online at www.igfa.org.


# A. MEASURING REQUIREMENTS

1. Fish must be measured using an official IGFA measuring device on a flat surface.

2. The fish's snout must be touching the nose stop and free of lures or lifting devices.

With the fish lying on top of the measuring device, measurements will be taken from the most forward part of the fish's snout to the rear center edge of the tail.
 All measurements will be made in centimeters.

5. Fish that measure between centimeter increments shall be recorded at the lower of the two increments. For example, a fish that measures between 45 and 46 centimeters will have a recorded length of 45 centimeters.



Measure to rear center edge of the tail. If measurement falls between two increments then record the lower of the twoincrements.

# B. MINIMUM LENGTH REQUIREMENTS FOR VACANT RECORDS

Fish entered for vacant record categories must measure within the top half of that species maximum recorded length, as shown in the eligible species list.

# C. MINIMUM LENGTH REQUIREMENTS NEEDED TO DEFEAT OR TIE EXISTING RECORDS

1. To defeat an existing record, the fish must measure at least two (2) centimeters longer than the existing record

2. A catch which matches the length of an existing record or exceeds the length

by less than 2 centimeters will be considered a tie. In the case of a tie claim involving more than two catches, length must be compared with the original record (first fish to be caught). Nothing measuring less than the original record (first fish to be caught) will be considered.

# D. PHOTOGRAPHIC REQUIREMENTS

Photographs included with applications must contain the following information.

1. The full length of the fish on the measuring device clearly showing the position of the mouth and tail. The fish may be held in position, but must be done in a manner that does not obscure the view of the fish on the tape.

2. A close up showing the position of the fish's nose and tail on the measuring device.

3. The angler with the fish.

4. The rod and reel used to make the catch.

# **GENERAL BEST HANDLING PRACTICES**

To remove your fish from the water to document it for record purposes, anglers should use either hands or a knotless, rubberized landing net to minimize slime and scale loss. Lip gripping devices may be used to help subdue fish. However, large fish should not be hoisted vertically out of the water, as this can cause damage to jaw muscle and bone as well as to internal organs. The best method for removing fish from the water by hand is to grip the fish or the lower jaw and support the fish's underside. Again, the point is always to hold fish horizontally and not vertically.

### DOCUMENTATION

IGFA records require pictures, measurement and/or weighing of the catch. All of this takes time, so you should have the necessary equipment ready before landing the fish. If the documentation process takes longer than several minutes, periodically place the fish back in the water or place in a live well to allow it to breathe.

# RELEASING

Considerable time and care should be exercised when releasing fish. Fish should be placed in the water and held by the base of the tail. If the fish is does not swim away from your grasp on its own, gently move it forward in the water to get water flowing over the gills. For best results, move the fish in the forward direction only instead of back and forth. A fish's gills somewhat resemble the pages of a book and are designed for water flow in only one direction. Moving the fish in a slow circle or gently towing it behind the boat will accomplish this.

# WORLD RECORD REQUIREMENTS

Game fish catches can only be considered for world record status if they are caught according to International Angling Rules. Following is information on world record categories, requirements, and procedures for filing claims. An application fee of \$50 U.S. for members and \$80 U.S. for non-members is required for each claim. All materials submitted become the property of IGFA.

# WORLD RECORD CATEGORIES

#### GENERAL INFORMATION

IGFA maintains world records for both freshwater and saltwater game fish in all tackle, all- tackle length, line class, tippet class and junior angler categories.. In order to qualify for a record, a catch must be a minimum of 1 pound (.453 kg) in weight, and must outweigh the existing record by the required amount or meet the minimum weight requirements, if any, for vacant records.

No applications will be accepted for fish caught in hatchery waters, sanctuaries or small bodies of water that are stocked with fish for commercial purposes. The intent of this rule shall prevail and IGFA retains the right to determine its applicability on a case by case basis. The catch must not be at variance with any laws or regulations governing the species or the waters in which it was caught.

When an additional species of game fish is made eligible for IGFA world records, the effective date will be announced. Fish caught on or after the effective date will be eligible for records. Announcement of an additional species in the World Record Game Fishes book or in other IGFA publications will be considered proper notification in lieu of any other notice.

If an angler submits more than one application for the same record, caught on the same day, only the heaviest or longest of the fish will be accepted.

#### ALL-TACKLE CATEGORY

*All-Tackle world records* are kept for the heaviest fish of a species caught by an angler in any line class up to 130 lb (60 kg). Fish caught on lines designed to test over the 130 lb (60 kg) class will not be considered for record claims.

All-tackle record claims are considered for all species of fish caught according to IGFA angling rules.

Applications for species not currently included in the IGFA line class and tippet class listings must meet the following criteria:

1. The fish must represent a valid species with a recognized scientific name.

2. The fish must be identifiable based on photos and other supporting data presented with the application.

3. The fish must be considered "trophy-sized." A rule of thumb is that the weight must fall within the top half of the estimated maximum weight of the species. If no maximum weight is available, it must fall within the top half of the maximum reported length for the species. Maximum reported weight and length for species may be found at www.fishbase.org or from other reputable sources.

#### ALL-TACKLE LENGTH CATEGORY

*All-Tackle Length World Records* are kept for the longest fish of each eligible species caught according to the IGFA International Angling Rules in any Line Class up to 60 kg. (130 lb.) and released alive.

#### JUNIOR ANGLER CATEGORIES

*Junior World Records* are kept for the heaviest fish of each eligible species in any Line Class up to 60 kg. (130 lb.). Junior records are kept for both male and female anglers

ages 1116. All species recognized for Line Class records and Tippet Class records are also recognized for Junior records. All IGFA International Angling Rules apply, with the exception that fish do not have to be weighed on land.

*Smallfry World Records* are kept for the heaviest fish of each eligible species in any Line Class up to 60 kg. (130 lb.). Smallfry records are kept for both male and female anglers ages 10 and under. All species recognized for Line Class records and Tippet Class records are also recognized for Smallfry records. All IGFA International Angling Rules apply, with the exception that fish do not have to be weighed on land.

#### LINE CLASS & FLY ROD CATEGORIES

*Line Class World Records* are kept for each eligible species according to the breaking strength of the first 5 meters (16.5 feet) of line directly preceding the double line, leader or hook. This section must be comprised of a single, homogeneous piece of line. For all Line Class records, the weight of the fish must be at least ½ of the Line Class used to make the catch.

*Tippet Class World Records* are kept for the eligible species according to the breaking strength of the class tippet. For all Tippet Class records, the weight of the fish must be at least 1/2 of the Tippet Class used to make the catch. World records are kept in the following Line and Tippet classes:

Line Cl	asses	Tippet Classes					
Metric	U.S. Customary	Metric U.S.	Customary				
1 kg	2 lb	1 kg	2 lb				
2 kg	4 lb	2 kg	4 lb				
3 kg	6 lb	3 kg	6 lb				
4 kg	8 lb	4 kg	8 lb				
6 kg	12 lb	6 kg	12 lb				
8 kg	16 lb	8 kg	16 lb				
10 kg	20 lb	10 kg	20 lb				
15 kg	30 lb						
24 kg	50 lb						
37 kg	80 lb						
60 kg	130 lb						

#### LINE TESTING

IGFA tests all line and tippet samples submitted with world record claims in accordance with the metric line class designations, which vary slightly from the standard U.S. customary designations. For example, the U.S. customary equivalent of 4 kilograms is 8.81 pounds. Thus, line designated by the manufacturer as 8 lb class line may test up to 8.81 pounds (4 kg) to qualify for an 8 lb line class record. The U.S. customary equivalents in pounds for the metric line classes are as follows:

Metric	U.S. Equivalent
1 kg	2.20 lb
2 kg	4.40 lb
3 kg	6.61 lb
4 kg	8.81 lb
6 kg	13.22 lb
8 kg	17.63 lb
10 kg	22.04 lb
15 kg	33.06 lb
24 kg	52.91 lb
37 kg	81.57 lb
60 kg	132.27 Lb

Line and tippet samples submitted with record claims are uniformly tested in accordance with Government specifications, which have been modified and supplemented by IGFA.

Note: ICFA offers a line and tippet testing service for members only.

# **RECORD CATCH REGULATIONS**

GENERAL INFORMATION

1. Protested applications or disputed existing records will be referred to the IGFA Executive Committee for review. Its decisions will be final. IGFA reserves the right to refuse to consider an application or grant a claim for a record application. All IGFA decisions will be based upon the intent of the regulations.

2. Any and all claims and/or disputes regarding the IGFA International Angling Rules shall be governed by and construed and enforced in accordance with, the laws of the State of Florida, without regard to such jurisdiction's conflict of laws principles. In the event that parties are unable to mutually resolve any dispute, controversy or claim arising out of, in connection with, or in relation to the IGFA International Angling Rules, such dispute, controversy or claim shall be resolved by litigation; in that connection, each of the parties to such dispute hereby

(i) irrevocably and unconditionally consents to submit itself to the sole and exclusive personal jurisdiction of any federal or state court located within Broward County, Florida (the "Applicable Courts"),

(ii) waives any objection to the laying of sole and exclusive venue of any such litigation in any of the Applicable Courts,

(iii) agrees not to plead or claim in any such court that such litigation brought therein has been brought in an inconvenient forum and agrees not to otherwise attempt to deny or defeat such personal jurisdiction or venue by motion or other request for leave from any such court, and

(iv) agrees that it will not bring any action, suit, or proceeding in connection with any dispute, claim or controversy arising out of or relating to the Angling Rules in

any court or other tribunal other than any of the Applicable Courts. Nothing in this Section shall prevent enforcement in another forum of any judgment obtained in the Applicable Courts.

In the event that it shall become necessary for any party to take action of any type whatsoever to enforce the terms of the IGFA International Angling Rules, the prevailing Party shall be entitled to recover all its costs, including attorneys' fees, costs, and expenses, including all out-of-pocket expenses that are not taxable as costs, incurred in connection with any such action, including any negotiations, mediations, arbitrations, litigation, and appeal.

3. When a substantial award is specifically offered for a world record catch in any line or tippet class, only a claim for an all-tackle record will be considered.

4. In some instances, an IGFA officer or member of the International Committee or a deputy from a local IGFA member club may be asked to recheck information supplied on a claim. Such action is not to be regarded as doubt of the formal affidavit, but rather as evidence of the extreme care with which IGFA investigates and maintains its records.

### SPECIES IDENTIFICATION

1. Photographs must be submitted by which positive identification of the exact species can be made. Read the rules on photographs at the end of this section, and refer to the Species Identification section in the World Record Game Fishes book to determine which features must show to identify your fish. Applications without photographs will not be accepted.

2. If there is the slightest doubt that the fish cannot be properly identified from the photographs and other data submitted, the fish should be examined by an ichthyologist or qualified fishery biologist before a record application is submitted to IGFA. The scientist's signature and title (or qualifications) should appear on the IGFA application form or on a separate document confirming the identification of the species.

3. If a scientist is not available, the fish should be retained in a preserved or frozen condition until a qualified authority can verify the species or until notified by IGFA that the fish need no longer be retained.

4. If no decision can be made from the photographs and the angler can provide no further proof of the identification of the species, the record claim will not be considered.

#### WITNESSES TO CATCH

On all record claims, witnesses to the catch are highly desirable if at all possible. Unwitnessed catches may be disallowed if questions arise regarding their authenticity. It is important that the witnesses can attest to the angler's compliance with the IGFA International Angling Rules and Equipment Regulations.

MINIMUM WEIGHT REQUIREMENTS

For all Line Class and Tippet Class categories, the catch must weigh at least ½ as much as the Line Class or Tippet Class. For example, a fish entered for the 6 kg. (12 lb.) Line Class or Tippet Class category must weigh a minimum of 2.72 kg. (6 lb.).

# WEIGHTS NEEDED TO DEFEAT OR TIE EXISTING RECORDS

To replace a record for a fish weighing less than 25 pounds (11.33 kg), the replacement must weigh at least 2 ounces(56.69 gm) more than the existing record.
 To replace a record fish weighing 25 pounds (11.33 kg) or more, the replacement must weigh at least one half of 1 percent more than the existing record.

Ex: At 100 pounds (45.35 kg) the additional weight required would be 8 ounces (226.7 gm); at 200 pounds (90.71 kg) the additional weight required would be 1 pound (.453 kg).

3. A catch which matches the weight of an existing record or exceeds the weight by less than the amount required to defeat the record will be considered a tie. In case of a tie claim involving more than two catches, weight must be compared with the original record (first fish to be caught). Nothing weighing less than the original record will be considered. In the event of an angler tying an existing record they currently hold; the catch must weigh at least 28.35 grams (1 ounce) greater than their current record to qualify for a tie

# TIME LIMIT ON CLAIMS

With the exception of all-tackle records only, claims for record fish caught in U.S. continental waters must be received by IGFA within 60 days of the date of catch. Claims for record fish caught in other waters must be received by IGFA within three months of the date of catch.

#### WEIGHING REQUIREMENTS

1. All fish submitted for record consideration must be weighed on scales that have been certified for accuracy by government agencies or other qualified and accredited organizations within the past 12 months. Disinterested witnesses to the weight should be used whenever possible. If at the time of weighing the fish the scale has not been properly certified within the past twelve months, it must be checked and certified for accuracy as quickly as possible, and an official report stating the findings of the inspection prior to any adjustment of the scale must be included with the record application.

2. The weight of the sling, platform, or rope (if one is used to secure the fish on the scales) must be determined and deducted from the total weight.

3. No estimated weights will be accepted. With the exception of Junior and Smallfry records, fish must be weighed on land

4. Only weights indicated by the graduations on the scale will be accepted. Visual fractionalizing of these graduations is not allowed. Any weights that fall between two graduations on the scale must be rounded to the lower of the two.

5. IGFA reserves the right to require any scale to be re¬certified for accuracy if there are any indications that the scale might not have weighed correctly.

Note: IGFA offers a scale certification service for IGFA members at a fee of \$40 USD.

#### PREPARATION OF CLAIMS

To apply for a world record, the angler must submit a completed IGFA application form, the mandatory length of line and terminal tackle (described below) used to catch the fish, and acceptable photographs of the fish, the tackle used to catch the fish, the scale used to weigh the fish, and the angler with the fish.

#### APPLICATION FORM

A current, official IGFA world record application form must be used for record claims. This form may be found on the www.igfa.org website or in the 2021 World Record Game Fishes book. No other version of the application form will be accepted.

When making any record claim, the angler must indicate the specified strength of the line or tippet used to catch the fish. In the cases of Line Class and Tippet Class records, this will place the claim in an IGFA Line or Tippet Class category (see Line

Class and Tippet Class categories). All lines and tippets will be examined by IGFA to verify the specified strength of the line. If the line or tippet over tests its class, the application will be considered in the next highest class. If the line or tippet under tests into a lower Line or Tippet Class, the application will not be considered for the lower Line Class or Tippet Class. The heaviest Line Class permitted for both freshwater and saltwater records is 60 kg. (130 lb.). The heaviest Tippet Class permitted for Tippet Class records is 10 kg. (20 lb.). If the line or tippet over tests these maximum strengths, the claim will be denied

Extreme care should be exercised in measuring the fish, as the measurements are often important for weight verification and scientific studies. See the measurement diagram on the record application to be sure you have measured correctly.

The angler is responsible for obtaining the necessary signatures and correct addresses of the boat captain (where applicable), weighmaster (where applicable) and witnesses on the application. If an IGFA officer or representative, or an officer or member of an IGFA club is available, he or she should be asked to witness the claim. The angler must appear in person before a qualified authority to have an application notarized. In locations where notarization is not possible or customary, the signature of a government official, a member of an embassy, legation or consular staff or an IGFA officer or representative may replace notarization. Applications delivered to the IGFA Headquarters in person do not require notarization

Any deliberate falsification of an application will disqualify the applicant for any future IGFA world record and any existing records will be nullified.

#### LINE OR TIPPET SAMPLE

All applications caught on fly fishing tackle must be accompanied by the fly, the entire tippet and the entire leader connected in one piece

All applications caught on conventional tackle must be accompanied by the entire leader (including the hook or hooks), the double line and at least 5 meters (16.5 feet) closest to the double line, leader or hook. All line samples and the leader (if one is used) are to be submitted in one piece. Broken or incomplete line samples must be accompanied by a full explanation. The IGFA reserves the right to reject applications with broken line samples that prevent it from testing the breaking strength and/or verifying the length of the double line and leader. If a lure is used with the leader, the leader should be cut at the eye attachment to the lure. Each line sample must be submitted in a manner that it can be easily unwound without damage to the line. A recommended method is to take a rectangular piece of stiff cardboard and cut notches in two opposite ends. Secure one end of the line to the cardboard and wind the line around the cardboard through the notched areas. Secure the other end, and write your name and the specified strength of the line on the cardboard. Any line sample submitted that is tangled or cannot be easily unwound will not be accepted.

#### PHOTOGRAPHIC REQUIREMENTS

Photographs showing the full length of the fish, the rod and reel used to make the catch, and the scale used to weigh the fish must accompany each record application. A photograph of the angler with the fish is also required. For species identification, the clearest possible photos should be submitted. This is especially important in the cases of hybrids and fishes that may be confused with similar species. Shark applications should include a photograph of the shark's teeth and of the head and back taken from above in addition to the photographs taken from the side. Whether the shark has or does not have a ridge between the dorsal fins should be clearly evident in this photograph for identification purposes.

For best results, photograph the fish broadside to the camera so that no part of the fish is obscured. The fins should be fully extended and not obscured with the hands in cases where the number of spines and rays need to be counted. When photographing a fish lying on its side, the surface beneath the fish should be smooth and a ruler or marked tape placed beside the fish if possible. Photographs from various angles are most helpful. An additional photograph of the fish on the scale with actual weight visible is also helpful. It is important that we have clear, publishable photographs of the fish and the angler, including action shots, if available. Original, high resolution digital files are preferred and will assist the IGFA in publicizing the world record catch. The IGFA encourages anglers to release record fish whenever possible and we prefer to see photos of fish carefully being held horizontally, and not vertically, to prevent harming the fish.

Note: IGFA's quarterly magazine, the International Angler, keeps anglers up to date on world record catches. It is important that we have clear, publishable photographs of the fish and the angler. If you have action shots of the catch, we would like to see them also.

#### **CONVERSION FORMULAS FOR WEIGHTS & MEASURES**

Persons submitting world record claims are required to provide the weights and measurements of the fish in the units in which they were taken. The following formulas are provided for your information.

WEIGHTS				MEASURES					
Ounces	x	28.349	= Grams	Inches	х	25.4	= Millimeters		
Ounces	x	0.02835	= Kilograms	Inches	х	2.54	= Centimeters		
Pounds	х	453.59	= Grams	Feet	х	30.48	= Centimeters		
Pounds	х	0.45359	= Kilograms	Feet	х	0.3048	= Meters		
Grams	х	0.0353	= Ounces	Millimeters	х	0.03937	= Inches		
Grams	х	0.002	= Pounds	Centimeters	х	0.3937	= Inches		
Kilograms	х	35.2736	= Ounces	Centimeters	х	0.0328	= Feet		
Kilograms	х	2.2046	= Pound	Meters	Meters x 39.37 =				
MISCELLANEC 1 pound force 1 kilogram force 1 fathom	х	4.448 9.806 6	= Newtons = Newtons = Feet						

#### **RELEASE RULES AND RECOMMENDATIONS**

Many fishing tournaments, especially for billfish, use IGFA's angling rules as their foundation. Central to this is the belief that IGFA rules stipulate that a fish is considered caught once the leader is wound to the rod tip or grasped by the mate or other person. However, no such language exists in IGFA's angling rules because these rules were designed for world records where the fish is not considered caught until it was weighed. Over the years, IGFA has been approached by numerous individuals to codify a set of release rules. It is IGFA's hope that establishing a definition for an official release will not only institute a standard by which anglers can compare releases, but also, and more importantly, encourage anglers to continue releasing fish. At its recent annual board meeting in January, the IGFA Board of Trustees approved the following:

IGFA will consider a fish officially released when one of the following actions is completed:

A. The mate is able to grab the leader

B. The swivel hits the rod tip

C. The connection (knot, splice, etc.) between the leader and the mainline/double line/ fly line passes through the rod tip

Leader lengths must conform to current IGFA tackle requirements. Specifically, for

line up to and including 10 kg (20 lb) the leader may not exceed 15 feet. In lines over 10 kg (20 lb), the leader may not be in excess of 30 feet. All leader measurements are inclusive of the lure or hook arrangement and are measured to the bend of the last hook. IGFA tackle requirements for fly fishing do not stipulate a maximum overall length for fly leaders. However, since IGFA rules do not allow class tippets heavier than 10 kg (20 lb), IGFA will adopt the convention of allowing a maximum fly leader length of 15 feet in keeping in accordance with the regulations for conventional tackle. Fly leader length is inclusive of the fly and will be measured to the bend of the last hook. Shock tippets may not measure more than 12 inches (30.48 cm) in length and class tippets must be a minimum of 15 inches (38.10 cm) in length.

In addition to the suggested rule above, IGFA also recommends the following best practices for safe and ethical release of fish.

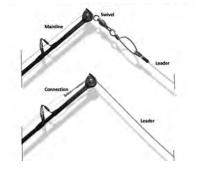
• Circle hooks are encouraged when fishing with live or dead natural bait The hook should be removed if possible and will not cause additional harm to angler or fish

• If the hook cannot be removed, the leader should be cut as close to hook as possible

• Mates should refrain from manually breaking or "popping" leaders because this can cause additional harm to fish, especially those not hooked in the jaw.

• Ample time should be taken to revive exhausted fish by gently moving them forward in the water to get water flowing over the gills.

• Knotless, rubber coated nets should be used on fish that are netted.







# Flow South, Inc.

Specializing in Industrial Control Valves and Valve Automation

Local Savannah Stock for Fast Deliveries

2305 Rowland Avenue Suite 106 Savannah, Georgia 31404

> David Adams 912-303-9402 (office) 912-658-3152(cell)

#### SAVANNAH SPORT FISHING CLUB APPLICATION FOR CERTIFICATION OF RECORD FISH AND BILLFISH REGISTRY

NAME OF BOAT				
NAME OF ANGLER		MEMBER: YES	NO	
NAME OF SKIPPER		MEMBER: YES	NO	
TYPE OF FISH		WEIGHT:	LBS	OZ.
LENGTH: X-X	GIRTH			
XX-XX				
LINE CLASS:		BAIT OR LURE:		
CAUGHT:				
TIME OF DAY CAUGHT:	DATE:	FISHING TIME:		

Signatures are required only for application for certification of record fish. I CERTIFY THAT ABOVE DESCRIBED FISH WAS CAUGHT ACCORDING TO IGFA INTERNATIONAL ANGLING RULES (WIRE LINE CLASS AND TREBLE HOOKS EXCLUDED) AND WAS WEIGHED ON A SCALE CERTIFIED BY THE STATE OF GEORGIA.

ANGLER SIGNATURE:

#### I CERTIFY THE ABOVE DESCRIBED FISH WAS CAUGHT BY THE NAMED ANGLER ON A BOAT WHICH LEFT AND RE-ENTERED GEORGIA COASTAL WATERS.

SKIPPERS SIGNATURE:

# I CERTIFY THE ABOVE FISH WAS WEIGHED ON A SCALE CERTIFIED BY THE STATE OF GEORGIA.

WITNESS SIGNATURE:\_

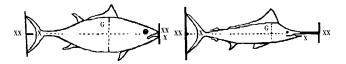
The weighmaster shall not be a crew member or skipper of the vessel involved.


SSFC REQUIRES A LINE SAMPLE CONSISTING OF THE ENTIRE LEADER, DOUBLE LINE, AND AT LEAST TWENTY FEET OF THE SINGLE LINE CLOSEST TO THE DOUBLE LINE, LEADER OR HOOK. ALL LINE SAMPLES AND THE LEADER (IF ONE IS USED) MUST BE SUBMITTED IN ONE PIECE. IF A LURE IS USED WITH THE LEADER, THE LEADER SHOULD BE CUT AT THE EYE ATTACHMENT OF THE LURE.

THE APPLICATION AND LINE SAMPLE SHOULD BE GIVEN TO THE TOURNAMENT WEIGHMASTER OR CHAIRMAN OF THE TOURNAMENT COMMITTEE.

#### SPECIES MEASUREMENTS

Measure as indicated below, taking lengths from X to X and XX to XX. Take girth around the fish on line marked G or at largest dimension location.







Stacey E. Horner Owner/Travel Consultant

Tel:912-897-5214 or 800-627-3925 Fax: 912-897-5219 7906 US HWY 80 Suite 7 Savannah, GA 31410 stacey@islandstravel.net

Joel Carter

Office: 912-208-0560 joel@carcoproperties.com



www.propertymanagementsavannah.com



Membership

# "PROVIDING EXEMPLARY SERVICE At an Affordable price"



# PROUDLY SERVING THE COASTAL Empire and the low country

Locally owned and operated by Burke & Ben Wall. Specializing in: Residential • Commercial • Industrial Construction Demolition • Hauling/Disposal • Special Waste Projects



125 B Pine Meadow Drive • Pooler, GA 31322 Fax: 912.964.2009 • www.atlantic-waste.com

VISA

DISCOVER MasterCard

we accept

<b>Joined</b> 1995 2019 2020 2019	1994 1994 2000 2003 2003 2003 2003 2003 2003 200	2019 2019 2011 2019 2020 2020 2020 2020	22013 2013 2013 2013 2013 2013 2013 2013	2015 2019 2019 2019 2019 2016 2016 2016 2016 2016 2016 2016 2016	2009 2019 2018 2015 1997 1995
<b>Cell</b> 912-897-9223 912-507-9208	912-897-2907 912-897-2465 912-897-2465 912-897-6532 912-897-6532 912-897-1326	912-356-5121 912-897-8800 912-898-3491 912-898-3487	912-898-3755 770-479-8550 912-313-8557 912-313-8567 912-898-1355 912-354-5396	912-692-1001 912-353-7262 912-897-7785	912-748-7286 912-356-0006
Home 912-303-9402	912-29-2905 912-231-6733 912-484-8865 912-484-7780 912-965-0111	912-233-3208 912-756-3999 912-201-4705	912-355-8825 912-695-3089 912-223-5516	912-353-8755 912-691-1929 912-355-2930 912-355-2930	912-629-3102 912-629-3102 912-356-0006
Primary 912-658-3152 912-657-7715 912-459-4313 912-429-4310 912-4494-1510	912-547-3077 912-484-8865 912-484-7780 912-662-2714 912-664-8772 912-664-5507 912-664-5507 912-664-5507 912-664-5507 912-664-5507 912-664-5507 912-664-5507 912-664-5507 912-664-5507 912-658-5507	912-687-5449 912-687-5860 912-657-5686 843-384-4857 912-655-5670 912-655-567 912-655-560 912-6589 912-484-1757 912-484-1757	912-604-1939 912-313-3971 912-313-3971 912-313-8565 912-312-0097 912-414-6720 912-414-6720 912-233-5516 912-233-5516 912-233-5516 912-233-5516 912-233-5516 912-560-8864 540-840-1565	912-389-6482 912-555-5560 912-557-2340 912-558-431 912-558-4831 912-259-1100 912-261-2774 704-996-5333 704-996-5333 912-2596-3746 912-2596-3746	912-507-931 912-505-3407 912-596-3407 912-663-8747 912-441-0832
e	66666666666666666666666666666666666666		GGGGGGGGGGGGGGGGGGGGGGGGGGGGGGGGGGGGGG		GA 31410 GA 31415 GA 31416 GA 31406 GA 31406 GA 31410 GA 31410 GA 31410
<b>City</b> Savannah Savannah Savannah Savannah	Savannah Savannah Savannah Savannah Savannah Savannah Savannah	Savannah Savannah Rardeeville Savannah Savannah Midway Savannah Savannah	Savannah Savannah Savannah Savannah Savannah Savannah Savannah Savannah	σ	
Address 119 N Marsh Road 116 Brogdon Street 224 Debra Road 5 Blue Crab Point 108 ML Owens Road	8 Bringantine Court 8 Princy Point Rd 17 Cedar View Drive 344 Bradley Point Rd 4 Cedar View Court 5 Landon Lane 701 Country Club Drive 701 Country Club Drive 701 Box 30563	2.9 Hatsletters Ketreat 2.9 Butler 2 Bradley Pines Dr 50 Box 482 546 Suncrest Blvd 1 Longfield Drive 744 Sunshine Lake Rd. 738 Rica Mill Dr 204 Bradley Point Road 303 Bradley Point Road	140 Coffee Pointe Drive 140 Coffee Pointe Drive 10 Jamaica Run 122 Lyman Hall 15 Fox Squirrell Dr 124 Full Moon Lane 528 Oemler Loop 177 Grays Creek Drive 177 Mid Thiste Lane PO Box 30575	8005 US Hwy 80 East, A-1 150 Cedar St. 46 Wild Thiste P.O. Box 16387 9323 Whitelield Ave. 1208 Wilmington Island Rd 2902 River Drive Unit C202 1310 E. Derenne 13109 Whisper Creek Drive 13109 Whisper Creek Drive 132 Wilmington Island Road 904 Prior Street St. 004 Prior St.	51 Country Curron 51 48 Chisolm Rd 130 Sweet Bailey Cove 415 Durden Drive 8503 Elmhurst Ct 1226 Wilmington Island Road PO Box 9092
Spouse Lynn Heather Liz	Carol Shannon Shannon Leah Jennifer Lisa Catherine	Kebekan Kim Jennifer Alice Elizabeth Ashley Krista Vreinia	Erin Sharon Lindsan Negan Vickie Tracey Alex Heather Cindy	Staceý Amy Parge Stephanie Megan Lisa Lake Allicon	Angela Heather Lynn Mali
Name Adams, David Aeger, Brian Albert, Matt Ambos, Drew	Austin, Jian Austin, Lawrence Bacon, Peyton III Ball, Jason Barksdale, Ben Bazemore, Brent Basenett, Julius H Benett, Julius H	Boentley, Scack Boentley, Shawn Bowers, Willie Bradley, Bill Bradley, Bill Bremer, Jay Bremer, Thomas Brigtion, Dr Hunter Broderick, Katte Broderick, Katte	Brown, Robert Bryant, Naher Buyant, Jason Buyant, Valter Buck, Scott Butler, Ross Calvert, Roger D Cambell, Whit Cambell, Whit Carry Cindy	Carter, Joel Constansen, Kyle Cook, Chris Coomer, Richard Coomer, Richard Covan, Wymn Crecy, Riley Dail, Jay Dail, James Dakell, James Dakell, James Dakell, James Dakell, James Damon, Holke	Dewberry, Jimmy Difommaso, Ed Dodd, Michael Dorman, Clint Dorsey, Alex Dorsey, Dennis

<b>Joined</b> <b>Joined</b> 2013 2013 2013 2013 2013 2013 2013 2014 2014 2014 2014 2015 2015 2015 2015 2015 2016 2016 2017 2017 2017 2017 2017 2017 2017 2017													
Cell	912-898-1589 912-897-9258 912-598-5033 912-897-5289 912-313-4921	912-236-9276 912-353-7155	912-897-3739 912-355-7011	912-355-8955 9123523457	912-220-6707 912-897-9243	9122-897-2311	912-224-0942 912-898-6327	912-484-7199	912-897-2478 912-288-6399 912-484-3061	912-897-6156	912-690-5331 912-238-1948	912-944-7055	912-354-7252
Home	912-303-9355 912-232-4363 912-238-7203 912-401-5288	912-353-8188	912-234-1361 912-349-0205	912-354-5516 912-201-0050		912-965-0055 912-234-1361	912-376-8776 912-224-0942 912-398-3721	912-354-3671	912-897-4921	912-350-8881	912-356-1551	912-921-3410	912-232-5500
<b>Primary</b> 912-667-5697 406-830-0400	912-395-0338 912-547-4258 912-658-4722 912-856-2066 912-401-5288 912-313-4921	912-441-3083 912-658-5831 912-657-3789 912-657-3789	912-656-4606 912-656-4606 912-663-0116	912-663-7968 912-398-2457 912-656-9097	912-210-2188 912-220-6707 912-210-2190	912-665-0881 912-665-0881 912-665-0881	912-224-0313 912-224-0942 912-398-3721	912-61-414-8094 912-661-2508 912-661-2508	912-655-1096 912-429-7671 912-271-3925 912-484-3061	912-665-0992	912-690-5331 912-441-3321 912-247-6774	912-330-7000 912-484-3061 404-433-3872 912-313-5422	912-224-7061 912-655-7545 912-655-7545 912-658-4209 912-601 912-401-4626 913-313-5703 913-313-5703
<u>د</u>		GA 31419 GA 31404 GA 31411			GA 31406 GA 31406 GA 31410				Ga 31406 GA 31410 GA 31411 GA 31410				4 GA 31328 GA 31406 GA 31446 GA 31412 GA 31410 GA 31411 GA 31411
<b>City</b> Savannah Savannah	Savannah Savannah Savannah Savannah Savannah Savannah	Savannah Savannah Savannah	Savannah Savannah Savannah	savannan Savannah Savannah Savannah	Savannah Savannah Savannah	Savannan Savannah Savannah	Savannan Savannah Savannah	Savannan Savannah Savannah	Savannah Savannah Savannah Savannah	Savannan Savannah Savannah	Savannah Savannah Savannah	Savannah Savannah Savannah Savannah	Tybee Island Savannah Statesboro Midway Savannah Savannah Savannah
Mailing Address 305 Larbre Rd. 438 E. 51st Street	309 Sandy Springs Road 604 Herb River Drive 150 Grays Creek Drive 9 Lightenstone Court 109 Key Island Dr. 1016 Debbie St	e 2276 Grove Point Rd 5 Ockstead Ct 9 Mackay Ln	2 Longstreet Laire 8 Cedar Cove 405 Wheeler St	203 N. Cromwell Kd. 700 View Point Drive 9846 Lehigh Ave. 31 A Island Drive	9120 Ferguson Avenue 9120 Ferguson Avenue 6 Marsh Harbor Drive N	483 Butler Ave. 127 Lagoon View Crossing	PO Box 6097 PO Box 30458	7300 Abercorn Street, Ste A 113 Lyman Hall Rd	302 McAlpin Drive 124 Palmetto Dr 6 Modena Rd 412 Suncrest Blvd.	PO Box 15141 37 Palmetto Bay Road 13 בה אילוינליסול שיילי שיי	207 Maria Rd. 67 Maria Bluff Drive 634 Valleybrook Rd	731 Pointe South Drive 439 B Hunt Drive 123 Sea Palm Road 7 Thibault Lane	605 Miller Ävenue. Unit B. 29 Flum Drive 267 Westbrooke Drive 85 Japonica Drive 201 Bradley Point Road PO Box 14651 25 Modena Island Drive
<b>Spouse</b> Gloria	Laurie Eleanor Julie Terri	Sarah Catherine Adrienne	Helen Marie Barbara	Janet JoAnn Lindsey	Michelle	Amanda Patty	Jennifer	Jameson Caroline	Lindsey Kim	Stephanie	Sara Holley	Faithe Katie Heather	Leslie Kat Debbie Dawn Cheryl
<b>Name</b> Dorsey, Jason Dubose, Chad	Duggan, Sean Eadeg Jack R. Elliott, Madison Estvander, Michael Eurek, Duane Evans, Robert	Ezelle, Stephen Fabrizio, Steve Ferrelle, Chas	Fleming, Michael Friedenberg, Ricky S.	Geriner, montas Chris Geriner Jr., Richard Goldberg, Ben Goldberg, Jeff	Greene Jr, Bruce Greene, Bruce III Greene, Bruce W.	Groves, Billy Hahn, Patrick		Hail, konnie Harkleroad, Marion Hayes, Holden	Hebert, Hunter Helmey, Judy Herndon, Adam Hickey, Dave	Highsmith, layloe Hohnerlein, Glenn Holland Dicky	Holton, David Jaakkola, Juha Johnson, Jason	Johnson, Phillip Kellogg, Doug Kellogg, Michael Killoatrick. Scott	Köncul, Jöseph Lain Tode Lain Jr., Chris Lain, Chris Lain, Chris Land, S., Tiroy Lemack, William "Michael' Lewit, Ron

Joined	2020 2018 2019	2016 2016 2004	2019 2019 2020	1985 2020	2012 2013	2010	2003 1993 2014	2022	2021 2018	2001	2011 2011	1992	2009 2009	19/9 2021	2004 1975	1985 2016	2010 2017	2016 2020	2020 2011	2016 2009	$1993 \\ 2021$	2019 1982	1984	2018 2008 2013
Cell		912-303-9222 912-786-9021 912-663-6504	0/00-069-216	912-354-5121		912-352-4961	912-234-8846		912-927-4849		912-354-4001 012-658-4100	912-897-9465	912-898-2122	912-89/-6434	912-355-7091 912-352-3582	912-897-4187 803-257-1205				912-355-6615 912-897-4864		017_808_0647	7100-000-710	912-303-9733 404-710-3474
Home	843-645-6920	912-233-5737 912-354-7777				912-657-2547	912-964-0933 912-964-0933 912-944-3929	912-658-1970	912-964-0711				912-659-2663	912-663-7842	912-663-3020 912-233-4175	912-247-2200 803-502-8194			912-232-5561	912-897-7267 912-353-5232	912-964-9601	917-737-7711	77-767-716	912-354-1515
Primary	912-656-0785 912-509-9907 912-844-8503	912-313-0374 912-665-5808 912-547-8888 912-663-6504	912-687-4846 912-414-9415	912-695-1377 850-621-7125	912-272-2701 912-658-7255	4/8-258-41/8 912-657-2547 612-308-5104	912-656-5213 678-758-1949	912-658-1970 205-876-5224	912-328-0364 912-313-3347	912-272-3474 912-650-0890	912-412-8847 912-658-4100	912-313-0199	912-659-2663	912-663-7842 912-631-3457	912-663-3020 912-695-0198	912-247-2200 803-257-1205	912 - 312 - 5580 912 - 313 - 0805	912-657-9484 912-398-7180	912-658-3388 912-308-4622	912-660-0003 912-658-2525	912 - 441 - 4345 912 - 398 - 7499	912-313-4151 912-479-0667	912-897-3141	912-547-1515 912-547-1515 404-710-3474
State Zip		GA 31410 GA 31411 GA 31410 GA 31410	GA 31410 GA 31410 GA 31411			GA 3141-											GA 31405 GA 31405							GA 31400 GA 31406 GA 31410
City	Savannah Savannah Savannah	Savannah Savannah Savannah Savannah	Savannan Savannah Savannah	Savannah Savannah	Savannah Savannah	Savannan Savannah	Savannah Savannah Savannah	Savannah Pooler	Savannah Savannah	Savannah Savannah	Savannah	Savannah	,,,,,,	Savannah Savannah	Savannah Savannah	Savannah Savannah	0.00	SS	Savannah Savannah		v	Savannah	Savannah	Savannah Savannah Savannah
Mailing Address	29 Cornus Drive 28 Bryan Wood Circle 9820 Lehigh Ave.	95 15 Ferguson Avenue 44 Modena Island Drive 2827 River Dr 134 Sweet Bailey Cove	144 Hopecrest Avenue 4 Cozy Bluff Rd 6 Parsons Lane	27 Vista Point Drive 307 Woodbine Road	18 Dream Maker Circle 101 Bradley Point Road	3 Gale Break Circle	29 Bartow Point Dr 7 W/ Bluff Drive	268 B Bradley Point Road 123 Timherland Gan Road	103 Shoals Drive K2 PO Box 60697	PO Box 14393 360A Island Road	12 Gale Break Circle	35 Falligant Ave	118 Sycamore crossing	8 Pepper Bush Circle	707 Bradley Point Road PO Box 9087	230 Falligant Avenue 52 Sassafras Trail	5710 Ogeechee Rd Ste 200-265 144 Sea Palm Rd	PO Box 30696 33 Herons nest	204 Maria Road 311 Maupas Avenue	2910 River Drive. Unit 101F	124 Pelican Dr. 916 Moss Drive	1455 South Camden Cir. 6 Bradley Pines Dr	108 Country Club Drive	8 Wylly Island Drive 8 Wylly Island Drive 507 Pointe South Drive
Spouse	Morgan Carson Stephanie	Lori Allison Kim Leigh	Sage	Lyn Matt	Stefanie Christina	Kathryn	Cindy	Laura	Chelsea Kathrvn	Mandy	Stave		KOSe		Joann	Sharon Pam	Kari April	Rachel	Joanna Danielle	Emily	Christine Dawn	Deann	Voron	Lucy Becky
Name	Lewis, Sam Liipfert, Ben Love, Del	Lynah, Savage Lynes, James Lyons, Harold Martin, Ryan	Martin, Stewart Matthews Jr, Smith McCarthy Thomas	McCuen, William McCullogh-Hecht, Jordan	McCulloŭgh, Drew McIntosh, Jason	Mercer, Chris	Miller, Steve Mingledorff Toe	Moore, Ted Moselv-Brown, Conrad	Myers, Justin Myrick, Jim	Mýrick, Shelby IV O'Dell Bryan	O'Donovan, John	Orr, Timothy	Peeples Jr., Frank Pennington, Mitch	Phillips, John Phillips, Kent	Poppell, Scott Portman, Barnard	Powell, Carl Price. lim	Reardon, Walter Reddick, David	Rentiers, Joey Resler, Dirk	Rodenberg, Erich Rose. Kevin	Roybal, Raphael Ruffo, Robert	Rule, Ken Rvan. Sean	Ryan, TJ Sadowski, Garv	Sanders, Cindy	saurer, jairres Scarbrough, Frank Schmelter, RJ

Joined	2014 2016 2016 2016 2016 2016	2017 1994 2018 1987	2016 2016 2016 2019 2019	1992 2009 2017 2017 2019 2019 2019	1989 2010 2016 2016 2016 2019	2019 2013 2013 2013 2013 2013 2013 2013 2013
Cell	912-898-2356 912-897-9265 912-898-7818	912-898-9801 912-897-1181 912-898-0932	912-897-5337	912-898-9578	912-660-2027 912-897-9981 912-897-7908	912-354-7652 912-657-6692 912-557-5692 912-897-4443 912-898-8501 912-898-8501 912-257-3866
Home	912-236-1531	912-355-7055 912-313-5485	912-239-2370	912-232-2639 912-691-1664 912-965-8846 912-354-6464	912-898-9286 912-856-1047 912-964-2000	912-964-0698 912-443-0757 843-288-0101 912-354-4552 912-354-1515 912-532-1815 912-598-9007
Primary	912-213-2319 912-213-2318 912-663-0118 912-414-7037 912-414-7037	912-656-2960 912-484-3510 912-604-2041 912-655-0656 912-313-5485	912-657-2082 912-658-8261 912-414-5704 678-859-5735	912-661-1600 404-14-0545 912-675-3301 912-507-5661 912-507-5661 912-552-0418 912-510-1703 912-210-1703	912-660-2027 912-660-7788 912-856-1047 912-856-1047 912-3144-8268 912-3144-8202 912-3144-8202 912-3144-8202	912-657-6692 912-657-6692 912-657-692 912-247-7004 912-267-8368 912-257-3597 912-2572-3597 912-2572-365 912-2572-365 912-346-3733 912-346-3733
e Zip	31406 31410 31410 31410 31324 31410	31410 31410 31410 31322 31410	31410 31410 31410 31406 30474	31410 31410 31410 31410 31328 31310 31410 31411 31410	31410 31410 31410 31410 30467 31410 31322 31322	31410 31410 31410 31410 314010 314010 314110 314110 314110 314110
State		56666	6666666	666666666666666666666666666666666666666	666666666666666	000000000000000000000000000000000000000
City	010101012010	savannan Savannah Savannah Pooler Savannah	Savannah Savannah Savannah Savannah Vidalia	Savannah Savannah Savannah Tybee Island Savannah Savannah Savannah	Savannah Savannah Savannah Sylvania Sylvania Sylvania Savannah Pooler	Zavannah Thundenah Savannah Savannah Savannah Savannah Savannah Savannah Savannah Savannah Savannah
Mailing Address	125 Radick Drive 406 Wilmington Island Road 4 Sedgebank Road 1010 Juanita St 545 Waterways parkway south 10 Bradley Prines	114 Vickery Lane 10 Longfield Court 49 Penrose Drive 3704 Wrondlawn Dr F	40 Tidewater Way 114 Hightide Lane 8 Longlield CL 8534 Heatherwood Dr 117 Ridgewood Court	129 Periose Drive 5 Wild Thistle Ln 10 S Millward Rd. 1018 Charlene Street 222 Catalina Drive 1107 Cheryl Street 112 Dombev Rd.	115 Falligant Avenue 4 Bradley Pines Drive 134 Grays Creek Dr 209 Schooner Driver PO Box 284 138 Vickery Lane 307 Soroma Drive	<ul> <li>2604 Dogwood Avenue #3</li> <li>2604 Dogwood Avenue #3</li> <li>113 FalligartAvenue</li> <li>244 Bradley Creek Dr</li> <li>106 Millward Court</li> <li>477 Beaulieu Ave</li> <li>20 Marsh Harbor Dr North</li> <li>5 Sandy Point Rd.</li> <li>212 Bradley Creek Drive</li> <li>6 Netherclift Way</li> <li>1117 Wilmington Island Road</li> <li>5 Clayton St.</li> </ul>
Spouse	Elizabeth Katy Kelly Stacie Bethany	Stephanie Emma Linda	Suzanne Kelly Georgia Kylie	Tonya Leslie Susan Erin Erica	Cecilia Micah Kenlea Connie	Ruth Brianna Diane Bliss Kate Catherine Jennifer Becca
Name	Schubert, Gary Schubert, Michael Schubert, William Schubert, Steve Shantz, Chris Shantz, Chris	Silverman, Sean Simons, Michael Simon, Bill Singleton, Jason Sloan Mike	Smallwork Smallwork Matt Smiley, Charlie Smith, K. Michael South, Harry Spivey, Casey	StrockJand, Stan Strocp, Scott D Sweeney, Michael Thompson, Stephen Thurlow, Austin Timmons I, Jackson Tootle I, Jr., Jackson Tootle I, Jr., Jackson	Turner, Johń Luner, Mark Valbuena, David Wall, Ben Wammock, Gary Wammock, Kim Waters, Emerson Waters, Emerson	Watters, Jougg Weil, William Welch III, O.C. Wesley, Rick West, Alan Wilson, Michael Woods, George Woodward, Wallace Wright, Chris Yearout, Oshua Zeigler, Drew



Hal Lyons

2827 River Drive • Thunderbolt, Georgia 31404







Boat Name	Make	Length	<b>Areas Fished</b>	Name
Reel Grace	Carolina Classic	35	ABC	Adams, David
	Mako	19.5'	_	Aeger, Brian
	Sportsman	23	В	Albert, Matt
	Sportsman	24	AB	Ambos, Drew
				Andrews, Preston
River Rat	Mako	21	IAB	Austin, Jim
Easy Rider	Grady White	21	IA	Austin, Lawrence
Rolling Stone	Grady White	22	A	Bacon, Peyton III
Blue Gill	Contender	23	IABC	Bailey, Stephen
Comp Time	Pathfinder	26	IA	Ball, Jason
			A	Barksdale, Ben
Public School	Contender	36	IABC	Bazemore, Brent
Pirate's Republic	Sea Hunt	23	I-A	Beasley, John
	Boston Whaler	15	_	Bennett, Julius H
Side Piece	Scout/Hewes	20/28	IABC	Bentley, Zack
	Sea Hunter	45	IABC	Boaen, Shawn
Lowcountry Boil/Hall Pass	Maverick/Seacraft	18/23	_	Bowers, Willie
Marcus B	Carolina Skiff	23		Boyd, Frank
ad-e-line	Sea Pro	21	IA	Bradley, Bill
Little Birds	Andros	22	IA	Bremer, Jay
Pole Position	Pathfinder	20	CI	Bremer, Thomas
Knot On Call	Key West	21	_	Brigdon, Dr Hunter
			IABC	Brinson, Garrett
			AB	Broderick, Katie
Out Numbered III				Broderick, Kevin
The Cure	Contender	23		Brown, Robert
Live Wire	Bluewater	23	IABC	Bry ant, Jason
Eight Lady's	Cabo	40	IABC	Bryant, Walter
Sea Breeze	Wahoo	18	Ρ	Buck, Fred

Boat Name	Make	Length	<b>Areas Fished</b>	Name
				Buck, Scott
	Acquasport	25	A	Burriss, Mac
Late Fees	Contender	36		Butler, Ross
	Regulator	23	IABC	Calvert, Roger D
Gimoozabii	Regulator	32	IABC	Campbell, Whit
Sic Em	Sea Hunt	21	IA	Capallo, Dave Jr.
				Carr, Cindy
Louielicious	Seacraft	20	I-A	Carter, Joel
Hatta Dream	Hattaras	41	С	Christiansen, Kyle
Ροςο Loco	Boston Whaler	24	ABCI	Cohn, Jerry
	Seacraft	23	IA	Cook, Chris
Fishability	Boston Whaler	23	IABC	Coomer, Richard
Satch	Pathfinder	22	IA	Coomer, Stephen
	BlueWater	25.5	A-B-C-I	Costner, Tim
Cotton Picker	Ricky Scarbrough	58	IABC	Cowan, Wynn
Slam Piece	Mako	25	AB	Crecy, Riley
Top Shelf	Yellowfin	34	С	Crider, Jason
				Curry, John
				Dail, Jay
	Grady White	22	IA	Daly, James
	Pro Line	21	_	DeMell, Mike
				Demere, Houstoun
				Dewberry, Jimmy
Ship of Fools	Sea Hunt	21	IA	DiTommaso, Ed
Bohica	Pro Line	23	IAB	Dodd, Michael
				Doman, Clint
Fly By Night	Sea Hunt	24	IABC	Dorsey, Alex
Last Call	Sea Hunt	24	IABC	Dorsey, Dennis
	Mako	17	BI	Dorsey, Jason
	Pathfinder	22	_	Downs, Vann

Boat Name	Make	Length	<b>Areas Fished</b>	Name
Big Boat	Sea Hunt	22	IA	Duggan, Sean
Wheeze-n-Sneeze	Boston Whaler	17	_	Eades, Jack R.
Sanford and Son	Yellowfin	24	ABC	Elliott, Madison
Reel Tight	Fountain SFC	33	IABC	Estvander, Michael
Sure Strike	Sea Hunt	22	IA	Eurek, Duane
One Drop	Carolina Skiff	16	_	Evans, Robert
				Ezelle, Stephen
	Carolina Classic	28	IABC	Fabrizio, Steve
	Pathfinder		_	Ferrelle, Chas
				Flathman, Jonathon
Sanshi	Tiara	31	IABC	Fleming, Michael
Runnin Late	Sea Pro	21	IAB	Friedenberg, Ricky S.
				Garrett, Thomas Chris
	Seacraft	23	IA	Geriner Jr., Richard
	Cobia	32	ABC	Goldberg, Ben
Eer	Pathfinder	22	۲I	Goldberg, Jeff
Another Fool	Pioneer	22	Ρ	Greene Jr, Bruce
Reel Fool	Edgewater		ABC	Greene, Bruce III
Fish 'N' Fool	Regulator	32	IABC	Greene, Bruce W.
Buck Rad	Maverick	18	IC	Greene, Conrad
			_	Griffin III, Carl
Hold Fast	Release	26	AC	Groves, Billy
			IC	Hahn, Patrick
Wilfish	Pathfinder	22	_	Hale, Nicholas
No Bueno	Cobia	21	ΡI	Hale, Robert
Haleraiser II	Aquasport	22	Ч	Hale, Tim
Hall Pass	Bluewater	21	_	Hall, Jason
Hall Duty	Aquasport	20	_	Hall, Ronnie
Reel Diamonds	Key West	20	_	Harkleroad, Marion
				Hayes, Holden

Boat Name	Make	Length	<b>Areas Fished</b>	Name
Miss Judy Too	Customs	31	IABC	Helmey, Judy
	Pathfinder	19	_	Herndon, Adam
Getthenet	Sea Hunt	20	_	Hickey, Dave
			_	Hohnerlein, Glenn
	Cape Horn	22	A-B-C	Holland, Ricky
	Pioneer	22	IA	Holton, David
Sea Lion	Sea Hunt	23	A	Jaakkola, Juha
Carolina Max	Sea Hunt	22	_	Johnson, Jason
A Teachers Yacht	Sea Boss	19	_	Johnson, Leigh Anne
				Johnson, Phillip
Big Skrimpin	Pathfinder	17	١A	Kellogg, Doug
			_	Kellogg, Michael
Veronica	Regulator	26	IABC	Kilpatrick, Scott
				Koncul, Joseph
	Contender	21	C	Krull, Todd
				Lain Jr., Chris
	Mako	17		Lain, Chris
	Sportsman	25	IABC	Lamb Sr., Troy
Alli-Kat III	Sea Hunter	32	IABC	Lemack, William "Michael"
	Young	23	IABC	Levit, Ron
	Avenger	23	ABC	Lewis, Sam
Row Boat	Carolina Skiff	17	IC	Liipfert, Ben
Muddy Feet	Sea Ox	21	AI	Love, Del
Ocean Lynah	Sea Hunt	20	_	Lynah, Savage
	Contender	25	IA	Lynes, James
No Lyon	Scout	22	IABC	Lyons, Harold
Thunder Struck	Sea Hunt	22	IABC	Martin, Ryan
Midnight Rider	Sea Hunt	27	BC	Matthews Jr, Smith
				McCarthy, Thomas
Technique	Grady White	22	IAB	McCuen, William

Boat Name	Make	Length	<b>Areas Fished</b>	Name
Lunch Money	Pathfinder	22	IA	McCullogh-Hecht, Jordan
Spare Room	Hell's Bay	17	IA	McCullough, Drew
McDaddy	Key West	18	IA	McIntosh, Jason
Full Circle	Sportsman	20	_	Mcknight, Myles
Keeper	Contender	27	С	Mercer, Chris
My Way	Pathfinder	23	IABC	Middleton, John
Miller Time	Boston Whaler	20.5	_	Miller, Steve
Heat Driven	Jupiter	34	BC	Mingledorff, Joe
	Sea Hunt	21	A	Moore, Ted
			IC	Mosely-Brown, Conrad
Whiskey Mistress	Sea Craft	20	IA	My ers, Justin
Wake up Call	Viking	60	C	Myrick, Jim
Money Shot	Sea Craft	23	IABC	Myrick, Shelby IV
Cracker Life	Sea Craft	23	IAB	O'Dell, Bryan
Storm Warning	Mako	20	IABC	O'Donovan, John
Gray Matter	Intrepid	30	IABC	Orr, Timothy
				Peeples Jr., Frank
			ABC	Pennington, Mitch
Bad Habit	Maverick	21	IABC	Phillips, John
				Phillips, Kent
Haulin "S"	Regulator	23	IABC	Poppell, Scott
Madam P	Hatteras	41		Portman, Barnard
Rusty Hooks	Bertram	35	BC	Powell, Carl
Day Streamin	Key West	23	IAB	Price, Jim
	Grady White	20	IA	Reardon, Walter
Scales & Tails	Pathfinder	20	IABC	Reddick, David
Bird Dawg	Carolina Skiff	16	IABC	Rentiers, Joey
	Contender	21	IABC	Resler, Dirk
	Sea Pro	21	IABC	Rodenberg, Erich
Tele-Caster	Pioneer	18.5	_	Rose, Kevin

Boat Name	Make	Length	<b>Areas Fished</b>	Name
Reposado	Grady White	33	IC	Roybal, Raphael
Long Run	Regulator	26	IABC	Ruffo, Robert
Dunnit Agin	Trojan	32	IABC	Rule, Ken
Slinging Tail	Pathfinder	20	_	Ryan, Sean
			_	Ryan, TJ
Flotsam	Ranger	24	_	Sadowski, Gary
Kris-Jo	Boston Whaler	17		Sanders, Cindy
Rock Bottom	Cape Horn	24	A-B-C-I	Sather, James
Wide Open	Contender	25	IABC	Scarbrough, Frank
No Frustrations	Proline	23	IABC	Schmelter, RJ
				Schubert, Gary
Cast'n Iron	Blackfin Express	30	IABC	Schubert, Michael
CastNiron	Blackfin Express	30	IABC	Schubert, William
Wreckless Time	Sea Hunt	21	_	Scott, Steve
Twinning	Key West	18	_	Shantz, Chris
	Regulator	26	IC	Sheffield, Jim
			IC	Silveman, Sean
	Boston Whaler	18		Simmons, Michael
Big Emma	Hatteras	41	ABC	Simon, Bill
Change Order				Singleton, Jason
Numbers Only	Grady White	24	IABC	Sloan, Mike
	Pioneer	22	IC	Smallwood, Matt
Knot A Problem	Viking	43	A-B-C-I	Smiley, Charlie
Reel Deal	Sea Chaser	22	_	Smith, K. Michael
				South, Harry
War Wolfe	Viking	52	ABC	Spivey, Casey
MoJito	Viking	64	IC	Strickland, Stan
Red Rider	Pathfinder	22	IABC	Stroop, Scott D
Dances w/ Fish	Carolina Skiff	21	_	Sweeney, Michael
KRAKE N-OON	Release	30	ABC	Thompson, Trey

Boat Name	Make	Length	<b>Areas Fished</b>	Name
	Hewes	16	_	Thurlow, Austin
	Pathfinder	18	_	Timmons Jr., Jackson
				Tootle Jr., Lynn
Malamar	Craig Blackwell	45	BC	Tumer, John
Sea Mont	Bertram	43	IABC	Tumer, Mark
Double Down	Sea Quest	24.5	AB	Valbuena, David
	Saltmarsh	17	_	Vaughn, Turner
Trash Man	Weaver	58	ABC	Wall, Ben
				Wammock, Gary
Miss Kimberly	Boston Whaler	18	ABCI	Wammock, Kim
				Waters, Emerson
				Watson, Bill
Kry pontonite	Cape Hom	25	ABC	Watters, Doug
			IABC	Weil, William
South Paw	Sea Craft	20	_	Weimar, Brian
Lonesome Dove VI	Hatteras	65	ABC	Welch III, O.C.
New Brooms	Shearwater	24	IA	Wesley, Rick
Angela Moiring	Boston Whaler	27	IA	West, Alan
	McKee	18	IA	Wilson, Michael
			_	Woods, George
Splitshot II				Woodward, Wallace
	Maverick	16	IA	Yearout, Joshua
Reel Dill	Regulator	24	IABC	Zeigler, Drew









DEERE

0

# Experience the Dobbs Difference

Deliver with exceptional performance with John Deere compact construction equipment including compact track loaders, excavators, wheel loaders, & skid steers. Experience the difference that Dobbs Equipment offers with premier industry support and the latest solutions across all customer segments.

> YOUR GEORGIA JOHN DEERE EQUIPMENT DEALER

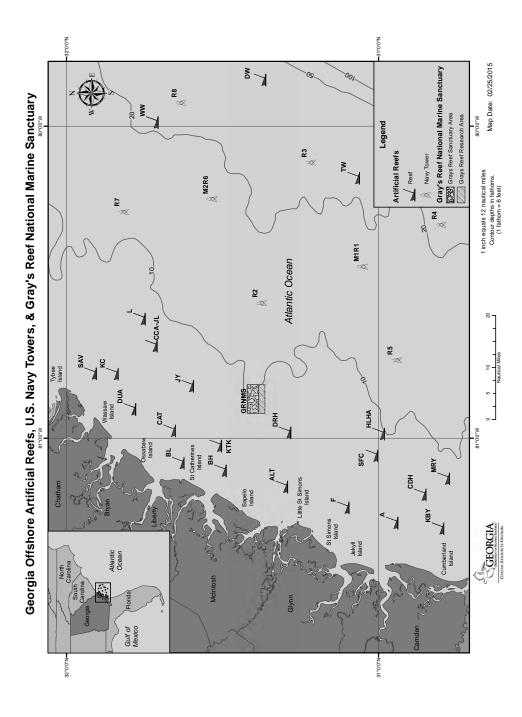


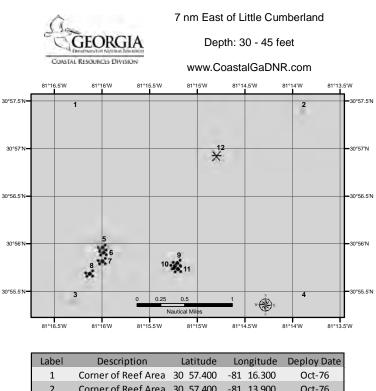
**Reef Info** 



# $P E C \tilde{A} F A R M S$

**Reef Info** 






### **Georgia Offshore Artificial Reef A**

Label	Description	Latitud	e Longitude	Deploy Date
1	Corner of Reef Area	30 57.40	0 -81 16.300	Oct-76
2	Corner of Reef Area	30 57.40	0 -81 13.900	Oct-76
3	Corner of Reef Area	30 55.40	0 -81 16.300	Oct-76
4	Corner of Reef Area	30 55.40	0 -81 13.900	Oct-76
5	Wharf Rubble	30 55.96	4 -81 15.998	Jun-86
6	Wharf Rubble	30 55.91	.0 -81 15.987	Jun-86
7	Wharf Rubble	30 55.81	.7 -81 15.999	Jul-91
8	Wharf Rubble	30 55.68	6 -81 16.130	Jul-91
9	Wharf Rubble	30 55.79	-81 15.212	Oct-03
10	Wharf Rubble	30 55.76	7 -81 15.237	Oct-03
11	Wharf Rubble	30 55.73	5 -81 15.205	Oct-03
12	Concrete Poles	30 56.92	2 -81 14.795	Jul-10

### 6 nm East of Little St Simons GEORG Depth: 30 - 40 feet COASTAL RESOURCES DIVISION www.CoastalGaDNR.com 81°9.5'W 81°9'W 81°8.5'W 81°8'W 81°7.5'W 81°7'W 2 1 9 31°18.5'N -31°18.5'N 18 12 19 8 11 20 13 31°18'N -31°18'N 31°17.5'N -31°17.5'N 21 31°17'N -31°17'N 3 0.25 0.5 Nautical Miles 31°16.5'N -31°16.5'N 81°9'W 81°8'W 81°7'W 81°9.5'W 81°8.5'W 81°7.5'W Label Description Latitude Longitude **Deploy Date** 1 Corner of Reef Area 31 18.600 -81 09.400 Feb-90 2 Corner of Reef Area 31 18.600 -81 07.000 Feb-90 3 Corner of Reef Area 31 16.600 -81 09.400 Feb-90 4 Corner of Reef Area 31 16.600 -81 07.000 Feb-90 5 Bridge Rubble 31 18.542 -81 09.195 May-90 Bridge Rubble 31 18.486 6 -81 09.159 Sep-91 7 40' Boat "Mary Lou" -81 09.180 31 18.422 Jan-92 31 18.210 8 Pallet Balls -81 08.120 Apr-98 9 Pallet Balls 31 18.467 -81 07.623 Apr-98 10 Pallet Balls 31 18.418 -81 09.132 Apr-98 11 Pallet Balls 31 18.206 -81 09.173 Apr-98 12 Pallet Balls 31 18.396 -81 08.959 Apr-98 31 18.020 13 Pallet Balls -81 09.010 Mar-03 14 Bridge Rubble 31 17.750 -81 08.612 Dec-03 15 Bridge Rubble 31 17.830 -81 08.567 Jan-04 Bridge Rubble 16 31 17.954 -81 08.532 Feb-04 Bridge Rubble 17 31 17.898 -81 08.777 Mar-04 18 100' Barge "LLM" 31 18.439 -81 07.430 Jul-04 100' Barge 19 31 18.315 -81 07.934 Jul-04 110' Barge "TIC" 20 31 18.186 -81 07.893 Mar-09 21 110' Barge 31 17.173 -81 07.552 Jun-13


### Georgia Offshore Artificial Reef ALT

# Georgia Offshore Artificial Reef BH



Label	Description	Latitude	Longitude	Deploy Date
1	Center of Reef	31 30.400	-81 06.285	May-01
2	Concrete Tetrahedrons	31 30.421	-81 06.255	Aug-01
3	Concrete Tetrahedrons	31 30.383	-81 06.274	Aug-01
4	Concrete Tetrahedrons	31 30.413	-81 06.333	Aug-01
5	Concrete Tetrahedrons	31 30.446	-81 06.290	Aug-01

# Georgia Offshore Artificial Reef BL



81	°6.5'W	

Label	Description	Latitude	Longitude	Deploy Date
1	Center of Reef Area	31 38.521	-81 04.793	May-01
2	Concrete Tetrahedrons	31 38.547	-81 04.746	Aug-01
3	Concrete Tetrahedrons	31 38.503	-81 04.732	Aug-01
4	Concrete Tetrahedrons	31 38.471	-81 04.749	Aug-01
5	Concrete Tetrahedrons	31 38.472	-81 04.828	Aug-01
6	Barge Wreckage	31 38.536	-81 04.885	Unknown

### **Georgia Offshore Artificial Reef BSF**

(New Artificial Reef east of Tybee Beach funded by Savannah Sport Fishing Club - 2017)


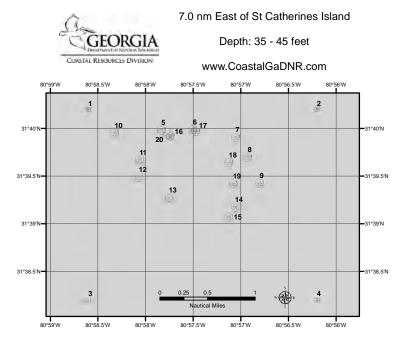


Figure 1. Map of BSF reef site, 400 yards in diameter, indicates the August 14<sup>th</sup>, 2017 locations of concrete materials deployed in the northeast quadrant of the reef.

F Beach Reef C	oordinates				
meter & Center	Coordinates				
31°54.187'N	80°50.070'W				
31°54.086'N	80°49.956'W				
31°53.987'N	80°50.076'W				
31°54.090'N	80°50.189'W				
31°54.089'N	80°50.073'W				
Materials Deple	oy in the North -				
East Quadrant of Reef: August 14th, 2017Area 131°54.101'N80°50.048'W					
31°54.101'N	80°50.048'W				
31°54.114'N	80°50.046'W				
31°54.123'N	80°50.040'W				
31°54.132'N	80°50.041'W				
31°54.135'N	80°50.027'W				
31°54.147'N	80°50.016'W				
31°54.163'N	80°50.015'W				
31°54.165'N	80°50.020'W				
31°54.170'N	80°50.004'W				
31°54.181'N	80°50.013'W				
	meter & Center 31°54.187'N 31°54.086'N 31°53.987'N 31°54.090'N 31°54.089'N Materials Depledrant of Reef: A 31°54.101'N 31°54.114'N 31°54.123'N 31°54.132'N 31°54.135'N 31°54.163'N 31°54.165'N 31°54.170'N				


### Table 1. BSF Reef GPS Coordinates

# **Georgia Offshore Artificial Reef CAT**



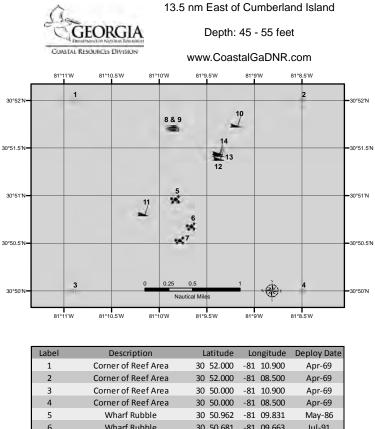
Label	Description	Latitude	Longitude	Deploy Date
1	Corner of Reef Area	31 40.200	-80 58.600	Feb-90
2	Corner of Reef Area	31 40.200	-80 56.200	Feb-90
3	Corner of Reef Area	31 38.200	-80 58.600	Feb-90
4	Corner of Reef Area	31 38.200	-80 56.200	Feb-90
5	Pallet Balls	31 39.983	-80 57.835	Aug-95
6	Pallet Balls	31 39.990	-80 57.504	Aug-95
7	Pallet Balls	31 39.909	-80 57.056	Aug-95
8	Pallet Balls	31 39.700	-80 56.928	Aug-95
9	Pallet Balls	31 39.425	-80 56.803	Aug-95
10	Concrete Culverts	31 39.951	-80 58.325	Aug-95
11	Concrete Culverts	31 39.671	-80 58.063	Aug-95
12	Concrete Culverts	31 39.490	-80 58.070	Aug-95
13	Concrete Culverts	31 39.272	-80 57.755	Aug-95
14	Stevens Cone Units	31 39.175	-80 57.060	Feb-03
15	Stevens Cone Units	31 39.074	-80 57.127	Feb-03
16	Stevens Cone Units	31 39.920	-80 57.742	Feb-03
17	Stevens Cone Units	31 39.970	-80 57.475	Feb-03
18	Pallet Balls	31 39.642	-80 57.125	Apr-03
19	Pallet Balls	31 39.420	-80 57.082	Apr-03
20	Stevens Cone Units	31 39.934	-80 57.763	Mar-07

### Georgia Offshore Artificial Reef CCA-JL



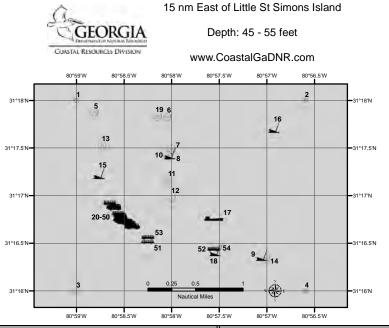
Label	Description	Latitude	Longitude	Deploy Date	Label	Description	Latitude	Longitude	Deploy Date
1	Corner of Reef Area	31 43.700	-80 42.300	May-91	19	Deck Barge	31 43.180	-80 41.166	Jul-03
2	Corner of Reef Area	31 43.700	-80 40.000	May-91	20	100' Tug "Devon"	31 43.361	-80 40.420	Feb-04
3	Corner of Reef Area	31 41.700	-80 42.300	May-91	21	Subway Car	31 42.746	-80 40.751	Dec-10
4	Corner of Reef Area	31 41.700	-80 40.000	May-91	22	Subway Car	31 42.654	-80 40.661	Dec-10
5	95' Barge	31 42.039	-80 41.241	Jan-92	23	Subway Car	31 42.745	-80 40.787	Dec-10
6	Bridge Supports	31 42.976	-80 41.112	Jun-92	24	Subway Car	31 42.632	-80 40.693	Dec-10
7	Bridge Supports	31 42.826	-80 41.246	Jun-92	25	Subway Car	31 42.768	-80 40.777	Dec-10
8	Bridge Supports	31 42.712	-80 41.089	Jun-92	26	Subway Car	31 42.784	-80 40.669	Dec-10
9	Bridge Supports	31 42.609	-80 41.269	Jun-92	27	Subway Car	31 42.655	-80 40.709	Dec-10
10	Bridge Supports	31 42.509	-80 41.110	Jun-92	28	Subway Car	31 42.658	-80 40.672	Dec-10
11	Bridge Supports	31 42.384	-80 41.267	Jun-92	29	Subway Car	31 42.646	-80 40.684	Dec-10
12	110' Barge "TM 1157"	31 42.039	-80 41.241	Jun-92	30	Subway Car	31 42.699	-80 40.673	Dec-10
13	85' Tug "Matt Turecamo"	31 43.200	-80 40.170	May-96	31	Subway Car	31 42.674	-80 40.685	Dec-10
14	130' Deck Barge	31 42.039	-80 42.052	Mar-01	32	Subway Car	31 42.666	-80 40.641	Dec-10
15	200' Barge	31 43.220	-80 40.638	Mar-01	33	Subway Car	31 42.617	-80 40.617	Dec-10
16	Concrete Culvert	31 41.986	-80 41.930	May-01	34	Subway Car	31 42.778	-80 40.760	Dec-10
17	Subway Cars	31 42.007	-80 40.006	Dec-02	35	Subway Car	31 42.646	-80 40.646	Dec-10
18	195' Barge	31 42.121	-80 40.142	Apr-03	36	Subway Car	31 42.731	-80 40.733	Dec-10

### **Georgia Offshore Artificial Reef CDH**



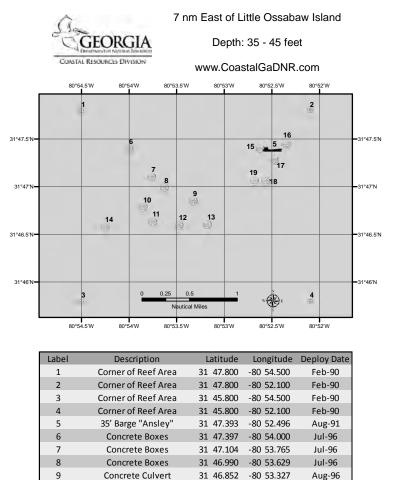
6 Wharf Rubble 30 50.681 -81 09.663 Jul-91 7 Wharf Rubble 30 50.531 -81 09.784 Jul-91 8 M-60 Battle Tanks 30 51.701 -81 09.846 Aug-95 9 M-60 Battle Tanks 30 51.714 -81 09.864 Aug-95 10 105' Tug "Euwin St. Phillips" 30 51.773 -81 09.197 Oct-04 11 Cargo Ship "Esparta" 30 50.845 -81 10.171 Dec-04 82' Trawler "Rachael' 30 51.424 -81 09.378 Jan-06 12 13 45' Sailboat 30 51.466 -81 09.382 Apr-07 14 55' Powerboat 30 51.483 -81 09.386 Apr-07

# Georgia Offshore Artificial Reef DRH



Label	Description	Latitud	le Lo	ngitude	Deploy Date	Label	Description	Latitude	Longitude	Deploy Date
1	Corner of Reef Area	31 18.0	00 -80	59.000	Jun-97	28	Subway Car	31 16.778	-80 58.534	4 Jul-09
2	Corner of Reef Area	31 18.0	00 -80	56.600	Jun-97	29	Subway Car	31 16.750	-80 58.546	5 Jul-09
3	Corner of Reef Area	31 16.0	00 -80	59.000	Jun-97	30	Subway Car	31 16.745	-80 58.53	1 Jul-09
4	Corner of Reef Area	31 16.0	00 -80	56.600	Jun-97	31	Subway Car	31 16.754	-80 58.52	2 Jul-09
5	Pallet Balls	31 17.8	58 -80	58.815	May-98	32	Subway Car	31 16.734	-80 58.52	1 Jul-09
6	Pallet Balls	31 17.8	22 -80	58.049	Dec-99	33	Subway Car	31 16.743	-80 58.50	5 Jul-09
7	Pallet Balls	31 17.4	37 -80	58.001	Mar-00	34	Subway Car	31 16.737	-80 58.500	5 Jul-09
8	65' R/V "Zapala"	31 17.4	11 -80	58.021	Oct-00	35	Subway Car	31 16.732	-80 58.504	4 Jul-09
9	85' Tug "Rio Caroni"	31 16.3	70 -80	57.058	Oct-00	36	Subway Car	31 16.727	-80 58.508	3 Jul-09
10	Pallet Balls	31 17.4	22 -80	58.043	Nov-00	37	Subway Car	31 16.725	-80 58.48	9 Jul-09
11	Pallet Balls	31 17.1	57 -80	58.038	Nov-00	38	Subway Car	31 16.737	-80 58.486	5 Jul-09
12	Pallet Balls	31 16.9	79 -80	58.003	Nov-00	39	Subway Car	31 16.737	-80 58.482	2 Jul-09
13	Pallet Balls	31 17.5	22 -80	58.733	Nov-00	40	Subway Car	31 16.735	-80 58.48	1 Jul-09
14	Pallet Balls	31 16.3	11 -80	57.014	Nov-00	41	Subway Car	31 16.735	-80 58.473	3 Jul-09
15	Wreck "John Bird"	31 17.2	32 -80	58.765	Unknown	42	Subway Car	31 16.731	-80 58.47	5 Jul-09
16	110' Tug "Vincent Turecamo"	31 17.7	L7 -80	56.928	Apr-04	43	Subway Car	31 16.730	-80 58.469	Jul-09
17	80' Barge "Sapelo II"	31 16.7	54 -80	57.558	Jun-06	44	Subway Car	31 16.717	-80 58.456	5 Jul-09
18	140' Vessel "Oriental Trader"	31 16.4	21 -80	57.547	Sep-06	45	Subway Car	31 16.714	-80 58.448	3 Jul-09
19	Stevens Cone Units	31 17.8	29 -80	58.149	Dec-06	46	Subway Car	31 16.708	-80 58.439	Jul-09
20	Subway Car	31 16.9	23 -80	58.647	Jul-09	47	Subway Car	31 16.679	-80 58.429	Jul-09
21	Subway Car	31 16.8	31 -80	58.619	Jul-09	48	Subway Car	31 16.685	-80 58.409	Jul-09
22	Subway Car	31 16.8	38 -80	58.604	Jul-09	49	Subway Car	31 16.673	-80 58.412	2 Jul-09
23	Subway Car	31 16.8	91 -80	58.597	Jul-09	50	Subway Car	31 16.672	-80 58.396	5 Jul-09
24	Subway Car	31 16.8	59 -80	58.595	Jul-09	51	Subway Car	31 16.509	-80 58.250	Jul-09
25	Subway Car	31 16.8	15 -80	58.562	Jul-09	52	Subway Car	31 16.435	-80 57.55	5 Jul-09
26	Subway Car	31 16.7	98 - 80	58.540	Jul-09	53	Subway Car	31 16.563	-80 58.249	9 Jul-09
27	Subway Car	31 16.7	90 -80	58.544	Jul-09	54	Pallet Balls	31 16.460	-80 57.520	0 Oct-12

# **Georgia Offshore Artificial Reef DUA**



Updated 01/28/2015

Aug-96

Aug-96

Sep-96

Sep-96

Sep-96

Feb-98

Feb-98

Jun-02

Mar-04

Dec-06

31 46.785

31 46.633

31 46.597

31 46.606

31 46.580

31 47.399

31 47.442

31 47.282

31 47.058

31 47.057

-80 53.850

-80 53.753

-80 53.475

-80 53.178

-80 54.250

-80 52.626

-80 52.354

-80 52.477

-80 52.564

-80 52.683

10

11

12

13

14

15

16

17

18

19

Concrete Culvert

Concrete Culvert

Concrete Culvert

Concrete Culvert

Concrete Culvert

Pallet Balls

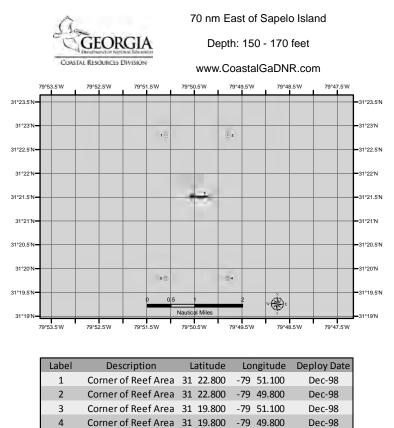
Pallet Balls

Concrete Culvert

**Stevens Cone Units** 

**Stevens Cone Units** 

## **Georgia Offshore Artificial Reef DW**



31 21.525

-79 50.403

Jun-98

5

300' Dump Scow

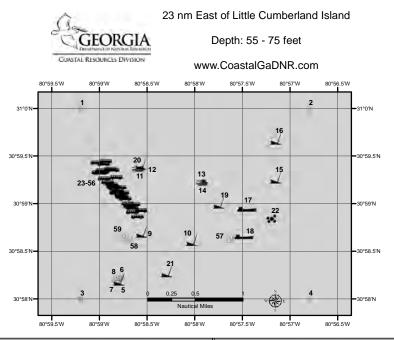
### 9 nm East of Jekyll Island Depth: 35 - 45 feet GEOR COASTAL RESOURCES DIVISION www.CoastalGaDNR.com 81°13.5'W 81°13'W 81°12'W 81°11.5'W 81°11'W 81°12.5'W 81°10.5'W 1 2 31°6.5'N -31°6.5'N 12 7 31°6'N -31°6'N 5 💼 . 4 =6 10 15 11 13 16 9 31°5.5'N 31°5.5'N 31°5'N -31°5'N 3 ⊕ 4 0.25 0.5 • Nautical Miles 81°13'W 81°12.5'W 81°12'W 81°11'W 81°10.5'W 81°13.5'W 81°11.5'W

Label	Description	Latitude	Longitude	Deploy Date
1	Corner of Reef Area	31 06.800	-81 13.400	Jun-71
2	Corner of Reef Area	31 06.800	-81 10.500	Jun-71
3	Corner of Reef Area	31 04.800	-81 13.400	Jun-71
4	Corner of Reef Area	31 04.800	-81 10.500	Jun-71
5	55' Landing Craft	31 05.926	-81 12.483	Mar-87
6	55' Landing Craft	31 05.939	-81 12.255	Sep-87
7	Tire Units	31 05.990	-81 11.959	Feb-94
8	Pallet Balls	31 05.463	-81 12.286	May-98
9	Pallet Balls	31 05.445	-81 12.847	May-98
10	200' Barge "Recchi GLF"	31 05.794	-81 11.191	May-98
11	Concrete Rubble	31 05.470	-81 11.789	Jun-99
12	Concrete Rubble	31 06.281	-81 11.933	Aug-03
13	Concrete Rubble	31 05.508	-81 11.771	Sep-03
14	Concrete Rubble	31 05.481	-81 12.371	Nov-03
15	Concrete Rubble	31 05.523	-81 12.373	Dec-03
16	Concrete Rubble	31 05.493	-81 12.304	Dec-03

Updated 01/28/2015

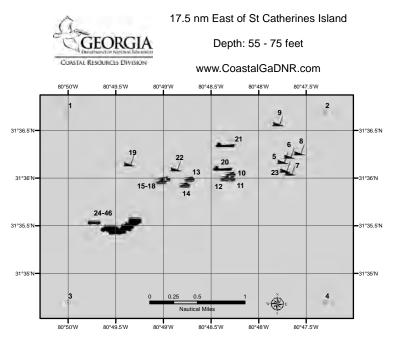
### Georgia Offshore Artificial Reef F

### **Georgia Offshore Artificial Reef HLHA**



Label	Description	Latitude	Longitude	Deploy Date	Label	Description	Latitude	Longitude	Deploy Date
1	Corner of Reef Area	31 00.000	-80 59.200	Jun-71	31	Subway Cars	30 58.954	-80 58.655	Nov-08
2	Corner of Reef Area	31 00.000	-80 56.800	Jun-71	32	Subway Cars	30 59.048	-80 58.730	Nov-08
3	Corner of Reef Area	30 58.000	-80 59.200	Jun-71	33	Subway Cars	30 59.075	-80 58.759	Nov-08
4	Corner of Reef Area	30 58.000	-80 56.800	Jun-71	34	Subway Cars	30 59.114	-80 58.802	Nov-08
5	100' Tug "Tampa"	30 58.198	-80 58.800	Jul-73	35	Subway Cars	30 59.165	-80 58.845	Nov-08
6	700 Tire Units	30 58.230	-80 58.787	Jan-74	36	Subway Cars	30 59.222	-80 58.911	Nov-08
7	700 Tire Units	30 58.192	-80 58.825	Jan-74	37	Subway Cars	30 59.262	-80 58.948	Nov-08
8	500 Tire Units	30 58.216	-80 58.809	Feb-74	38	Subway Cars	30 59.326	-80 59.015	Nov-08
9	447' Ship "Edwin Nettleton"	30 58.704	-80 58.562	May-75	39	Subway Cars	30 59.429	-80 59.027	Nov-08
10	103' Tug "Recife"	30 58.617	-80 58.034	Apr-86	40	Subway Cars	30 59.414	-80 58.956	Nov-08
11	M-60 Battle Tanks	30 59.361	-80 58.603	Aug-95	41	Subway Cars	30 59.350	-80 58.857	Nov-08
12	M-60 Battle Tanks	30 59.365	-80 58.583	Aug-95	42	Subway Cars	30 59.272	-80 58.821	Nov-08
13	M-60 Battle Tanks	30 59.224	-80 57.934	Aug-95	43	Subway Cars	30 59.168	-80 58.782	Nov-08
14	M-60 Battle Tanks	30 59.215	-80 57.923	Aug-95	44	Subway Cars	30 59.112	-80 58.753	Nov-08
15	110' Tug "Mac Tide 21"	30 59.269	-80 57.153	Oct-00	45	Subway Cars	30 58.973	-80 58.684	Nov-08
16	110' Tug "McAllister"	30 59.678	-80 57.153	Nov-03	46	Subway Cars	30 58.911	-80 58.653	Nov-08
17	190' Barge "MOBRO"	30 58.944	-80 57.452	Jun-02	47	Subway Cars	30 58.929	-80 58.562	Nov-08
18	190' Barge "MOBRO"	30 58.655	-80 57.483	Jun-02	48	Subway Cars	30 58.990	-80 58.636	Nov-08
19	152' Vessel "Bowstring"	30 59.005	-80 57.752	Nov-03	49	Subway Cars	30 59.089	-80 58.773	Nov-08
20	45' Sailboat "Grace"	30 59.414	-80 58.568	Aug-05	50	Subway Cars	30 59.137	-80 58.813	Nov-08
21	95' Tugboat "Kinsale"	30 58.284	-80 58.296	Aug-07	51	Subway Cars	30 59.178	-80 58.860	Nov-08
22	Concrete Rubble	30 58.846	-80 57.194	Aug-07	52	Subway Cars	30 59.331	-80 58.967	Nov-08
23	Subway Cars	30 58.865	-80 58.601	Nov-08	53	Subway Cars	30 59.179	-80 58.858	Nov-08
24	Subway Cars	30 58.998	-80 58.701	Nov-08	54	Subway Cars	30 59.175	-80 58.846	Nov-08
25	Subway Cars	30 59.070	-80 58.768	Nov-08	55	Subway Cars	30 59.163	-80 58.846	Nov-08
26	Subway Cars	30 59.114	-80 58.829	Nov-08	56	Subway Cars	30 59.347	-80 58.973	Nov-08
27	Subway Cars	30 59.200	-80 58.872	Nov-08	57	Stevens Cones	30 58.639	-80 57.642	Unknown
28	Subway Cars	30 59.320	-80 58.984	Nov-08	58	Stevens Cones	30 58.634	-80 58.698	Unknown
29	Subway Cars	30 59.442	-80 58.934	Nov-08	59	Stevens Cones	30 58.656	-80 58.766	Unknown
30	Subway Cars	30 59.362	-80 58.885	Nov-08				Update	d 01/28/2015

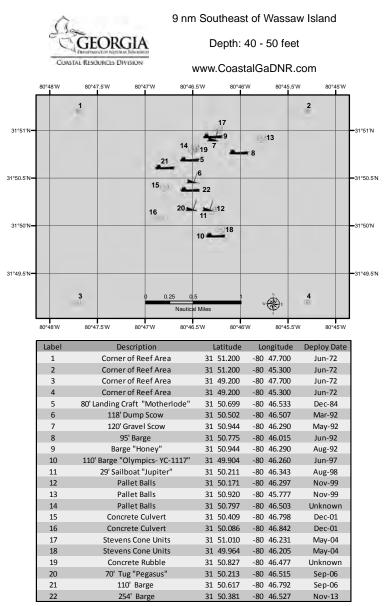
### **Georgia Offshore Artificial Reef JY**



Label	Description	Latitude	Longitude	Deploy Date	Label	Description	Latitude	Longitude	Deploy Date
1	Corner of Reef Area	31 36.700	-80 50.000	Jun-71	24	Subway Cars	31 35.566	-80 49.297	Dec-09
2	Corner of Reef Area	31 36.700	-80 47.300	Jun-71	25	Subway Cars	31 35.466	-80 49.574	Dec-09
3	Corner of Reef Area	31 34.700	-80 50.000	Jun-71	26	Subway Cars	31 35.459	-80 49.587	Dec-09
4	Corner of Reef Area	31 34.700	-80 47.300	Jun-71	27	Subway Cars	31 35.469	-80 49.528	Dec-09
5	442' "SS Addie Bagley Daniels" (main)	31 36.207	-80 47.750	Jul-75	28	Subway Cars	31 35.486	-80 49.379	Dec-09
6	442' "SS Addie Bagley Daniels" (stern)	31 36.260	-80 47.680	Jul-75	29	Subway Cars	31 35.462	-80 49.542	Dec-09
7	99' Tug "El Mira"	31 36.082	-80 47.673	Feb-80	30	Subway Cars	31 35.473	-80 49.545	Dec-09
8	65' Ferry "Janet"	31 36.298	-80 47.575	Jun-87	31	Subway Cars	31 35.439	-80 49.474	Dec-09
9	185' Buoy Tender "Sagebrush"	31 36.600	-80 47.800	Jun-89	32	Subway Cars	31 35.486	-80 49.558	Dec-09
10	M-60 Battle Tanks	31 36.036	-80 48.295	Aug-95	33	Subway Cars	31 35.460	-80 49.589	Dec-09
11	M-60 Battle Tanks	31 35.990	-80 48.300	Aug-95	34	Subway Cars	31 35.462	-80 49.546	Dec-09
12	M-60 Battle Tanks	31 35.993	-80 48.352	Aug-95	35	Subway Cars	31 35.438	-80 49.497	Dec-09
13	M-60 Battle Tanks	31 35.987	-80 48.728	Aug-95	36	Subway Cars	31 35.469	-80 49.534	Dec-09
14	M-60 Battle Tanks	31 35.924	-80 48.777	Aug-95	37	Subway Cars	31 35.456	-80 49.525	Dec-09
15	M-60 Battle Tanks	31 35.989	-80 48.982	Aug-95	38	Subway Cars	31 35.447	-80 49.523	Dec-09
16	M-60 Battle Tanks	31 35.987	-80 48.996	Aug-95	39	Subway Cars	31 35.428	-80 49.505	Dec-09
17	M-60 Battle Tanks	31 35.978	-80 49.026	Aug-95	40	Subway Cars	31 35.464	-80 49.394	Dec-09
18	M-60 Battle Tanks	31 35.962	-80 49.027	Aug-95	41	Subway Cars	31 35.497	-80 49.374	Dec-09
19	110' Tug "Rio Apon"	31 36.180	-80 49.364	Oct-00	42	Subway Cars	31 35.520	-80 49.334	Dec-09
20	195' Barge	31 36.103	-80 48.378	Aug-02	43	Subway Cars	31 35.437	-80 49.453	Dec-09
21	115' Landing Craft	31 36.350	-80 48.350	Jul-04	44	Subway Cars	31 35.544	-80 49.300	Dec-09
22	97' Tug "Margaret Turecamo"	31 36.128	-80 48.871	Jan-07	45	Subway Cars	31 35.544	-80 49.296	Dec-09
23	65' Vessel "Jane Yarn"	31 36.114	-80 47.725	Aug-07	46	Subway Cars	31 35.535	-80 49.726	Dec-09

### 8 nm East of Cumberland Island *iEORC* Depth: 35 - 45 feet COASTAL RESOURCES DIVISION www.CoastalGaDNR.com 81°17.5'W 81°16'W 81°15.5'W 81°15'W 81°17'W 81°16.5'W 2 1 30°48.5'N -30°48.5'N 30°48'N -30°48'N 20 15 30°47.5'N -30°47.5'N 21 30°47'N -30°47'N 3 0.5 Nautical Mile -30°46.5'N 30°46.5'N 81°17.5'W 81°16'W 81°17'W 81°16.5'W 81°15.5'W 81°15'W Label Description Latitude Longitude **Deploy Date** 1 Corner of Reef Area 30 48.600 -81 17.400 May-91 Corner of Reef Area 30 48.600 -81 15.000 May-91 2 3 Corner of Reef Area 30 46.600 -81 17.400 Mav-91 Corner of Reef Area -81 15.000 May-91 4 30 46.600 Wharf Rubble 5 30 46.829 -81 17.140 Aug-91 6 Wharf Rubble 30 47.016 -81 16.907 Aug-91 7 Wharf Rubble 30 47.041 -81 17.066 Aug-91 8 Wharf Rubble 30 47.066 -81 17.131 Aug-91 Wharf Rubble 9 30 47.120 -81 17.042 Aug-91 10 Wharf Rubble 30 47.166 -81 16.846 Aug-91 11 Wharf Rubble 30 47.092 -81 16.647 Sep-91 12 Wharf Rubble 30 47.163 -81 16.636 Sep-91 Wharf Rubble -81 16.686 13 30 47.197 Sep-91 14 Wharf Rubble 30 47.273 -81 16.865 Oct-91 15 Wharf Rubble 30 47.465 -81 16.461 Oct-91 Wharf Rubble -81 16.372 Oct-91 16 30 47.405 17 Wharf Rubble -81 16.549 Nov-91 30 46.967 18 Wharf Rubble 30 46.844 -81 16.874 Nov-91 19 Wharf Rubble 30 46.788 -81 16.905 Nov-91 20 150' Dredge Barge 30 47.540 -81 16.192 Aug-03 21 90' Section Barge 30 47.443 -81 16.081 Apr-04

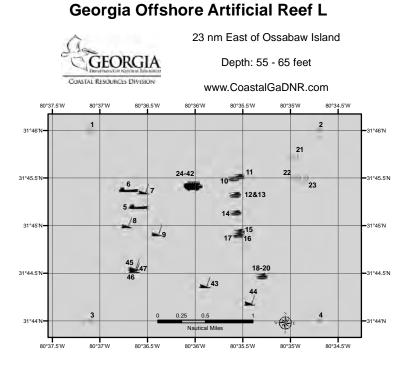
**Georgia Offshore Artificial Reef KBY** 



# Georgia Offshore Artificial Reef KC

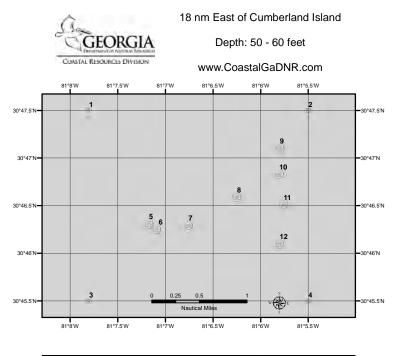
### 7 nm East of Blackbeard Island A, Depth: 35 - 45 feet iEC. COASTAL RESOURCES DIVISION www.CoastalGaDNR.com 81°0.5'W 80°59.5'W 80°59'W 81°1.5'W 81°1'W 81°0'W 2 6 5 26 31°31'N -31°31'N 10 9 7 21 24 ¥<sup>15</sup> \* 8 31°30.5'N -31°30.5'N 21 25 19 20 18 31°30'N -31°30'N \* 12 22 27 23 13 31°29.5'N -31°29.5'N 0.5 Nautical Miles 4 3 0.2 81°0'W 80°59'W 81°1.5'W 81°1'W 81°0.5'W 80°59.5'W

Label	Description	Latitude	Longitude	Deploy Date	Label	Description	Latitude	Longitude	Deploy Date
1	Corner Reef Area	31 31.300	-81 01.500	May-90	15	Concrete Pipe	31 30.440	-81 00.310	Nov-98
2	Corner Reef Area	31 31.300	-80 59.100	May-90	16	Concrete Pipe	31 30.431	-81 00.317	Nov-98
3	Corner Reef Area	31 29.300	-81 01.500	May-90	17	Concrete Pipe	31 29.950	-80 59.976	Dec-98
4	Corner Reef Area	31 29.300	-80 59.100	May-90	18	Concrete Pipe	31 29.961	-80 59.971	Dec-98
5	90' Barge "Modena"	31 31.061	-81 00.132	Oct-90	19	Pallet Balls	31 30.109	-81 01.136	Oct-00
6	Concrete Rubble	31 31.146	-81 00.863	Sep-91	20	150' Barge	31 29.970	-80 59.494	Aug-02
7	Concrete Rubble	31 30.718	-81 00.530	Sep-91	21	Cone Units	31 30.396	-80 59.267	Dec-06
8	Concrete Rubble	31 30.591	-81 01.152	Aug-95	22	Pallet Balls	31 29.584	-81 01.194	Mar-09
9	Concrete Rubble	31 30.792	-81 01.175	Aug-95	23	Pallet Balls	31 29.562	-81 00.642	Mar-09
10	M-60 Battle Tanks	31 30.831	-80 59.614	Aug-95	24	Pallet Balls	31 30.767	-80 59.653	Jul-09
11	M-60 Battle Tanks	31 30.788	-80 59.643	Aug-95	25	Pallet Balls	31 30.280	-81 00.264	Jul-09
12	Pallet Balls	31 29.838	-80 59.614	Aug-95	26	Pallet Balls	31 31.014	-80 59.876	May-11
13	Pallet Balls	31 29.515	-80 59.351	Aug-95	27	39' Vessel	31 29.564	-81 00.091	Sep-12
14	Pallet Balls	31 30.688	-81 01.175	Mar-98					



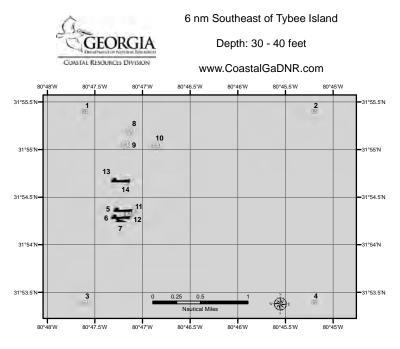
Label	Description	Latitude	Longitude	Deploy Date	Label	Description	L	atitude	Lon	gitude	Deploy Date
1	Corner of Reef Area	31 46.000	-80 37.100	Sep-76	25	Subway Car	31	45.427	-80	36.024	Dec-02
2	Corner of Reef Area	31 46.000	-80 34.700	Sep-76	26	Subway Car	31	45.423	-80	36.030	Dec-02
3	Corner of Reef Area	31 44.000	-80 37.100	Sep-76	27	Subway Car	31	45.422	-80	36.027	Dec-02
4	Corner of Reef Area	31 44.000	-80 34.700	Sep-76	28	Subway Car	31	45.423	-80	36.037	Dec-02
5	140' Barge "Sayler - CBC 601"	31 45.200	-80 36.596	Mar-77	29	Subway Car	31	45.422	-80	36.042	Dec-02
6	110' Barge "YFN 321"	31 45.379	-80 36.700	Jun-77	30	Subway Car	31	45.419	-80	36.054	Dec-02
7	180' Dredge "Henry Bacon"	31 45.385	-80 36.543	Aug-78	31	Subway Car	31	45.415	-80	36.054	Dec-02
8	100' Tug "Senasqua"	31 45.030	-80 36.721	Jul-85	32	Subway Car	31	45.413	-80	36.046	Dec-02
9	55' Tug "Delta Diamond"	31 44.948	-80 36.405	Dec-88	33	Subway Car	31	45.415	-80	36.037	Dec-02
10	M-60 Battle Tanks	31 45.492	-80 35.595	Aug-95	34	Subway Car	31	45.411	-80	36.038	Dec-02
11	M-60 Battle Tanks	31 45.515	-80 35.539	Aug-95	35	Subway Car	31	45.405	-80	36.040	Dec-02
12	M-60 Battle Tanks	31 45.319	-80 35.586	Aug-95	36	Subway Car	31	45.399	-80	36.040	Dec-02
13	M-60 Battle Tanks	31 45.325	-80 35.576	Aug-95	37	Subway Car	31	45.404	-80	36.033	Dec-02
14	M-60 Battle Tanks	31 45.133	-80 35.573	Aug-95	38	Subway Car	31	45.406	-80	36.028	Dec-02
15	M-60 Battle Tanks	31 44.938	-80 35.538	Aug-95	39	Subway Car	31	45.408	-80	36.025	Dec-02
16	M-60 Battle Tanks	31 44.928	-80 35.546	Aug-95	40	Subway Car	31	45.408	-80	36.036	Unknown
17	M-60 Battle Tanks	31 44.902	-80 35.553	Aug-95	41	Subway Car	31	45.388	-80	36.023	Unknown
18	M-60 Battle Tanks	31 44.462	-80 35.300	Aug-95	42	Subway Car	31	45.411	-80	35.988	Unknown
19	M-60 Battle Tanks	31 44.471	-80 35.306	Aug-95	43	100' Tug "Reid McAllister"	31	44.400	-80	35.900	Oct-04
20	M-60 Battle Tanks	31 44.465	-80 35.302	Aug-95	44	100' Tug "Barbara McAllister"	31	44.219	-80	35.430	Oct-04
21	Pallet Balls	31 45.721	-80 34.960	Mar-98	45	38' Sailboat	31	44.587	-80	36.645	May-08
22	Pallet Balls	31 45.504	-80 34.942	Mar-98	46	65' Steel Vessel	31	44.559	-80	36.639	May-08
23	Pallet Balls	31 45.492	-80 34.858	Mar-98	47	85' Tug "Jupiter"	31	44.557	-80	36.641	May-08
24	Subway Car	31 45.441	-80 36.016	Dec-02							

### **Georgia Offshore Artificial Reef MRY**

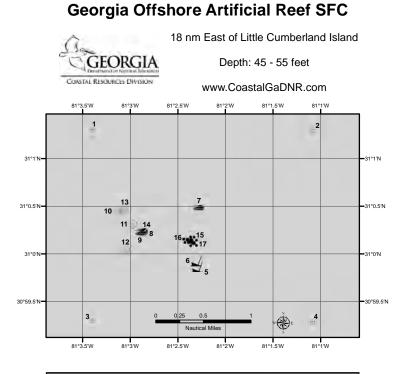


Label	Description	Latitude	Longitude	Deploy Date
1	Corner of Reef Area	30 47.500	-81 07.800	May-97
2	Corner of Reef Area	30 47.500	-81 05.500	May-97
3	Corner of Reef Area	30 45.500	-81 07.800	May-97
4	Corner of Reef Area	30 45.500	-81 05.500	May-97
5	Pallet Balls	30 46.310	-81 07.172	Jun-98
6	Pallet Balls	30 46.255	-81 07.091	Jun-98
7	Pallet Balls	30 46.295	-81 06.757	Jun-98
8	Pallet Balls	30 46.591	-81 06.248	Apr-00
9	Pallet Balls	30 47.104	-81 05.798	Apr-00
10	Pallet Balls	30 46.829	-81 05.803	Apr-00
11	Pallet Balls	30 46.511	-81 05.759	May-01
12	Pallet Balls	30 46.102	-81 05.800	May-01

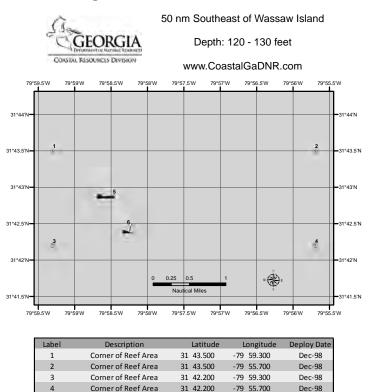
### **Georgia Offshore Artificial Reef SAV**



Label	Description	Latitude	Longitude	Deploy Date
1	Corner of Reef Area	31 55.400	-80 47.600	Feb-90
2	Corner of Reef Area	31 55.400	-80 45.200	Feb-90
3	Corner of Reef Area	31 53.400	-80 47.600	Feb-90
4	Corner of Reef Area	31 53.400	-80 45.200	Feb-90
5	90' Barge	31 54.370	-80 47.207	Mar-91
6	100' Barge	31 54.299	-80 47.229	Jan-92
7	34' Tug "Thunderbolt"	31 54.299	-80 47.229	Jan-92
8	Concrete Culvert	31 55.196	-80 47.142	Jan-01
9	Concrete Culvert	31 55.051	-80 47.182	Jan-01
10	Concrete Culvert	31 55.042	-80 46.863	Jan-01
11	Concrete Culvert	31 54.352	-80 47.113	Jun-01
12	Concrete Culvert	31 54.322	-80 47.153	Jun-01
13	110' Barge	31 54.681	-80 47.230	Feb-14
14	Concrete Culverts	31 54.674	-80 47.178	Jun-14



Label	Description	Latitude	Longitude	Deploy Date
1	Corner of Reef Area	31 01.300	-81 03.400	Apr-93
2	Corner of Reef Area	31 01.297	-81 01.077	Apr-93
3	Corner of Reef Area	30 59.300	-81 03.400	Apr-93
4	Corner of Reef Area	30 59.290	-81 01.090	Apr-93
5	55' LCM "Optimist"	30 59.862	-81 02.298	Mar-83
6	50' LCM "Scalper"	30 59.928	-81 02.308	Apr-84
7	M-60 Battle Tanks	31 00.483	-81 02.283	Aug-95
8	M-60 Battle Tanks	31 00.240	-81 02.874	Aug-95
9	M-60 Battle Tanks	31 00.224	-81 02.890	Aug-95
10	Pallet Balls	31 00.456	-81 03.128	Apr-01
11	Pallet Balls	31 00.312	-81 02.972	Apr-01
12	Pallet Balls	31 00.050	-81 03.050	Apr-01
13	Ultra Balls	31 00.460	-81 03.065	Aug-02
14	Ultra Balls	31 00.234	-81 02.859	Aug-02
15	Bridge Rubble	31 00.151	-81 02.362	Dec-03
16	Bridge Rubble	31 00.153	-81 02.398	Jan-04
17	Bridge Rubble	31 00.118	-81 02.337	Jan-04



31 42.878

31 42.434

-79 58.577

-79 58.281

Aug-99

Oct-00

5

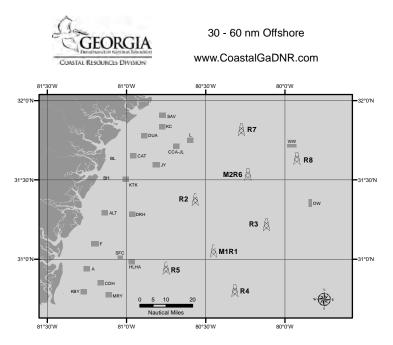
6

195' Hopper Barge

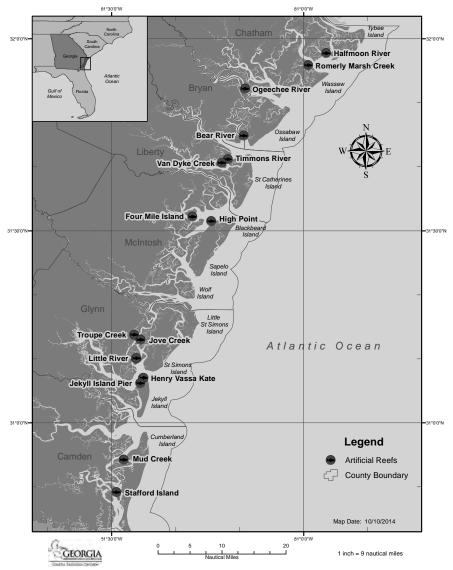
40' Tug "Semarca 40"

### **Georgia Offshore Artificial Reef WW**

# **Navy Towers**



Label	Description		Latitude	Lo	ngitude	Deploy Date	Label	Description	Ŀ	atitude	Lo	ngitude	Deploy Date
M1R1	Navy Tower "M1R1"	31	03.000	-80	27.000	Jul-11	R4	Navy Tower "R4"	30	48.000	-80	19.000	Jul-11
2	NW Corner of Permitted Reef Area	31	03.535	-80	27.605	Jul-11	2	NW Corner of Permitted Reef Area	30	48.625	-80	19.515	Jul-11
3	NE Corner of Permitted Reef Area	31	03.535	-80	26.440	Jul-11	3	NE Corner of Permitted Reef Area	30	48.625	-80	18.350	Jul-11
4	SW Corner of Permitted Reef Area	31	02.530	-80	27.605	Jul-11	4	SW Corner of Permitted Reef Area	30	47.630	-80	19.515	Jul-11
5	SE Corner of Permitted Reef Area	31	02.530	-80	26.440	Jul-11	5	SE Corner of Permitted Reef Area	30	47.630	-80	18.350	Jul-11
M2R6	Navy Tower "M2R6"	31	32.000	-80	14.000	Jul-11	R5	Navy Tower "R5"	30	56.500	-80	45.000	Jul-11
2	NW Corner of Permitted Reef Area	31	32.600	-80	13.575	Jul-11	2	NW Corner of Permitted Reef Area	30	56.830	-80	45.635	Jul-11
3	NE Corner of Permitted Reef Area	31	32.600	-80	14.415	Jul-11	3	NE Corner of Permitted Reef Area	30	56.830	-80	44.470	Jul-11
4	SW Corner of Permitted Reef Area	31	31.610	-80	14.575	Jul-11	4	SW Corner of Permitted Reef Area	30	55.830	-80	45.635	Jul-11
5	SE Corner of Permitted Reef Area	31	31.610	-80	13.415	Jul-11	5	SE Corner of Permitted Reef Area	30	55.830	-80	44.470	Jul-11
R2	Navy Tower "R2"	31	22.500	-80	34.000	Jul-11	R7	Navy Tower "R7"	31	49.000	-80	16.500	Jul-11
2	NW Corner of Permitted Reef Area	31	22.975	-80	34.700	Jul-11	2	NW Corner of Permitted Reef Area	31	49.375	-80	16.960	Jul-11
3	NE Corner of Permitted Reef Area	31	22.975	-80	33.510	Jul-11	3	NE Corner of Permitted Reef Area	31	49.375	-80	15.795	Jul-11
4	SW Corner of Permitted Reef Area	31	21.975	-80	34.700	Jul-11	4	SW Corner of Permitted Reef Area	31	48.390	-80	16.960	Jul-11
5	SE Corner of Permitted Reef Area	31	21.975	-80	33.510	Jul-11	5	SE Corner of Permitted Reef Area	31	48.390	-80	15.795	Jul-11
R3	Navy Tower "R3"	31	13.000	-80	07.000	Jul-11	R8	Navy Tower "R8"	31	38.000	-79	55.500	Jul-11
2	NW Corner of Permitted Reef Area	31	13.540	-80	07.615	Jul-11	2	NW Corner of Permitted Reef Area	31	38.505	-79	56.060	Jul-11
3	NE Corner of Permitted Reef Area	31	13.540	-80	06.450	Jul-11	3	NE Corner of Permitted Reef Area	31	38.505	-79	54.895	Jul-11
4	SW Corner of Permitted Reef Area	31	12.570	-80	07.615	Jul-11	4	SW Corner of Permitted Reef Area	31	37.515	-79	56.060	Jul-11
5	SE Corner of Permitted Reef Area	31	12.570	-80	06.450	Jul-11	5	SE Corner of Permitted Reef Area	31	37.515	-79	54.895	Jul-11



#### **Georgia Inshore Artificial Reefs**



## HARKLEROAD

DIAMONDS & FINE JEWELRY

EST - 1986



01	URGIA INSHORE ARTIFICIAL R Up			, 201	4 Page 1 of 6
Georgia's Inshore	Pilings & General Locations:	Lat	Lat	Lon	Lon
Artificial Reefs	of Reefs & Structures	DD	MM	DD	MM.MMM
Halfmoon River	General Location of Reef	31	57.791	80	56.489
Wassaw Sound	Northwest Marker Piling	31	57.788	80	56.572
at the mouths of the	Southwest Marker Piling	31	57.760	80	56.557
Halfmoon & Bull Rivers,	Northeast Marker Piling	31	57.828	80	56.418
Chatham County	Southeast Marker Piling	31	57.790	80	56.402
Intertidal site ~10.7 miles	Fish Aggregating Device (FAD)	31	57.828	80	56.427
from Savannah	FAD	31	57.824	80	56.446
Permitted July, 2013;	FAD	31	57.819	80	56.465
Initial Permit October, 1987	FAD	31	57.814	80	56.486
	FAD	31	57.810	80	56.504
	FAD	31	57.806	80	56.522
	FAD	31	57.803	80	56.539
	FAD	31	57.800	80	56.552
	FAD	31	57.796	80	56.569
	FAD	31	57.816	80	56.422
	FAD	31	57.812	80	56.442
	FAD	31	57.807	80	56.463
	FAD	31	57.803	80	56.485
	FAD	31	57.799	80	56.502
	FAD	31	57.795	80	56.521
	FAD	31	57.791	80	56.536
	FAD	31	57.789	80	56.550
	FAD	31	57.786	80	56.566
	FAD	31	57.805	80	56.416
	FAD	31	57.801	80	56.438
	FAD	31	57.796	80	56.459
	FAD	31	57.792	80	56.480
	FAD	31	57.787	80	56.500
	FAD	31	57.782	80	56.518
	FAD	31	57.780	80	56.535
	FAD	31	57.777	80	56.548
	FAD	31	57.775	80	56.561
	FAD	31	57.793	80	56.414
	FAD	31	57.788	80	56.433
	FAD	31	57.784	80	56.456
	FAD	31	57.779	80	56.477
	FAD	31	57.774	80	56.498
	FAD	31	57.770	80	56.516
	FAD	31	57.766	80	56.532
	FAD	31	57.764	80	56.544
	FAD	31	57.761	80	56.556

#### GEORGIA INSHORE ARTIFICIAL REEFS

Updated Sept. 17, 2014 Page 2 of 6

	Updated Sept. 17, 2014						
Georgia's Inshore	Pilings & General Locations:	Lat	Lat	Lon	Lon		
Artificial Reefs	of Reefs and Structures	DD	MM	DD	MM.MMM		
Romerly Marsh Creek	General Location of Reef	31	55.910	80	59.279		
(Joe's Cut)	Marker Piling	31	55.897	80	59.268		
Wassaw Sound	Fish Aggregating Device (FAD)	31	55.920	80	59.253		
at the mouth of Romerly	FAD	31	55.920	80	59.267		
Marsh Creek, Chatham County	FAD	31	55.920	80	59.284		
~11.0 miles from Savannah	FAD	31	55.919	80	59.298		
Permitted July, 2013;	FAD	31	55.917	80	59.293		
Initial Permit November, 1987	FAD	31	55.900	80	59.304		
				<b>r</b>			
Ogeechee River	General Location of Reef	31	52.237	81	9.178		
Ossabaw Sound	Northwest Marker Piling	31	52.298	81	9.223		
north of marker G"1A"	Southwest Marker Piling	31	52.173	81	9.181		
along Harvey's Island,	Concrete Culvert	31	52.233	81	9.189		
Chatham County	Concrete Culvert	31	52.232	81	9.172		
Intertidal site ~10.1 miles	Concrete Culvert	31	52.205	81	9.170		
from Richmond Hill	Concrete Culvert	31	52.267	81	9.209		
Permitted July, 2013;	Concrete Culvert	31	52.244	81	9.182		
Initial Permit March, 1998	Concrete Culvert	31	52.272	81	9.193		
	Concrete Culvert	31	52.235	81	9.180		
	Concrete Culvert	31	52.206	81	9.147		
			• •		• •		
Bear River	General Location of Reef	31	44.859	81	9.359		
St. Catherines Sound	Northwest Marker Piling	31	44.831	81	9.423		
mouth of Newell Creek,	Southwest Marker Piling	31	44.720	81	9.303		
Bryan County	Concrete Culvert	31	44.841	81	9.363		
Intertidal site	Concrete Culvert	31	44.869	81	9.292		
~7.5 miles to Sunbury	Concrete Culvert	31	44.869	81	9.282		
Permitted July, 2013;	Concrete Culvert	31	44.849	81	9.276		
Initial Permit November, 1999	Concrete Culvert	31	44.841	81	9.363		
	Concrete Culvert	31	44.843	81	9.340		
Van Dyke Creek	General Location of Reef	31	41.202	81	11.858		
St. Catherines Sound	Northeast Marker Piling	31	41.127	81	11.798		
NNW of ICW marker G"121"	Southwest Marker Piling	31	41.127	81	11.890		
mouth of Van Dyke Creek,	Chicken Cages	31	41.162	81	11.895		
Liberty County	Chicken Cages	31	41.171	81	11.861		
Intertidal site	Chicken Cages	31	41.182	81	11.850		
~7.4 miles to Sunbury	Chicken Cages	31	41.195	81	11.842		
Permitted July, 2013;	Chicken Cages	31	41.223	81	11.812		
Initial Permit August, 1994	Chicken Cages	31	41.207	81	11.846		
	Chicken Cages	31	41.196	81	11.858		

Updated Sept. 17, 2014 Page 3 of 6

	•		•	,	4 Page 3 of 6
Georgia's Inshore	Pilings & General Locations:	Lat	Lat	Lon	-
Artificial Reefs	of Reefs and Structures	DD	MM	DD	MM,MMM
Van Dyke Creek	Chicken Cages	31	41.186	81	11.870
(Continued)	Chicken Cages	31	41.176	81	11.882
St. Catherines Sound	Chicken Cages	31	41.164	81	11.896
NNW of ICW marker G"121"	Chicken Cages	31	41.149	81	11.907
mouth of Van Dyke Creek,	Chicken Cages	31	41.205	81	11.887
Liberty County, Intertidal site	Chicken Cages	31	41.206	81	11.818
~7.4 miles to Sunbury, Permitted	Chicken Cages	31	41.211	81	11.841
July, 2013; Initial Permit Aug., 1994	Chicken Cages	31	41.185	81	11.870
Timmons River	General Location of Reef	31	40.644	81	12.829
St. Catherines Sound	West Marker Piling	31	40.643	81	12.915
W of ICW marker G"121" on	East Marker Piling	31	40.626	81	12.777
North side of Timmons River,	Chicken Cages	31	40.643	81	12.864
Liberty County	Chicken Cages	31	40.643	81	12.864
Intertidal site	Chicken Cages	31	40.632	81	12.794
~7.2 miles to Sunbury	Chicken Cages	31	40.648	81	12.880
Permitted July, 2013;	Chicken Cages	31	40.651	81	12.905
Initial Permit September, 1997	Chicken Cages	31	40.661	81	12.875
		1		-	
Four Mile Island	General Location of Reef	31	32.227	81	17.388
Sapelo Sound	Northeast Marker Piling	31	32.261	81	17.310
NE of Four Mile Point,	Southwest Marker Piling	31	32.177	81	17.433
McIntosh County	Fish Aggregating Device (FAD)	31	32.274	81	17.362
Intertidal site	FAD	31	32.201	81	17.414
~8.1 miles to Eulonia	FAD	31	32.234	81	17.372
Permitted July, 2013;	FAD	31	32.193	81	17.426
Initial Permit June, 1994	FAD	31	32.219	81	17.416
	FAD	31	32.245	81	17.385
	FAD	31	32.260	81	17.369
	FAD	31	32.371	81	17.360
	FAD	31	32.242	81	17.385
	FAD	31	32.247	81	17.384
	FAD	31	32.238	81	17.394
	FAD	31	32.222	81	17.420
High Point	General Location of Reef	31	31.566	81	14.463
Sapelo Sound	Northwest Marker Piling	31	31.683	81	14.468
W of High Point, Sapelo Island,	Southwest Marker Piling	31	31.497	81	14.577
McIntosh County, Intertidal site	Northeast Marker Piling	31	31.662	81	14.430
~10.9 miles to Eulonia	Southeast Marker Piling	31	31.482	81	14.536
Permitted July, 2013;	Concrete Pilings	31	31.594	81	14.475
Initial Permit November, 1999	Concrete Pilings	31	31.580	81	14.486

Updated Sept. 17, 2014 Page 4 of 6

~			-		4 Page 4 of 6
Georgia's Inshore	Pilings & General Locations:	Lat	Lat	Lon	
Artificial Reefs	of Reefs and Structures	DD	MM	DD	MM.MMM
Troupe Creek	General Location of Reef	31	13.772	81	26.501
St. Simons Sound	Southwest Marker Piling	31	13.778	81	26.562
NE of Troup Creek Marina,	Southeast Marker Piling	31	13.751	81	26.437
Glynn County	Rubble / Culvert	31	13.767	81	26.495
Intertidal site	Rubble / Culvert	31	13.777	81	26.546
~6.2 miles to Brunswick	Rubble / Culvert	31	13.764	81	26.480
Permitted July, 2013;	Rubble / Culvert	31	13.763	81	26.478
Initial Permit November, 1995	Rubble / Culvert	31	13.768	81	26.497
	Rubble / Culvert	31	13.776	81	26.543
	Rubble / Culvert	31	13.778	81	26.541
	Rubble / Culvert	31	13.771	81	26.494
	Rubble / Culvert	31	13.777	81	26.550
	Rubble / Culvert	31	13.763	81	26.465
	Rubble / Culvert	31	13.765	81	26.477
	Rubble / Culvert	31	13.768	81	26.492
	Rubble / Culvert	31	13.771	81	26.506
	Rubble / Culvert	31	13.778	81	26.543
Jove Creek	General Location of Reef	31	12.993	81	25.496
St. Simons Sound	Northwest Marker Piling	31	12.993	81	25.549
Opposite ICW marker R"238"	Southwest Marker Piling	31	12.983	81	25.537
at the mouth of Jove Creek,	Northeast Marker Piling	31	13.020	81	25.442
Glynn County	Southeast Marker Piling	31	13.034	81	25.448
Intertidal site	Fish Aggregating Device / Cages	31	13.023	81	25.498
~5.9 miles to Brunswick	FAD / Chicken Cages	31	13.006	81	25.479
Permitted July, 2013;	FAD / Chicken Cages	31	12.999	81	25.498
Modification October, 1992;	FAD / Chicken Cages	31	12.993	81	25.513
Initial Permit March, 1990	FAD / Chicken Cages	31	12.987	81	25.529
	FAD / Chicken Cages	31	12.998	81	25.527
	FAD / Chicken Cages	31	13.015	81	25.485
	FAD / Chicken Cages	31	13.030	81	25.454
	FAD / Chicken Cages	31	13.026	81	25.469
	FAD / Chicken Cages	31	13.020	81	25.488
	FAD / Chicken Cages	31	13.012	81	25.514
	FAD / Chicken Cages	31	13.001	81	25.543
	FAD / Chicken Cages	31	13.033	81	25.455
	FAD / Chicken Cages	31	13.011	81	25.545

Updated Sept. 17, 2014 Page 5 of 6

Course to Inch.	Updated Sept. 17, 2014 F s Inshore Pilings & General Locations: Lat Lat Lon					
Georgia's Inshore	Pilings & General Locations:		Lat	Lon		
Artificial Reefs	of Reefs and Structures	DD	MM	DD	MM.MMM	
Little River West Bank	General Location of Reef	31	10.082	81	26.189	
St. Simons Sound	West Marker Piling	31	10.053	81	26.180	
S of Little River Bridge,	Bridge Rubble	31	10.095	81	26.191	
Glynn County	Bridge Rubble	31	10.109	81	26.193	
Subtidal site	Bridge Rubble	31	10.107	81	26.203	
~3.8 miles to Brunswick	Bridge Rubble	31	10.102	81	26.195	
Permitted July, 2013;	Bridge Rubble	31	10.088	81	26.187	
Initial Permit June, 1984	Bridge Rubble	31	10.073	81	16.181	
	Bridge Rubble	31	10.062	81	26.180	
	Bridge Rubble	31	10.059	81	26.180	
Little River East Bank	General Location of Reef	31	10.105	81	26.155	
St. Simons Sound	East Marker Piling	31	10.103	81	26.149	
S of Little River Bridge, Glynn	Bridge Rubble	31	10.002	81	26.153	
County, Subtidal site ~3.8 miles	Bridge Rubble	51	10.104	01	20.135	
Brunswick, Permitted July, 2013;						
Initial Permit June, 1984						
Initial I clinic June, 1904						
Jekyll Island Pier	General Location of Reef	31	7.012	81	25.101	
West Arm	Bridge Rubble	31	7.026	81	25.102	
St. Simons Sound	Bridge Rubble	31	7.022	81	25.096	
Area behind W arm of pier,	Bridge Rubble	31	7.017	81	25.090	
Glynn County, Subtidal site	Bridge Rubble	31	7.013	81	25.084	
~4.5 miles to Brunswick	Bridge Rubble	31	7.015	81	25.103	
Permitted July, 2013;	Bridge Rubble	31	7.011	81	25.097	
Initial Permit April, 1984	Bridge Rubble	31	7.007	81	25.091	
	Bridge Rubble	31	7.005	81	25.104	
	Bridge Rubble	31	7.001	81	25.097	
		-				
Jekyll Island Pier	General Location of Reef	31	7.050	81	25.048	
East Arm						
St. Simons Sound						
Area behind E arm of pier,						
Glynn County, Subtidal site						
~4.5 miles to Brunswick						
Initial Permit July, 2013						

	Up	date	l Sept. 17	, 201	4 Page 6 of 6
Georgia's Inshore	Pilings & General Locations:	Lat	Lat	Lon	Lon
Artificial Reefs	of Reefs and Structures	DD	MM	DD	MM.MMM
Henry Vassa Cate	General Location of Reef	31	6.216	81	25.563
St. Simons Sound	Northwest Marker Piling	31	6.223	81	25.615
SW of Jekyll Pier,	Southwest Marker Piling	31	6.203	81	25.600
Glynn County	Northeast Marker Piling	31	6.266	81	25.554
Intertidal site	Southeast Marker Piling	31	6.244	81	25.537
~4.7 miles to Brunswick	Concrete Pilings	31	6.263	81	25.557
Permitted July, 2013;	Concrete Pilings	31	6.261	81	25.558
Modification July 1992;	Concrete Pilings	31	6.252	81	25.564
Modification March, 1989;	Fish Aggregating Device (FAD)	31	6.234	81	25.535
Initial Permit May, 1987	FADS	31	6.219	81	25.523
	FADS	31	6.228	81	25.550
	FADS	31	6.209	81	25.585
	FADS	31	6.210	81	25.596
	FADS	31	6.261	81	25.558
	FADS	31	6.203	81	25.554
Mud Creek	General Location of Reef	30	54.298	81	28.115
St. Andrews Sound	Northeast Marker Piling	30	54.340	81	28.093
Junction of Mud, Cumberland,	Southwest Marker Piling	30	54.280	81	28.170
and Brickhill Rivers,	Culvert	30	54.307	81	28.087
Camden County, Intertidal site	Culvert	30	54.321	81	28.107
~13.7 miles to St. Mary's	Culvert	30	54.285	81	28.131
Permitted July, 2013;	Culvert	30	54.307	81	28.108
Initial Permit April, 1998	Concrete Walkway	30	54.278	81	28.152
Stafford Island	General Location of Reef	30	49.183	81	29.266
Cumberland Sound	Northeast Marker Piling	30	49.250	81	29.230
Near ICW marker G"71",	Southwest Marker Piling	30	49.135	81	29.331
Camden County	Fish Aggregating Device (FAD)	30	49.189	81	29.265
Intertidal	Culvert	30	19.132	81	29.312
~7.6 miles to St. Mary's	Culvert	30	49.155	81	29.277
Permitted July, 2013;	Culvert	30	49.173	81	29.261
Initial Permit March, 1997	Culvert	30	49.179	81	29.244

#### WILLIAM P. "Wip" McCUEN, Jr

**Financial Advisor** 

### RAYMOND JAMES®

 T 912.692.1040
 530 Stephenson Ave., Suite 100

 T 877.280.2246
 Savannah, Georgia 31405

 F 912.691.4692
 william.mccuen@raymondjames.com

williammccuen.com

Raymond James & Associates, Inc., member New York Stock Exchange/SIPC. 14-BDMKT-1660

# TG THURSTON GROUP

**Tide Info** 

## Sga DENTAL PARTNERS

Tide Info

#### Tide Data for The Savannah River Entrance (Fort Pulaski) May 2023

Da	ate		Hi	gh			Lo	w	
Da	lle	AM	ft	РМ	ft	АМ	ft	РМ	ft
1	Mon	5:34	6.4	6:12	6.6	11:55	1.0		
2	Tue	6:23	6.6	6:56	7.0	12:27	0.9	12:38	0.6
3	Wed	7:08	6.7	7:36	7.4	1:14	0.6	1:19	0.3
4	Thu	7:49	6.8	8:14	7.7	2:00	0.3	2:01	0.1
5	Fri	8:30	6.8	8:52	7.9	2:46	0.1	2:44	-0.1
6	Sat	9:10	6.8	9:32	8.0	3:31	-0.1	3:27	-0.2
7	Sun	9:53	6.7	10:16	8.0	4:16	-0.1	4:12	-0.2
8	Mon	10:40	6.6	11:05	7.8	5:02	-0.1	4:59	-0.1
9	Tue	11:34	6.4			5:51	0.1	5:49	0.1
10	Wed	12:03	7.6	12:35	6.3	6:44	0.3	6:46	0.3
11	Thu	1:08	7.4	1:41	6.4	7:42	0.4	7:49	0.5
12	Fri	2:15	7.3	2:46	6.6	8:44	0.4	8:59	0.6
13	Sat	3:18	7.2	3:48	6.9	9:47	0.2	10:09	0.5
14	Sun	4:19	7.2	4:49	7.2	10:46	0.0	11:15	0.3
15	Mon	5:19	7.1	5:48	7.6	11:40	-0.3		
16	Tue	6:15	7.1	6:41	8.0	12:15	0.1	12:31	-0.5
17	Wed	7:07	7.1	7:29	8.2	1:09	-0.1	1:18	-0.6
18	Thu	7:54	7.0	8:14	8.3	2:00	-0.2	2:04	-0.6
19	Fri	8:39	6.9	8:56	8.2	2:48	-0.2	2:49	-0.4
20	Sat	9:23	6.7	9:36	8.0	3:34	-0.1	3:32	-0.2
21	Sun	10:05	6.4	10:17	7.7	4:16	0.1	4:13	0.1
22	Mon	10:49	6.2	10:58	7.4	4:57	0.4	4:54	0.4
23	Tue	11:34	5.9	11:42	7.0	5:36	0.7	5:34	0.7
24	Wed			12:23	5.7	6:15	0.9	6:17	1.1
25	Thu	12:30	6.7	1:15	5.6	6:57	1.2	7:04	1.3
26	Fri	1:21	6.5	2:06	5.7	7:42	1.3	7:57	1.5
27	Sat	2:12	6.4	2:56	5.8	8:31	1.3	8:55	1.6
28	Sun	3:02	6.3	3:45	6.0	9:22	1.2	9:55	1.5
29	Mon	3:52	6.2	4:34	6.3	10:13	1.0	10:53	1.3
30	Tue	4:43	6.2	5:24	6.7	11:02	0.8	11:48	1.0
31	Wed	5:34	6.3	6:12	7.1	11:51	0.5		

#### Tide Data for The Savannah River Entrance (Fort Pulaski) June 2023

Da			Hi	gh			Lo	w	
Da	lle	AM	ft	PM	ft	AM	ft	PM	ft
1	Thu	6:24	6.4	6:58	7.5	12:40	0.7	12:38	0.2
2	Fri	7:13	6.5	7:43	7.8	1:31	0.3	1:26	-0.1
3	Sat	8:00	6.6	8:28	8.1	2:20	0.1	2:15	-0.3
4	Sun	8:47	6.6	9:15	8.2	3:10	-0.2	3:05	-0.4
5	Mon	9:37	6.6	10:06	8.2	3:59	-0.3	3:56	-0.5
6	Tue	10:30	6.6	11:01	8.0	4:49	-0.4	4:48	-0.4
7	Wed	11:28	6.6			5:39	-0.3	5:41	-0.2
8	Thu	12:01	7.8	12:31	6.6	6:32	-0.3	6:38	0.0
9	Fri	1:03	7.6	1:35	6.7	7:27	-0.2	7:41	0.2
10	Sat	2:04	7.3	2:36	6.9	8:25	-0.2	8:47	0.4
11	Sun	3:02	7.1	3:34	7.2	9:22	-0.2	9:54	0.5
12	Mon	3:58	6.9	4:30	7.4	10:18	-0.3	10:58	0.4
13	Tue	4:53	6.7	5:25	7.6	11:12	-0.3	11:56	0.3
14	Wed	5:48	6.6	6:17	7.8			12:03	-0.4
15	Thu	6:40	6.5	7:05	7.9	12:50	0.2	12:51	-0.4
16	Fri	7:29	6.4	7:50	7.9	1:40	0.1	1:37	-0.3
17	Sat	8:15	6.3	8:32	7.8	2:27	0.1	2:22	-0.1
18	Sun	8:58	6.2	9:12	7.7	3:12	0.2	3:06	0.0
19	Mon	9:41	6.1	9:52	7.5	3:53	0.3	3:48	0.2
20	Tue	10:23	6.0	10:32	7.2	4:32	0.4	4:29	0.4
21	Wed	11:06	5.8	11:14	7.0	5:09	0.6	5:08	0.6
22	Thu	11:50	5.7	11:57	6.7	5:45	0.8	5:49	0.9
23	Fri			12:37	5.7	6:22	0.9	6:32	1.1
24	Sat	12:43	6.5	1:24	5.7	7:01	0.9	7:19	1.3
25	Sun	1:30	6.3	2:11	5.9	7:43	0.9	8:13	1.4
26	Mon	2:16	6.2	2:57	6.1	8:30	0.9	9:11	1.4
27	Tue	3:04	6.1	3:44	6.4	9:20	0.7	10:11	1.3
28	Wed	3:54	6.1	4:35	6.8	10:13	0.5	11:10	1.0
29	Thu	4:48	6.1	5:28	7.2	11:07	0.3		
30	Fri	5:44	6.1	6:23	7.5	12:07	0.7	12:02	0.0

#### Tide Data for The Savannah River Entrance (Fort Pulaski) July 2023

Da			Hi	gh			Lo	w	
Da	lle	AM	ft	РМ	ft	AM	ft	РМ	ft
1	Sat	6:40	6.3	7:16	7.9	1:02	0.4	12:57	-0.2
2	Sun	7:34	6.5	8:09	8.2	1:56	0.0	1:52	-0.5
3	Mon	8:28	6.7	9:02	8.3	2:50	-0.3	2:47	-0.7
4	Tue	9:22	6.8	9:57	8.3	3:42	-0.5	3:42	-0.8
5	Wed	10:19	6.9	10:52	8.2	4:32	-0.7	4:36	-0.7
6	Thu	11:17	7.0	11:50	7.9	5:23	-0.7	5:31	-0.6
7	Fri			12:19	7.0	6:13	-0.7	6:27	-0.3
8	Sat	12:49	7.6	1:20	7.1	7:05	-0.6	7:27	0.1
9	Sun	1:46	7.3	2:18	7.3	7:59	-0.5	8:30	0.4
10	Mon	2:40	7.0	3:13	7.4	8:54	-0.3	9:34	0.6
11	Tue	3:33	6.7	4:06	7.4	9:49	-0.2	10:37	0.6
12	Wed	4:27	6.4	4:59	7.5	10:43	-0.1	11:36	0.6
13	Thu	5:21	6.2	5:52	7.5	11:35	0.0		
14	Fri	6:15	6.1	6:41	7.5	12:29	0.6	12:25	0.0
15	Sat	7:05	6.1	7:27	7.5	1:18	0.6	1:12	0.1
16	Sun	7:52	6.1	8:10	7.5	2:04	0.5	1:58	0.2
17	Mon	8:36	6.2	8:50	7.5	2:47	0.5	2:42	0.2
18	Tue	9:18	6.2	9:30	7.4	3:27	0.5	3:25	0.3
19	Wed	9:58	6.1	10:08	7.2	4:04	0.5	4:05	0.4
20	Thu	10:37	6.1	10:46	7.0	4:39	0.6	4:44	0.6
21	Fri	11:16	6.0	11:24	6.8	5:13	0.6	5:23	0.8
22	Sat	11:56	6.0			5:47	0.7	6:03	1.0
23	Sun	12:04	6.6	12:38	6.1	6:22	0.7	6:46	1.2
24	Mon	12:46	6.4	1:23	6.2	7:01	0.7	7:36	1.3
25	Tue	1:32	6.3	2:10	6.5	7:45	0.7	8:32	1.4
26	Wed	2:21	6.2	3:00	6.7	8:35	0.6	9:33	1.4
27	Thu	3:14	6.1	3:54	7.0	9:32	0.5	10:36	1.2
28	Fri	4:10	6.1	4:53	7.3	10:32	0.4	11:39	0.9
29	Sat	5:11	6.2	5:55	7.7	11:34	0.1		
30	Sun	6:14	6.4	6:56	8.0	12:37	0.5	12:35	-0.2
31	Mon	7:14	6.7	7:53	8.4	1:34	0.1	1:34	-0.5

#### Tide Data for The Savannah River Entrance (Fort Pulaski) August 2023

Da			Hi	gh			Lo	w	
Da	lle	AM	ft	РМ	ft	AM	ft	PM	ft
1	Tue	8:11	7.1	8:48	8.5	2:28	-0.3	2:32	-0.7
2	Wed	9:07	7.3	9:43	8.6	3:21	-0.6	3:28	-0.9
3	Thu	10:03	7.5	10:36	8.4	4:12	-0.8	4:23	-0.8
4	Fri	11:00	7.7	11:30	8.1	5:00	-0.9	5:16	-0.6
5	Sat	11:57	7.7			5:49	-0.8	6:11	-0.3
6	Sun	12:25	7.7	12:55	7.7	6:38	-0.6	7:07	0.2
7	Mon	1:21	7.3	1:52	7.6	7:29	-0.3	8:07	0.6
8	Tue	2:15	6.9	2:46	7.6	8:23	0.0	9:10	0.9
9	Wed	3:08	6.6	3:39	7.5	9:18	0.3	10:13	1.1
10	Thu	4:01	6.3	4:31	7.4	10:14	0.5	11:12	1.2
11	Fri	4:56	6.2	5:24	7.4	11:08	0.6		
12	Sat	5:50	6.2	6:16	7.4	12:05	1.1	12:00	0.6
13	Sun	6:42	6.2	7:03	7.5	12:53	1.1	12:49	0.6
14	Mon	7:29	6.4	7:47	7.5	1:37	1.0	1:35	0.6
15	Tue	8:12	6.5	8:27	7.6	2:18	0.9	2:19	0.5
16	Wed	8:53	6.6	9:05	7.6	2:57	0.8	3:01	0.5
17	Thu	9:31	6.6	9:41	7.4	3:33	0.7	3:41	0.6
18	Fri	10:06	6.6	10:16	7.3	4:07	0.7	4:20	0.7
19	Sat	10:40	6.6	10:50	7.1	4:40	0.7	4:58	0.9
20	Sun	11:15	6.7	11:26	6.8	5:12	0.7	5:37	1.1
21	Mon	11:52	6.7			5:47	0.8	6:18	1.3
22	Tue	12:07	6.6	12:36	6.8	6:24	0.8	7:06	1.5
23	Wed	12:54	6.5	1:28	7.0	7:08	0.8	8:01	1.6
24	Thu	1:47	6.4	2:24	7.2	8:01	0.9	9:03	1.6
25	Fri	2:44	6.3	3:24	7.4	9:01	0.8	10:10	1.5
26	Sat	3:45	6.4	4:29	7.6	10:08	0.7	11:15	1.2
27	Sun	4:49	6.6	5:36	7.9	11:15	0.4		
28	Mon	5:55	6.9	6:39	8.3	12:16	0.7	12:19	0.1
29	Tue	6:57	7.3	7:37	8.6	1:12	0.3	1:19	-0.3
30	Wed	7:55	7.8	8:31	8.8	2:06	-0.2	2:17	-0.6
31	Thu	8:50	8.1	9:23	8.8	2:57	-0.5	3:13	-0.7

#### Tide Data for The Savannah River Entrance (Fort Pulaski) September 2023

De	ate		Hi	gh			Lo	w	
Da	ile	AM	ft	РМ	ft	AM	ft	РМ	ft
1	Fri	9:43	8.4	10:14	8.6	3:47	-0.7	4:07	-0.6
2	Sat	10:36	8.4	11:05	8.2	4:34	-0.7	4:59	-0.3
3	Sun	11:30	8.4	11:57	7.7	5:21	-0.6	5:51	0.1
4	Mon			12:24	8.2	6:08	-0.2	6:44	0.6
5	Tue	12:52	7.2	1:20	7.9	6:57	0.2	7:40	1.1
6	Wed	1:47	6.9	2:14	7.7	7:49	0.6	8:40	1.5
7	Thu	2:41	6.6	3:07	7.5	8:44	1.0	9:42	1.7
8	Fri	3:35	6.4	4:00	7.4	9:43	1.2	10:42	1.7
9	Sat	4:29	6.4	4:54	7.3	10:40	1.3	11:35	1.7
10	Sun	5:24	6.4	5:46	7.4	11:34	1.2		
11	Mon	6:16	6.6	6:35	7.5	12:22	1.5	12:24	1.1
12	Tue	7:03	6.8	7:19	7.6	1:05	1.4	1:10	1.0
13	Wed	7:46	7.0	7:59	7.7	1:44	1.2	1:54	0.9
14	Thu	8:25	7.2	8:37	7.7	2:22	1.0	2:36	0.8
15	Fri	9:01	7.3	9:12	7.6	2:57	0.9	3:16	0.8
16	Sat	9:35	7.4	9:45	7.5	3:32	0.9	3:56	0.9
17	Sun	10:06	7.4	10:19	7.3	4:06	0.8	4:35	1.0
18	Mon	10:39	7.4	10:54	7.0	4:40	0.8	5:14	1.2
19	Tue	11:16	7.4	11:35	6.8	5:16	0.9	5:56	1.4
20	Wed			12:01	7.4	5:55	1.0	6:43	1.6
21	Thu	12:24	6.7	12:57	7.5	6:42	1.1	7:39	1.7
22	Fri	1:22	6.6	2:00	7.5	7:37	1.2	8:42	1.8
23	Sat	2:25	6.6	3:06	7.7	8:42	1.2	9:49	1.6
24	Sun	3:29	6.7	4:13	7.9	9:52	1.0	10:55	1.3
25	Mon	4:35	7.0	5:20	8.1	11:02	0.7	11:55	0.8
26	Tue	5:41	7.4	6:22	8.4			12:06	0.3
27	Wed	6:42	8.0	7:19	8.7	12:50	0.3	1:06	0.0
28	Thu	7:38	8.4	8:11	8.8	1:42	-0.1	2:03	-0.3
29	Fri	8:31	8.8	9:00	8.7	2:32	-0.4	2:57	-0.3
30	Sat	9:21	9.0	9:49	8.4	3:20	-0.5	3:49	-0.3

#### Tide Data for The Savannah River Entrance (Fort Pulaski) October 2023

Da			Hi	gh			Lo	w	
Da	lle	AM	ft	РМ	ft	AM	ft	PM	ft
1	Sun	10:06	8.8	10:34	7.9	4:07	-0.6	4:39	-0.1
2	Mon	10:56	8.6	11:24	7.4	4:52	-0.3	5:27	0.3
3	Tue	11:46	8.2			5:37	0.1	6:16	0.8
4	Wed	12:16	7.0	12:40	7.8	6:24	0.6	7:07	1.3
5	Thu	1:11	6.6	1:35	7.5	7:13	1.1	8:02	1.8
6	Fri	2:06	6.3	2:30	7.2	8:08	1.5	9:03	2.0
7	Sat	3:02	6.2	3:25	7.1	9:09	1.7	10:04	2.0
8	Sun	3:57	6.3	4:19	7.1	10:11	1.7	10:59	1.9
9	Mon	4:51	6.4	5:11	7.1	11:08	1.6	11:46	1.7
10	Tue	5:43	6.7	6:00	7.3	11:58	1.4		
11	Wed	6:31	7.0	6:45	7.4	12:28	1.4	12:45	1.2
12	Thu	7:15	7.3	7:27	7.5	1:07	1.1	1:29	1.0
13	Fri	7:55	7.5	8:06	7.5	1:45	0.9	2:12	0.8
14	Sat	8:32	7.7	8:43	7.4	2:22	0.7	2:53	0.7
15	Sun	9:06	7.8	9:18	7.3	2:59	0.6	3:34	0.7
16	Mon	9:40	7.9	9:53	7.1	3:36	0.6	4:15	0.7
17	Tue	10:16	7.9	10:32	6.9	4:14	0.6	4:57	0.8
18	Wed	10:57	7.8	11:16	6.7	4:54	0.7	5:41	1.0
19	Thu	11:46	7.7			5:37	0.8	6:29	1.2
20	Fri	12:08	6.6	12:45	7.6	6:26	0.9	7:24	1.3
21	Sat	1:09	6.5	1:51	7.5	7:23	1.1	8:27	1.4
22	Sun	2:14	6.6	2:57	7.6	8:30	1.1	9:33	1.2
23	Mon	3:19	6.8	4:01	7.7	9:42	1.0	10:37	0.8
24	Tue	4:23	7.2	5:03	7.9	10:52	0.7	11:35	0.4
25	Wed	5:25	7.6	6:01	8.1	11:55	0.4		
26	Thu	6:24	8.1	6:56	8.1	12:28	-0.1	12:54	0.1
27	Fri	7:18	8.6	7:47	8.1	1:18	-0.4	1:49	-0.1
28	Sat	8:08	8.9	8:35	8.0	2:07	-0.6	2:41	-0.2
29	Sun	8:55	8.9	9:21	7.7	2:54	-0.6	3:31	-0.1
30	Mon	9:41	8.8	10:07	7.4	3:39	-0.4	4:18	0.1
31	Tue	10:27	8.5	10:55	7.0	4:24	-0.1	5:04	0.5

#### Tide Data for The Savannah River Entrance (Fort Pulaski) November 2023


Da	ite		Hi	gh			Le	w	
Da	lle	AM	ft	РМ	ft	AM	ft	РМ	ft
1	Wed	11:15	8.1	11:44	6.6	5:08	0.3	5:49	0.9
2	Thu			12:05	7.6	5:53	0.7	6:35	1.3
3	Fri	12:37	6.3	12:58	7.3	6:39	1.2	7:23	1.7
4	Sat	1:32	6.1	1:53	7.0	7:30	1.5	8:16	1.9
5	Sun	1:28	6.1	1:46	6.8	7:27	1.8	8:13	2.0
6	Mon	2:22	6.1	2:38	6.8	8:28	1.8	9:08	1.8
7	Tue	3:15	6.3	3:29	6.8	9:28	1.7	9:57	1.6
8	Wed	4:06	6.6	4:18	6.9	10:22	1.5	10:42	1.3
9	Thu	4:54	6.9	5:05	6.9	11:12	1.3	11:24	1.0
10	Fri	5:39	7.3	5:50	7.0	11:58	1.0		
11	Sat	6:21	7.6	6:32	7.0	12:05	0.7	12:43	0.7
12	Sun	7:00	7.8	7:12	7.0	12:45	0.5	1:27	0.6
13	Mon	7:38	8.0	7:51	7.0	1:27	0.3	2:11	0.4
14	Tue	8:16	8.1	8:31	6.9	2:09	0.2	2:55	0.4
15	Wed	8:57	8.1	9:13	6.8	2:51	0.2	3:40	0.4
16	Thu	9:43	8.0	10:01	6.7	3:36	0.2	4:27	0.5
17	Fri	10:36	7.8	10:57	6.5	4:23	0.3	5:16	0.6
18	Sat	11:36	7.6	11:59	6.5	5:15	0.5	6:10	0.7
19	Sun			12:40	7.5	6:13	0.7	7:10	0.8
20	Mon	1:04	6.6	1:43	7.4	7:19	0.8	8:12	0.6
21	Tue	2:08	6.9	2:43	7.4	8:30	0.8	9:13	0.3
22	Wed	3:09	7.3	3:42	7.4	9:39	0.6	10:10	0.0
23	Thu	4:09	7.7	4:39	7.4	10:42	0.4	11:03	-0.3
24	Fri	5:06	8.0	5:34	7.4	11:40	0.1	11:53	-0.5
25	Sat	5:59	8.3	6:25	7.3			12:33	0.0
26	Sun	6:48	8.5	7:13	7.2	12:42	-0.6	1:24	-0.1
27	Mon	7:35	8.5	7:59	7.1	1:30	-0.5	2:12	0.0
28	Tue	8:19	8.3	8:44	6.8	2:15	-0.4	2:58	0.2
29	Wed	9:03	8.0	9:28	6.6	3:00	-0.1	3:41	0.4
30	Thu	9:47	7.7	10:14	6.3	3:42	0.2	4:22	0.7

#### Tide Data for The Savannah River Entrance (Fort Pulaski) December 2023

Da			Hi	gh		Low			
Da	lle	AM	ft	РМ	ft	AM	ft	PM	ft
1	Fri	10:33	7.3	11:03	6.0	4:24	0.5	5:03	1.0
2	Sat	11:22	7.0	11:54	5.9	5:07	0.9	5:44	1.3
3	Sun			12:11	6.7	5:52	1.2	6:28	1.4
4	Mon	12:47	5.8	1:01	6.5	6:42	1.5	7:16	1.5
5	Tue	1:39	5.9	1:51	6.4	7:38	1.6	8:07	1.4
6	Wed	2:30	6.1	2:40	6.3	8:39	1.6	8:59	1.3
7	Thu	3:20	6.3	3:30	6.3	9:39	1.5	9:49	1.0
8	Fri	4:10	6.6	4:20	6.3	10:33	1.2	10:38	0.7
9	Sat	4:58	7.0	5:10	6.4	11:25	0.9	11:25	0.5
10	Sun	5:45	7.3	5:57	6.5			12:14	0.6
11	Mon	6:30	7.6	6:43	6.6	12:12	0.2	1:02	0.3
12	Tue	7:15	7.9	7:28	6.7	12:59	-0.1	1:50	0.1
13	Wed	7:59	8.0	8:13	6.7	1:47	-0.3	2:37	-0.1
14	Thu	8:45	8.1	9:00	6.7	2:34	-0.4	3:24	-0.2
15	Fri	9:35	8.0	9:51	6.7	3:23	-0.4	4:12	-0.2
16	Sat	10:28	7.8	10:47	6.7	4:13	-0.4	5:01	-0.2
17	Sun	11:26	7.6	11:48	6.7	5:05	-0.2	5:53	-0.1
18	Mon			12:25	7.4	6:02	0.1	6:48	0.0
19	Tue	12:50	6.8	1:23	7.1	7:05	0.4	7:46	0.0
20	Wed	1:51	7.0	2:21	6.9	8:14	0.5	8:45	-0.1
21	Thu	2:51	7.2	3:19	6.7	9:22	0.5	9:43	-0.2
22	Fri	3:49	7.4	4:16	6.6	10:26	0.4	10:38	-0.4
23	Sat	4:46	7.6	5:12	6.5	11:24	0.2	11:31	-0.4
24	Sun	5:40	7.8	6:06	6.5			12:18	0.1
25	Mon	6:31	7.8	6:55	6.5	12:21	-0.5	1:08	0.0
26	Tue	7:17	7.8	7:41	6.5	1:09	-0.5	1:54	0.0
27	Wed	8:01	7.7	8:24	6.4	1:55	-0.4	2:38	0.1
28	Thu	8:43	7.6	9:06	6.3	2:38	-0.2	3:18	0.2
29	Fri	9:23	7.3	9:47	6.1	3:19	-0.1	3:55	0.4
30	Sat	10:04	7.1	10:30	5.9	3:59	0.2	4:31	0.5
31	Sun	10:46	6.8	11:16	5.8	4:38	0.5	5:06	0.7







#### Tide Data for The Savannah River Entrance (Fort Pulaski) January 2024

Da			Hi	gh			Lo	w	
Da	lle	AM	ft	PM	ft	AM	ft	PM	ft
1	Mon	11:27	6.3			5:17	0.7	5:42	0.8
2	Tue	12:01	5.6	12:13	6.1	6:02	0.9	6:22	0.8
3	Wed	12:48	5.7	1:00	5.9	6:52	1.2	7:07	0.9
4	Thu	1:36	5.8	1:48	5.7	7:49	1.3	7:57	0.8
5	Fri	2:25	5.9	2:38	5.6	8:50	1.3	8:51	0.7
6	Sat	3:17	6.1	3:32	5.5	9:51	1.1	9:48	0.5
7	Sun	4:13	6.4	4:30	5.6	10:49	0.8	10:45	0.2
8	Mon	5:09	6.8	5:25	5.8	11:44	0.4	11:40	-0.2
9	Tue	6:03	7.2	6:18	6.1			12:36	0.0
10	Wed	6:53	7.6	7:08	6.4	12:33	-0.6	1:26	-0.4
11	Thu	7:43	7.8	7:57	6.7	1:26	-0.9	2:15	-0.7
12	Fri	8:32	8.0	8:47	6.9	2:18	-1.2	3:03	-1.0
13	Sat	9:21	8.0	9:39	7.0	3:09	-1.3	3:50	-1.1
14	Sun	10:12	7.8	10:32	7.0	3:59	-1.3	4:37	-1.1
15	Mon	11:05	7.4	11:30	7.0	4:51	-1.0	5:26	-1.0
16	Tue			12:01	7.0	5:46	-0.6	6:17	-0.8
17	Wed	12:29	7.0	12:58	6.6	6:46	-0.2	7:12	-0.6
18	Thu	1:28	6.9	1:55	6.2	7:51	0.2	8:10	-0.3
19	Fri	2:26	6.9	2:53	5.9	8:59	0.4	9:10	-0.2
20	Sat	3:26	6.8	3:54	5.7	10:06	0.4	10:10	-0.2
21	Sun	4:27	6.8	4:56	5.7	11:06	0.4	11:07	-0.2
22	Mon	5:25	6.9	5:52	5.8			12:00	0.2
23	Tue	6:17	7.0	6:42	5.9	12:00	-0.3	12:49	0.1
24	Wed	7:03	7.0	7:27	6.0	12:49	-0.3	1:34	0.0
25	Thu	7:44	7.1	8:08	6.1	1:34	-0.4	2:14	0.0
26	Fri	8:23	7.0	8:46	6.1	2:17	-0.4	2:51	-0.1
27	Sat	8:59	6.9	9:23	6.1	2:56	-0.3	3:25	0.0
28	Sun	9:35	6.7	9:58	6.0	3:34	-0.2	3:57	0.1
29	Mon	10:11	6.5	10:34	5.9	4:10	0.0	4:29	0.2
30	Tue	10:47	6.2	11:12	5.9	4:47	0.3	5:01	0.3
31	Wed	11:27	5.9	11:53	5.8	5:27	0.5	5:36	0.4

#### Tide Data for The Savannah River Entrance (Fort Pulaski) February 2024

Dr			Hi	gh		Low			
Da	ite	AM	ft	PM	ft	AM	ft	PM	ft
1	Thu			12:10	5.7	6:11	0.8	6:16	0.5
2	Fri	12:39	5.9	12:58	5.5	7:03	1.0	7:04	0.6
3	Sat	1:30	5.9	1:51	5.4	8:04	1.1	8:02	0.6
4	Sun	2:26	6.1	2:49	5.3	9:10	1.1	9:07	0.4
5	Mon	3:29	6.3	3:52	5.5	10:15	0.8	10:13	0.2
6	Tue	4:35	6.6	4:55	5.8	11:15	0.4	11:15	-0.3
7	Wed	5:38	7.1	5:55	6.2			12:11	-0.1
8	Thu	6:34	7.5	6:49	6.7	12:14	-0.8	1:03	-0.6
9	Fri	7:26	7.9	7:41	7.1	1:09	-1.2	1:53	-1.1
10	Sat	8:16	8.1	8:31	7.4	2:03	-1.5	2:41	-1.4
11	Sun	9:04	8.0	9:22	7.6	2:55	-1.7	3:28	-1.6
12	Mon	9:54	7.8	10:14	7.6	3:46	-1.6	4:14	-1.5
13	Tue	10:44	7.4	11:08	7.5	4:36	-1.3	5:01	-1.3
14	Wed	11:38	6.9			5:29	-0.8	5:50	-0.9
15	Thu	12:04	7.3	12:35	6.4	6:26	-0.2	6:43	-0.5
16	Fri	1:02	7.0	1:33	5.9	7:29	0.3	7:41	-0.1
17	Sat	2:01	6.8	2:32	5.6	8:37	0.6	8:44	0.2
18	Sun	3:01	6.6	3:34	5.5	9:44	0.8	9:48	0.3
19	Mon	4:04	6.5	4:37	5.5	10:46	0.7	10:48	0.3
20	Tue	5:04	6.5	5:34	5.7	11:40	0.6	11:42	0.1
21	Wed	5:57	6.6	6:24	6.0			12:26	0.4
22	Thu	6:42	6.8	7:07	6.2	12:30	0.0	1:08	0.2
23	Fri	7:22	6.9	7:46	6.4	1:14	-0.2	1:46	0.1
24	Sat	7:59	7.0	8:22	6.5	1:55	-0.3	2:21	0.0
25	Sun	8:34	6.9	8:55	6.5	2:34	-0.3	2:53	0.0
26	Mon	9:07	6.8	9:27	6.5	3:11	-0.2	3:24	0.0
27	Tue	9:39	6.5	9:57	6.5	3:46	0.0	3:54	0.1
28	Wed	10:12	6.3	10:29	6.4	4:22	0.2	4:25	0.2
29	Thu	10:48	6.0	11:05	6.4	4:59	0.5	4:59	0.3

#### Tide Data for The Savannah River Entrance (Fort Pulaski) March 2024

Da	ite		Hi	gh		Low			
Da	lle	AM	ft	РМ	ft	AM	ft	PM	ft
1	Fri	11:29	5.8	11:51	6.3	5:40	0.7	5:38	0.4
2	Sat			12:18	5.6	6:29	1.0	6:26	0.6
3	Sun	12:45	6.3	1:14	5.5	7:27	1.1	7:25	0.7
4	Mon	1:47	6.4	2:16	5.5	8:35	1.1	8:35	0.6
5	Tue	2:55	6.5	3:22	5.7	9:44	0.9	9:47	0.3
6	Wed	4:06	6.8	4:30	6.1	10:47	0.5	10:54	-0.1
7	Thu	5:13	7.2	5:33	6.7	11:44	-0.1	11:56	-0.6
8	Fri	6:12	7.7	6:30	7.3			12:37	-0.7
9	Sat	7:05	8.0	7:22	7.8	12:53	-1.1	1:27	-1.1
10	Sun	8:55	8.1	9:12	8.2	1:47	-1.4	3:16	-1.4
11	Mon	9:43	8.0	10:02	8.3	3:39	-1.5	4:03	-1.6
12	Tue	10:32	7.7	10:51	8.3	4:30	-1.4	4:48	-1.4
13	Wed	11:22	7.3	11:43	8.0	5:20	-1.1	5:34	-1.1
14	Thu			12:15	6.8	6:11	-0.5	6:22	-0.6
15	Fri	12:37	7.6	1:11	6.3	7:05	0.1	7:14	0.0
16	Sat	1:35	7.2	2:11	5.9	8:04	0.6	8:12	0.5
17	Sun	2:34	6.8	3:10	5.7	9:10	1.0	9:16	0.8
18	Mon	3:34	6.5	4:11	5.6	10:16	1.2	10:22	0.9
19	Tue	4:34	6.4	5:12	5.7	11:18	1.1	11:24	0.9
20	Wed	5:34	6.4	6:09	6.0			12:10	1.0
21	Thu	6:27	6.6	6:58	6.3	12:18	0.7	12:54	0.8
22	Fri	7:12	6.7	7:40	6.6	1:06	0.4	1:34	0.5
23	Sat	7:53	6.9	8:18	6.9	1:50	0.2	2:10	0.4
24	Sun	8:30	7.0	8:54	7.0	2:30	0.1	2:45	0.2
25	Mon	9:05	6.9	9:26	7.1	3:09	0.0	3:18	0.1
26	Tue	9:38	6.8	9:56	7.1	3:47	0.0	3:50	0.1
27	Wed	10:10	6.6	10:25	7.1	4:23	0.1	4:22	0.2
28	Thu	10:42	6.4	10:56	7.0	4:59	0.3	4:55	0.3
29	Fri	11:17	6.1	11:32	6.9	5:37	0.5	5:31	0.4
30	Sat	11:59	6.0			6:18	0.8	6:12	0.6
31	Sun	12:19	6.8	12:51	5.8	7:06	1.0	7:01	0.7

#### Tide Data for The Savannah River Entrance (Fort Pulaski) April 2024

De	ate		Hi	gh			Lo	w	
Da	lle	AM	ft	РМ	ft	AM	ft	РМ	ft
1	Mon	1:17	6.7	1:51	5.8	8:04	1.1	8:03	0.8
2	Tue	2:23	6.7	2:55	5.9	9:10	1.1	9:14	0.8
3	Wed	3:32	6.8	4:02	6.2	10:17	0.9	10:28	0.5
4	Thu	4:41	7.1	5:09	6.7	11:20	0.4	11:36	0.1
5	Fri	5:48	7.4	6:12	7.3			12:17	-0.1
6	Sat	6:47	7.7	7:09	7.9	12:38	-0.4	1:10	-0.6
7	Sun	7:41	7.9	8:01	8.4	1:36	-0.8	2:00	-1.0
8	Mon	8:32	7.9	8:51	8.7	2:30	-1.1	2:49	-1.3
9	Tue	9:20	7.8	9:40	8.8	3:23	-1.1	3:36	-1.3
10	Wed	10:09	7.5	10:28	8.6	4:13	-1.0	4:23	-1.1
11	Thu	10:59	7.1	11:18	8.2	5:03	-0.7	5:09	-0.7
12	Fri	11:52	6.6			5:52	-0.2	5:57	-0.1
13	Sat	12:10	7.7	12:49	6.2	6:42	0.4	6:47	0.4
14	Sun	1:06	7.2	1:48	6.0	7:37	0.9	7:43	0.9
15	Mon	2:05	6.8	2:46	5.8	8:37	1.3	8:46	1.3
16	Tue	3:02	6.5	3:43	5.9	9:39	1.4	9:51	1.4
17	Wed	3:58	6.4	4:40	6.0	10:37	1.4	10:52	1.3
18	Thu	4:53	6.4	5:34	6.2	11:28	1.2	11:47	1.1
19	Fri	5:45	6.5	6:23	6.6			12:12	1.0
20	Sat	6:33	6.6	7:06	6.9	12:35	0.9	12:51	0.7
21	Sun	7:16	6.7	7:46	7.2	1:20	0.6	1:29	0.5
22	Mon	7:56	6.8	8:22	7.4	2:02	0.4	2:05	0.4
23	Tue	8:33	6.7	8:55	7.5	2:43	0.3	2:41	0.3
24	Wed	9:08	6.6	9:26	7.5	3:22	0.3	3:17	0.3
25	Thu	9:42	6.5	9:58	7.5	4:01	0.3	3:53	0.3
26	Fri	10:17	6.3	10:32	7.4	4:40	0.4	4:31	0.3
27	Sat	10:56	6.2	11:13	7.3	5:20	0.5	5:11	0.4
28	Sun	11:42	6.1			6:03	0.7	5:56	0.6
29	Mon	12:04	7.2	12:37	6.0	6:52	0.8	6:49	0.7
30	Tue	1:05	7.1	1:39	6.1	7:48	0.8	7:50	0.8





Awards

EST. 2008



877.552.7238 Fax: 912.355.1007

pics@classiccraftdental.com

2807 Roger Lacey Drive Ste. B Savannah, GA 31404

www.classiccraftdental.com

in.

©2023 CLASSIC CRAFT DENTAL LABORATORY

5

 $\times$ 

0

#### SAVANNAH SPORT FISHING CLUB PERPETUAL TROPHIES

#### Angler of the Year TED DARVOE TROPHY

Ted Darvoe was a real pioneer of Gulf Stream fishing off the coast of Savannah. Aboard his infamous "C-Pad," Ted was one of the first fishermen to make the 70-plus mile trip to the Stream on a regular basis. He developed many of the techniques that are still used to this day for fishing the Stream. Perhaps Ted's greatest attribute was his unselfishness in sharing all he had learned about Blue Water fishing with Club members.

#### Skipper of the Year NEIL MINGLEDORFF TROPHY

Although the Skipper of the Year trophy has been around since 1971, it was renamed in Neil's honor in 1999. Neil was instrumental in organizing the Club, and served as its first president, in 1967. He was a Charter member and an Honorary member at the time of his death in 1998. Neil was also the first recipient of the Skipper of the Year Trophy in 1971.

#### CAPTAIN BOBBY HAINES MEMORIAL TROPHY

This trophy was established to recognize the top skipper in the club's original Billfish Tournament. It is now awarded to the top skipper in the Blue Water division of the annual Blue Water Tournament. Bobby Haines was the Captain aboard Bob Minis's "Lavango IV" from West Palm Beach, Florida. He was instrumental in introducing different fishing techniques from South Florida to our club and the Savannah area. The Club viewed him as a pioneer of sportfishing during its early years.

#### Young Angler of the Year

#### THE WOODY WOODWARD MEMORIAL TROPHY

Woody was one of the organizers of the first Young Anglers Tournament in 1983. He continued to promote youth recognition to the level it is today. Woody was the Club's ninth President during the years 1984-1985. His memorial trophy was presented to the Club by a group of members who often fished with Woody. The Woody Woodward Trophy was first presented to Ben Wall, in 1996.

#### ROSALIND DEMERE MEMORIAL TROPHY

Rosalind Demere was an enthusiastic, competitive "powderpuffer" who enjoyed fishing among the lady anglers. She chaired the Powder Puff Tournament when her husband, Rob, was president of the club. The trophy was given in memory of Rosalind by a group of ladies who admired her enthusiasm. This trophy is awarded to the top anglers in the ladies' annual Powder Puff Tournament.

#### JAMES LYNAH PERPETUAL TROPHY

The James Lynah Perpetual Trophy is presented annually to The Savannah Sport Fishing Club Participant of the Year. The basis for nomination will be participation in SSFC events, tournaments, weigh-ins, attendance at general meetings, assisting as a volunteer and enjoying the social aspects of our club activities. This is an individual award and not a boat or crew award. Current sitting board and executive committee members are ineligible to win this award.

#### 2022 ANNUAL AWARD RECIPIENTS

#### ANGLER OF THE YEAR - DARVOE TROPHY

1975	Bruce Greene
1976	Calvin D. Palmer
1977	S. Lloyd Newberry
1978	Bruce W. Greene, Jr.
1979	John G. Tyson, Sr.
1980	Ike C. Howell
1981	Robert M. Boyette
1981	Thomas J. Ryan, III
1982	Joe W. Buckhaults
1983	Richard A. Slack
1984	George Richter
1985	Susan Williams
1986	Dennis Hoffman
1987	Dr. W.W. Buckhaults
1988	Frank Lee
1989	Mike Sloan
1990	Herb Baker
1991	Mike Sloan
1992	Tommy Connolly
1993	Ray Darley
1994	Jim Austin
1995	Don Arpin
1995	Jim Austin
1996	Larry Austin
1997	Duane Eurek
1998	Tommy Connolly
1999	Duane Eurek
2000	Richard DeBorde
2001	William P. McCuen, Jr. and Carl C. Poythress, Co-Champions
2002	Dr. W. W. Buckhaults
2003	Arthur Hay, Jr.
2004	R.J. Schmelter

2005	Duane Eurek
2006	Mike Dodd
2007	Duane Eurek and Steve Schmelter
2008	RJ Schmelter
2009	David Adams and RJ Schmelter
2010	Chris Mercer
2011	Mitch Pennington
2012	Mitch Pennington
2013	RJ Schmelter and Shelby Myrick
2014	Mitch Pennington
2015	Austin Garrett
2016	Michael Schubert
2017	Bruce Greene, Jr.
2018	Bruce Greene, Jr.
2019	Bruce Greene, Jr.
2020	Gary Wammock
2021	Christopher Lain, Jr.
2022	Nick Tootle

#### SKIPPER OF THE YEAR - NEIL MINGLEDORFF TROPHY

1971 - Neil Mingledorff 1973 - Arthur T. Fleming 1975 - Bruce W. Greene 1976 - Bruce W. Greene 1977 - Bruce W. Greene 1978 - Bruce W. Greene 1979 - Bruce W. Greene 1980 - Robert W. McCallar 1981 - Dr. W.W. Buckhaults 1982 - Joe W. Buckhaults 1983 - Robert A. Grotheer 1984 - Thorn Gillins 1985 - Sandy Dixon 1986 - Dennis Hoffman 1987 - Dr. W.W. Buckhaults 1988 - Charlie Kilpatrick 1989 - Mike Sloan 1990 - Herb Baker 1991 - Mike Sloan 1992 - Mark Hollingsworth 1993 - Mike Sloan 1994 - Larry Austin 1995 - Duane Eurek 1996 - Burke Wall 1997 - Duane Eurek 1998 - Tommy Connolly

TARPON SANSHI FISH'N FOOL FISH'N FOOL FISH'N FOOL FISH'N FOOL FISH'N FOOL ALIBI KITTEN MARJOE MISS VISTA STICKER L'IL MAN **GREAT WHITE** KITTEN FISH FINDER NUMBERS ONLY FIRST LADY NUMBERS ONLY SANDBAR NUMBERS ONLY RIVER RAT SURE STRIKE TRASH MAN SURE STRIKE GREENWING

1999 - Duane Eurek 2000 - W.W. Buckhaults Burke Wall (tie) 2001 - William P. McCuen, Ir. 2002 - W. W. Buckhaults Burke Wall (tie) 2003 - W. W. Buckhaults 2004 - Steve Schmelter 2005 - Steve Schmelter 2006 - Steve Schmelter 2007 - Steve Schmelter 2008 - Steve Schmelter 2009 - Jim Sheffield 2010 - Mitch Pennington 2011 - Iim Sheffield 2012 - Steve Schmelter 2013 - RI Scmelter 2014 - Fred Buck Burke Wall (tie) Adam Schwartz (tie) 2015 - O.C. Welch III 2016 - Frank Boyd/ OC Welch 2017 - Bruce Greene, Ir. 2018 - Bruce Greene, Jr. 2019 - Bruce Greene, Jr. 2020 - Frank Boyd 2021 - RI Schmelter 2022 – Frank Boyd

SURE STRIKE KITTEN TRASH MAN TECHNIQUE KITTEN TRASH MAN KITTEN SLAMMER II SLAMMER II SLAMMER II SLAMMER II SLAMMER II SANDFLY CREEK PIRATE SANDFLY SLAMMER II SLAMMER II SEA BREEZE TRASH MAN CANNIBAL EYES LONESOME DOVE V LONESOME DOVE V ANOTHER FOOL ANOTHER FOOL ANOTHER FOOL LONESOME DOVE V WAR WOLFE

#### CAPTAIN BOBBY HAINES MEMORIAL TROPHY

1979	Richard L. Glendye, Jr.
1980	Richard L. Glendye, Jr.
1981	Terri A. Jones
1982	Ralph H. Vick, Sr.
1983	Capt. John Jameson
1984	Crawford Baker
1985	Sandy Dixon
1986	O.T. Smith
1987	John Phillips
1988	Ray Crawley
1989	Michael Fleming
1990	James Bond, III
1991	Jack Oswald
1992	Gene Sauers
1993	Gene Sauers
1994	Gene Sauers

1995	Joe Dillon
1996	John Bradshaw
1997	Éric Traub
1998	Barney Portman
1999	Ronnie Chambers
2000	Stan Strickland
2001	Thomas McCook
2002	Joe Moore
2003	Jo Jo Joachimowski
2004	Donnie Arpin
2005	Eddie Perry
2006	O.C. Welch / Frank Boyd
2007	Jim Sheffield
2008	Bill Baker
2009	Jim Sheffield
2010	Aaron Bibby
2011	Aaron Bibby
2012	Burke Wall
2013	Shelby Myrick
2014	Burke Wall
2015	Burke Wall
2016	Burke Wall
2017	Justin Harvey
2018	Shelby Myrick
2019	Geno Sauers
2020	Shelby Myrick
2021	Billy Groves
2022	Zach Adams
	WOODY WOODWARD MEMO
	YOUNG ANGLER OF TH
1996	Ben Wall
1997	Tommy Williams, Jr.
1998	Allyson Eurek
1999	Ben Wall
2000	Hunter Brigdon
2001	Kevin Arpin
2002	Trey Lynah
2003	Allyson Eurek
2004	Griff Griffin
2005	Thomas Koncul
2006	Thomas Koncul
2007	Griff Griffin
2008	Nate Hickey
2009	Griff Griffin and A.I. Hickey

#### ORIAL TROPHY HE YEAR

- 2009 Griff Griffin and A.J. Hickey

2010	A.J. Hickey
2011	Catherine Moore
2012	Regan Sadowski
2012	

- 2013 Catherine Moore 2014 Griffin Simmons
- 2015 Jack Flatham
- 2016 Ben Hall
- 2017 Graham Schubert
- 2018 Graham Schubert
- 2019 Andrew Brown
- 2020 Fischer Valbuena
- 2021 Fischer Valbuena
- 2022 Fischer Valbuena

#### ROSALIND DEMERE MEMORIAL TROPHY POWDER PUFF WINNERS

1986	Jane Greene
1987	Kathy Buckhaults
1988	Jane Greene
1989	Jane Greene
1990	Mary Ann Lynah
1991	Virginia Broderick
1992	Jane Greene
1993	Nita Meeks
1994	Terri Eurek
1995	Jane Greene
1996	(I)Linda Moore, (A)Robin Pullen, (B)Jessica Lynah, (C)
	Rebecca Wesley
1997	Mother Nature
1998	(I)Janice Hoffman, (A)Donna Austin, (B)Chandra Moore,
	(C) Stephanie Ramey
1999	(I)Jean Hester, (A)Jennifer Walsh, (B)Terri Eurek,
	(C)Jane Greene
2000	(I) Kathy Long, (A) Erin Thompson, (B) Terri Eurek,
	(C) Ann Smith
2001	(I) Judy McDougal, (A) Terri Eurek, (B) Cindy Lynah,
	(C) Virginia Broderick
2002	(I) Rosemary Kilpatrick, (A) Brook Daley, (B) Terri Eurek,
	(C) Stacey Farrell
2003	(I) Debbie Cannon, (A) Judy McDougal,
	(B) Virginia Broderick, (C) Trish Arpin
2004	(I) Ann Anderson, (A) Pat Anderson,
	(B) Kerri Schmelter, (C) Doris Mobley
2005	(I) Debbie Cannon, (A) Judy McDougal, (C) Doris Mobley
2006	(I) Debbie Cannon, (A) Mandy Beggs, (B) Doris Mobley,

200 <b>-</b>	(C) Lucy Fonesca	
2007	(I) Debbie Cannon, (A) Leigh Martin, (B) Carrie Lee,	
	(C) Layla Brinson	
2008	(I) Debbie Cannon, (A) Helen Bosvik, (B) Regan Thorton	
	(C) Lydia Yates	
2000		
2009	(I) Margaret Austin (A) Leah Bailey (B) Laura Burch	
	(C) Susan Daly	
2010	(I) Alana Smith (A) Jannelle Rabe (C) Teresa Cusatis	
2011	(I) Katie Kellogg (A) Kelly Pennington (B) Kerri Schmelter	
2011	(C) Karen Simmons	
2012		
2012	(I) Emily Knighton	
	(C) Theresa Cosatis	
2013	(I) Katie Kellogg	
2014	(I) Kelly Smith (A) Kelly Schubert	
2011		
2015	(B) Leah Bailey (C) Susan Daly	
2015	(I) Micah Valbuena (A) Keri Schmelter	
	(B) Erin Weiniewitz (C) Kelly Wall	
2016	(I) Whitney Fritts (A) Jessica Pace	
	(B) Emily Groover (C) Alana Groose	
2017		
2017	(I) Alana Grosse (A) Jessica Pace	
	(B) Molly Coomer (C) Kelly Wall	
2018	(I) Layla Brinson (A) Kelly Schubert (B) Jennifer Dent	
	(C) Teresa Cusatis	
2019	(I) Alana Grosse (A) Krista Maag (B) No weigh ins	
2015		
	(C) Kathryn Myrick	
2020	N/A	
2021	(I) Kerri Schmelter, (C) Heather Phillips	
2022	(I) Faithe Johnson, (A) Katie Broderick (B) Grace Moore	
	(, , , ( , ,	
JAMES LYNAH MEMORIAL TROPHY		
2007		
2007	Mike Smith	
2008	Larry Austin	
2009	Roger Calvert	
2010	Randy West	
2011	Mike Smith	
2012	Steve Schmelter	
2013	Michelle Bazemore	
2014	Lindsay Buck	
2015	Paige Śmoak	
2016	Jessica Pace	
2017	Duane Eurek	
2018	Heather Kellogg	
2019	Mary Buck	
2020	Cancelled – Covid 19	
2021	Stacey Horner Carter	
2022	Mic Sweeny	

#### INSHORE ANGLER OF THE YEAR

1991	Paul Tuttle
1992	Lysa McCullough
1993	Áike McCullough
1994	Tony Noles
1995	Guy Hoffman
1996	Bob Moore
1997	Guy Hoffman
1998	Charlie Kilpatrick
1999	Beau Lynah
2000	Jimmy Cannon
2001	Brent McCullough
2002	Jimmy Cannon
2003	Brent McCullough
2004	Jackie Johnson
2005	Brent McCullough
2006	Jimmy Cannon
2007	Jimmy Cannon
2008	Charlie Kilpatrick
2009	Brent McCullough
2010	Mike Smith
2011	Brent McCullough
2012	Mike Smith
2013	Mike Smith/Doug Kellogg
2014	Mike Smith
2015	Mike Smith
2016	Mike Smith



PROJECT MANAGEMENT AND PROCESS ENGINEERING SERVICES FOR: PROCESS UPGRADES/EXPANSIONS PROCESS AUTOMATION ENVIRONMENTAL/WATER TREATMENT FACILITIES/LABORATORIES UTILITIES

> David Hickey, P. E. 912-484-3061 DHCKEY@KEYCONTACTING.COM

2017Mike Smith2018Phillip Johnson2019Mike Smith2020Mike Smith2021David Reddick2022TJ Ryan

#### INSHORE SKIPPER OF THE YEAR

1991 Paul Tuttle 1992 Mike McCullough 1993 Mike McCullough 1994 Steve Miller Guy Hoffman 1995 1996 Bob Moore 1997 Guy Hoffman 1998 Charlie Kilpatrick 1999 Beau Lynah 2000 Jimmy Cannon 2001 Charlie Kilpatrick 2002 **Jimmy Cannon** 2003 **Jimmy Cannon** 2004 Jackie Johnson 2005 Jimmy Cannon Brent McCullough 2006 2007 Jackie Johnson 2008 Jimmy Cannon Brent McCullough 2009 2010 Charlie Kilpatrick 2011 Brent McCullough 2012 Mike Smith 2013 Mike Smith 2014 Mike Smith 2015 Gary Sadowski 2016 Mike Smith 2017 Gary Sadowski 2018 Keith Gladin Gary Sadowski 2019 David Valbuena 2020 2021 Del Love

2022 Phillip Johnson

Sunday Service Good Vibrations Good Vibrations Miller Time Izzit Captain's Pride Izzit Fish Finder Ocean Lynah Gone to China **Fish Finder** Gone to China Gone to China Next Gone to China Next Kickback Gone to China Miss Carlisle Fish Finder Miss Carlisle Reel Deal Reel Deal Reel Deal Flotsam Reel Deal Flotsam Luv N It Flotsam Double Down Muddy Feet

#### 2022 CHAMPIONSHIP STANDINGS

#### Angler (Offshore Area A)

1st Robert Hale 2nd John Foster Dail 3rd Matt Hecht

Angler (Offshore Area B) 1st Chris Garrett 2nd 3rd

Angler (Offshore Area C) 1st Nick Tootle 2nd Preston Andrews 3rd

Angler (Inshore)

- 1st TJ Ryan
- 2nd Mike Smith
- 3rd Marion Harkleroad

#### Young Angler

- 1st Fischer Valbuena
- 2nd Kathryn Ryan
- 3rd Andrew Brown

#### Boat (Offshore Area A)

- 1st No Bueno 2nd Easy Rider
- 3rd Another Fool

#### Boat (Offshore Area B)

1st Reel Grace 2nd Lonesome Dove 3rd

#### Boat (Offshore Area C)

1st Lonesome Dove 2nd License to Chill 3rd

#### <u>Boat (Inshore)</u>

- 1st Show N Tail
- 2nd Reel Diamonds
- 3rd April's Fool



#### ARTIFICIAL TOURNAMENT JANUARY 22, 2022

Boat 1st: "Knot Me" 2nd: "My Way" 3rd : "Salt Cured" <u>Captain</u> Mike Kellogg John Middleton Rob Brown

#### SHAKEDOWN/ GENERAL TOURNAMENT #1 MARCH 26, 2022

#### Angler (Area I)

<u></u>	<u> </u>	<u>x 1/</u>
1st	Rob E	Brown
	Mike	
3rd	Philip	) Johnson
1st Yo	outh	Andrew Brown
2nd Y	′outh	Henry Holton
3rd Y	outh	Fischer Valbuena

Boat (Area I)

Dout	(/ licu l)
1st	No Bueno
2nd	Reel Deal
3rd	Salt Cured

#### GENERAL TOURNAMENT #2 APRIL 9, 2022

Angler (Area I) 1st Marion Harkrlroad 2nd Mike Smith 3rd TJ Ryan 1st Youth Fischer Valbuena 2nd Youth Andrew Brown Boat (Area I) 1st No Bueno 2nd Reel Diamonds 3rd Double Down

#### GENERAL TOURNAMENT #3 AUGUST 13, 2021

#### Angler (Area I)

1st	TJ Ryan Bobbie Evans
2nd	Bobbie Evans
3rd	Bill Bradley

#### Angler (Area A)

1st	Matt Hecht
2nd	Robert Hale
3rd	Sean Duggan

#### Angler (Area C)

1st Nick Tootle 2nd Jim Taylor 1st Youth Fischer Valbuena <u>Boat (Area I)</u> 1st Show N Tail 2nd Go With It 3rd Reel Diamonds

Boat (Area A) 1st Lunch Money 2nd No Bueno 3rd Big Boat

Boat (Area C) 1st Lonsome Dove

#### BLUEWATER TOURNAMENT MAY 15-21, 2022

1st Boat: Miladi 2nd Boat: Hoss 3rd Boat: Lonesome Dove

#### POWDER PUFF TOURNAMENT JUNE 5, 2022

Angler (Area I)

- 1st Faithe Johnson (10.5 lbs)
- 2nd Kathryn Ryan (9.5 lbs)
- 3rd Alana Grosse (9.1 lbs)

Angler (Area A)

1stGrace Moore (28.25 lbs)2ndMary Banes Greene (26.65 lbs)3rdErin Wienientz (17.9 lbs)

Angler (Area B)

- 1st Katie Broderick (9.0 lbs)
- 2nd Virginia Broderick (2.45 lbs)

#### GENERAL TOURNAMENT #4 JUNE 18, 2022

#### Angler (Area I)

1stBrooks Bradshaw2ndPhillip Johnson3rdTJ Ryan1st YouthFischer Valbuena2nd YouthEllie Kate Schubert

### Boat (Area I)

1st No Name 26 2nd Reel diamonds 3rd Show N Tail

#### Angler (Area A)

- 1st Rutherford Caivns
- 2nd Krista Broderick
- 3rd Mike Kellogg

Boat (Area A)

- 1st Easy Rider
- 2nd Out Numbered
- 3rd Knot Me

#### YOUNG ANGLERS TOURNAMENT JULY 9, 2022

Insho	<u>re (7-Under)</u>	Insho	<u>re (8-10 yrs)</u>	Inshor	<u>e (11-14 yrs)</u>
1st	Henry Kellogg	1st	Ryder Ćallahan		Kathryan Ryan
2nd	Grant Buck	2nd	Ames Grosse	2nd	Ascher Valbuena
3rd	William Schubert	3rd	Asher Grosse	3rd	Fischer Valbuena

Area E	<u>(7-Under)</u>
1st	Taylor Shantz
2nd	Weston Shantz

Area B (8-10 yrs) Brodey Buttimer 1st

Area B (11-14 yrs) Sam Eades 1st 2nd lones Lane Aider Walsh 3rd

Largest Redfish: Largest Flounder: Largest Trout: Largest Whiting: Largest Red Snapper Largest Black Sea Bass Largest Kingfish

Ryder Callahan Ascher Valbuena Kathryan Ryan Aubrey Van Sickler Sam Fades **Jones Lane** Fen Wammock

#### **GENERAL TOURNAMENT #5** AUGUST 14, 2021

Angler (Area I) Mike Smith 1st 2nd Kathryn Ryan 3rd Bill Bradley 1st Youth Kathryan Ryan

Angler (Area A)

1st Iohn Foster Dail Wynn Denard 2nd 3rd Bruce Greene

Angler (Area B) 1st Chris Garrett

#### Angler (Area C)

Gage Rountree 1st 2nd Preston Andrews Boat (Area I) Reel Deal 1st Reel Diamonds 2nd Rent Roll 3rd

Boat (Area A) 1st No Bueno EZ Side 2nd Another Fool 3rd

Boat (Area B) **Reel Grace** 1st 2nd Lonesome Dove

Boat (Area C) 1st License to Chill

#### **GREENWATER TOURNAMENT** AUGUST 14, 2021

Heaviest Kingfish Heaviest Spanish Mackerel Heaviest Amberjack

Reel Grace (15.30 lbs) Another Fool (4.05 lbs) Reel Grace (5.40 lbs)

#### **GENERAL TOURNAMENT #6 SEPTEMBER 18, 2021**

Angler (Area I) TJ Ryan 1st 2nd Joey Rentiers Kathryn Ryan

3rd

Boat (Area I) 1st Aprils Fool Show N Tail 2nd 3rd **Reel Diamonds** 

### We supply all your party needs!

Waterslides Dry Slides Obstacle Courses Mini Games Slip N Slides Tents

Chairs Concessions

Tables

Bungee Runs

SHANE 912-657-6759

TRISTAN 912-856-8121 tminflatables@gmail.com hoppinginflatables.com

hoppinginflatables.com





Simply World Class

Over a quarter of a century experience in the import / export industry, JIT offers world class warehousing, trucking, ship side delivery, intermodal services, specialty hauling, crane services, x dock, escort and so much more. Offering stateof-the-art warehouses and rail complexes to meet all your logistic needs. JIT is your Turn Key, Just – In – Time operator. Call us at (912) 201-0050 or (866) 522-2200.





Records

Line					
Classes	Date	Angler	Weight	Boat	Skipper
AMBERJ	ACK				
8 12 16 20 30 50 80 Wire	04/24/93 08/18/84 07/21/84 04/06/86 06/20/09 08/01/73 09/15/84	Bruce Eurek Joe Rochefort Mary Gene Murphy Rich Hill RJ Schmelter Charles W. Ham Ann Gillins	24 lb 2 oz 42 lb 8 oz 44 lb 4 oz 65 lb 60lbs 0oz 49 lb 8 oz 55 lb 5 oz	Sure Strike Sticker Sanshi La-Z-Boy Early Bird Roofie Sticker	Duane Eurek Thorn Gillins A. T. Fleming Richard Collins Jay Ryczkowski Emerson Ham Thorn Gillins
BARRAC	CUDA				
8 12 16 20 30 50 80 Wire	06/23/07 06/23/07 07/20/85 08/24/85 08/19/17 10/22/00 09/18/77 09/17/09	R.J. Schmelter Kerri Schmelter Maria Buckhaults Joe Buckhaults Dell Love Duane Eurek W. J. Teston Faan Hartzer	16 lb 1 oz 19 lb 14oz 21 lb 8 oz 28 lb 9 oz 37 lb 11.2 oz 35 lb 4 oz 23 lb 12 oz 36lbs 1.6oz	Slammer II Slammer II Split Shot Marjoe Another Fool Fish'n Fool Kitten Fish 'n Fool	Steve Schmelter Steve Schmelter Woody Woodward Joe Buckhaults Bruce Greene, Jr. Bruce Greene W. W. Buckhaults Shelby Myrick IV
BASS, BI	ack Sea				
8 12 16 20 30	10/08/84 05/19/85 05/19/95 04/05/86 04/05/86	Ike Howell Thorn Gillins Robert Buckhaults W. W. Buckhaults Robert Grotheer	1 lb 4 oz 1 lb 15 oz 1 lb 8 oz 3 lb 8 oz 3 lb 12 oz	Kitten Kitten Kitten Kitten Miss Vista	W. W. Buckhaults W. W. Buckhaults W. W. Buckhaults W. W. Buckhaults Robert Grotheer
BASS, Striped					
8 12 16 20 30 50	06/04/94	Steve Miller	4 lb	Miller Time	Steve Miller

## SAVANNAH SPORT FISHING CLUB LINE CLASS CLUB RECORDS

Line Classes	Date	Angler	Weight	Boat	Skipper		
BLUEFIS	Н						
8 12 16 20 30 50	10/04/08 04/24/93 05/21/83 04/18/81 04/11/81 04/01/78	Brent McCullough Bruce Eurek Robert Buckhaults Frank Streiff W. W. Buckhaults Woody Woodward	4 lb 5 oz 9 lb 12 oz 10 lb 14 lb 4 oz 13 lb 12 oz 15 lb 8 oz	Gone to China Sure Strike Marjoe Dead Ringer Mad T Judy-Judy	Brent McCullough Duane Eurek Joe Buckhaults Mike McCullough W. W. Buckhaults Darvin Nease		
BONITO	, Atlantic						
8 12 16 20 30	08/20/83 06/28/80	lke Howell lke Howell	6 lb 8 oz 2 lb 8 oz	Sticker Kitten	Thorn Gillins W. W. Buckhaults		
COBIA							
8 12 20 30 50 80 Wire	04/28/85 05/16/92 10/14/00 5/22/10 05/29/82 05/22/71 09/04/82	Wistar Lewis Richard DeBorde Trey Thompson Mitch Pennington Baxter McCreery Charles W. Ham Thorn Gillins	9 lb 14 oz 22 lb 6 oz 46 lb 8 oz 49 lbs 1 oz 55 lb 60 lb 11 lb 10 oz	Big Whaler Kitten New Brooms Creek Pirate El & Em Roofie Sticker	Wistar Lewis W. W. Buckhaults Rick Wesley Mitch Pennington El Sims Charles W. Ham Thorn Gillins		
DOLPHI	N						
8 12 16 20 30 50 80 Wire	07/16/83 06/30/76 06/06/87 07/14/94 05/15/93 05/31/80 05/18/08 06/27/98	Bill Dowell S. L. Newberry W. W. Buckhaults Josh McKenzie Mike Rubadue Herb Eubanks Mason Heidt Rebecca Wesley	9 lb 5 oz 31 lb 20 lb 44 lb 14 oz 40 lb 2 oz 56 lb 8 oz 66 lb 13 oz 38 lb 5 oz	Obsession Fish 'N Fool Kitten Dog Daze Resolute Four K's Miss Lilla New Brooms	Bill Dowell Bruce Greene W. W. Burkhaults Joe McKenzie Ernie Rubadue Roy Woods Bill Baker Rick Wesley		
DRUM, I	DRUM, Black						
8 12 16 20 30 50	06/02/18 10/03/02 05/14/94 08/09/08 4/17/10 08/09/08	Kelly McKee Smith Jimmy Cannon Tony Noles Dave Hickey Guy Hoffman Charlie Kilpatrick	3 lb 4 oz 6 lb 4 oz 2 lb 6 oz 9lb 6 oz 10lbs 7oz 8 lb 13 oz	Fishing Chicks Gone to China Summer Fun Get the Net Early Bird Fishfinder	Deann Sadowski Jimmy Cannon Tony Noles Dave Hickey Charlie Kilpatrick Charlie Kilpatrick		

Line Classes	Date	Angler	Weight	Boat	Skipper
DRUM,	Red				
8 12 16 20 30 50	10/24/86 05/16/92 05/03/87 10/20/85 10/18/87 04/05/86	Wistar Lewis Mark Hollingsworth Wistar Lewis Tommy Connolly Wistar Lewis Ray Phillips	26 lb 1 oz 29 lb 33 lb 12 oz 38 lb 34 lb 3 oz 26 lb 4 oz	Wigeon Sandbar Ay-Mon Sandbar Wigeon Slo-n-Ez	Wistar Lewis Mark Hollingsworth* Frank Streiff Mark Hollingsworth* Wistar Lewis Ray Phillips
FLOUNI	DER, Summer				
8 12 16 20 30	07/24/04 09/22/07 10/13/92 10/2/21 04/22/17	Brent McCullough Jimmy Cannon James S. Bond III David Valbuena Ted Moore	2 lb 13 oz 6 lb 7 oz 7 lb 8 oz 9lb 7 oz 6 lb 14.4 oz	Gone to China On the Go Double Down Another Fool	Brent McCullough Jimmy Cannon Dave Sherman David Valbuena Bruce Greene, Jr.
GROUP	ER, All				
8 12 16 20 30 50 80 Wire	10/17/01 04/05/86 05/10/05 04/09/07 04/07/86 08/09/08 06/14/86	Brent McCullough Dave Sherman Steve Schmelter Steve Schmelter Joyce Richards Steve Fabrizio Byron Willingham	2 lb 8 oz 2 lb 9 oz 19 lb. 0 oz 21 lb 0 oz 20 lb 34 lb 11 oz 17 lb 12 oz	Gulfstream III Slammer II Slammer II Ollie Three Another World	Brent McCullough Jim Bond Steve Schmelter Steve Schmelter Ed Richards Archie Morris
JACK, Cr	evalle				
8 12 16 20 30 50	06/11/86 06/08/89 07/02/83 08/03/92 07/19/75	Maria Buckhaults Walter H. Strong, III Charles Kilpatrick, Jr. David Carson Betty Myrick	7 lb 11 oz 8 lb 2 oz 9 lb 6 oz 31 lb 3 oz 10 lb 8 oz	Kitten Little Buddy Escape Medicine Man Kitten	W. W. Buckhaults Joe Sadler Charles Kilpatrick David Carson W. W. Buckhaults
MACKEREL, King					
8 12 16 20 30 50 80 Wire	06/04/94 04/27/85 04/27/85 05/23/83 04/28/84 07/05/82 07/23/84 09/17/83	Jim Austin Tyler Bond David Sherman Lewis Hazel Kelly Woodward Jamie Waldhour Case Laughlin Scott Lewis	21 lb 6 oz 30 lb 8 oz 50 lb 4 oz 59 lb 8 oz 38 lb 4 oz 46 lb 3 oz 48 lb 33 lb 5 oz	River Rat Gulfstream III Gulfstream III Gulfstream III Split Shot Supervision II Miss Judy Too Wahoo	Larry Austin Jim Bond Jim Bond Jim Bond Woody Woodward Mark Deloach Judy Helmey Wistar Lewis

Line Classes	Date	Angler	Weight	Boat	Skipper
MACKER	EL, Spanish				
8 12 16 20 30 Tie	08/08/87 07/16/87 08/08/87 06/21/98 06/14/08 07/06/85	W. W. Buckhaults Paul Glenn W. W. Buckhaults Jeff Rubadue Ricky Friedenberg Janie Roberts	3 lb 9 oz 7 lb 2 oz 1 lb 15 oz 5 lb 4 oz 6 lb 13 oz 6 lb	Kitten Ballyhoo Kitten Kinome Runnin Late Antares II	W. W. Buckhaults Paul Glenn W. W. Buckhaults Jeff Brown Ricky Friedenberg Richard Grant
MARLIN	, Blue				
8 12 16 20 30 50 80 Wire	05/02/71 06/20/85	John Porter John Howard	210 lb 491 lb 8 oz	Crème De Mint L'il Man	Herbert Skinner Sandy Dixon
MARLIN	, White				
8 12 16 20 30 50 80 Wire	06/23/84 06/20/82	Bobby Boyette Pat Hahn	42 lb 3 oz 43 lb	Sanshi Sanshi	Michael Fleming Arthur Fleming
SAILFISH	1				
8 12 16 20 30 50 80 Wire	07/16/77 08/06/77 05/31/80 08/26/73	Tomas Ewaldsen S. L. Newberry Willie Fields Leopold Adler, II	45 lb 12 oz 42 lb 8 oz 41 lb 8 oz 51 lb 8 oz	Sanshi Fish 'N Fool Madam P Sweet Potatoe	Arthur Fleming Bruce Greene Barnard Portman Lee Adler, II
SEATRO	UT, Spotted				
8 12 16 20 30	09/22/07 10/03/02 03/31/07 08/08/04 05/28/05	Jackie Johnson Brent McCullough Jimmy Cannon Jimmy Cannon Brent McCullough	4 lbs 0oz 3 lb 4 oz 3 lbs 11oz 6 lb 13 oz 4 lb. 12 oz.	Gone to China Next Gone to China Gone to China Gone to China	Jimmy Cannon Brent McCullough Jimmy Cannon Jimmy Cannon Jimmy Cannon

Line Classes	Date	Angler	Weight	Boat	Skipper		
SHEEPSH	IEAD						
8 12 16 20 30	04/16/06 03/15/02 04/22/06 04/22/05 04/22/05	R.J. Schmelter Terri Eurek R.J. Schmelter Eddie Connelly Eddie Connelly	8 lb. 5 oz. 10 lb 5 oz 9 lb. 5 oz. 12 lb. 8 oz. 11 lb. 0 oz.	Slammer II Sure Strike Slammer II Slammer II Slammer II	Steve Schmelter Duane Eurek Steve Schmelter Steve Schmelter Steve Schmelter		
SNAPPE	R, All						
8 12 16 20 30 50 80	04/27/85 09/15/84 05/11/91 08/21/93 11/03/17 07/30/05	Lewis Hazel Lewis Hazel Jimmy Yglesias Brent McCullough Dell Love Kevin Broderick	10 lb 4 oz 25 lb 10 oz 28 lb 14 oz 18 lb 14 oz 17 lb 4.8 oz. 11 lb. 11 oz.	Gulfstream III Gulfstream II Silverheels Numbers Only Another Fool Slammer II	Jim Bond Jim Bond Bobby Boyette Mike Sloan Bruce Greene, Jr. Steve Schmelter		
SWORD	FISH						
8 12 16 20 30 50 80 Wire	08/27/77	Bruce Ford	325 lb	Roulette	Frank Aliotta		
TARPON	I						
8 12 16 20 30 50	07/16/86 08/19/87 08/04/84	Trey Skinner Mark Covington R. W. Groves, III	64 lb 115 lb 117 lb	Rice Rocket Un-Reel No Name	Brent McCullough David Avant Frant Streiff		
TRIPLE T	TRIPLE TAIL						
8 12 16 20 30	08/13/05 10/04/08 07/30/05 08/13/05 07/30/05	Jackie Johnson Brent McCullough Brent McCullough Brent McCullough Jackie Johnson	15 lb. 0 oz. 11 lb 5 oz 12 lb. 3 oz. 25 lb. 14 oz. 33 lb. 8 oz.	Kick Back Gone to China Next Next Next	Jackie Johnson Brent McCullough Brent McCullough Brent McCullough Brent McCullough		

Line Classes	Date	Angler	Weight	Boat	Skipper
tuna, e	Blackfin				
8 12 16 20 30 50	05/21/83 05/30/98 05/10/06	Don Biggerstaff Michael Simmons Steve Schmelter	24 lb 29 lb 13 oz 26 lb. 4 oz.	Only Money Tireless Slammer II	Jim Piesel Trey Cook Steve Schmelter
tuna, e	Bluefin	(No entries for any line	class to date)		
TUNA, Y	ellowfin				
8 12 16 20 30 50 80 Wire	05/05/00 05/25/90 05/30/80	Kathy Hatcher Leon Campbell Ken Cooper	55 lb 5 oz 115 lb 249 lb 4 oz	Footloose Contentment Fish 'N Fool	Mark Covington Sandy Dixon Bruce Greene
tunny,	Little				
8 12 16 20 30	07/26/80 07/03/76 08/08/87 07/17/93 07/26/80	Mike deVegter S. L. Newberry Kathy Buckhaults Kristen McCuen Tommy Williams	11 lb 8 oz 11 lb 8 oz 12 lb 17 lb 4 oz 18 lb 12 oz	Renegade Fish 'N Fool Kitten Silverheels Renegade	Tommy Williams Bruce Greene W. W. Buckhaults Bobby Boyette Tommy Williams
WAHOO	)				
8 12 16 20 30 50 80 Wire	10/02/82 06/28/80 05/04/00 07/15/82 05/96 10/14/95	W. W. Buckhaults Bernice Morris Eddie Farell Tommy Earl Pope James C. Holton Kevin Broderick	26 lb 55 lb 8 oz 82 lb 10 oz 91 lb 106 lb 8 oz 80 lb 7 oz	Kitten Another World Coastal Mover Miss Judy Fishing Fever Bonehead	W. W. Buckhaults Archie Morris Donnie Arpin Judy Helmey George Patterson Brad Dunham
WEAKFISH					
8 12 16 20 30	07/10/21 11/24/90 11/27/83	Will McAdams Kevin Boyette Chud Fields	1 Lb 8 oz 2 lb 4 oz 1 lb 8 oz	Technique Silverheels Judy-Judy	Wip McCuen Bobby Boyette Darvin Nease

Line Classes	Date	Angler	Weight	Boat	Skipper
WHITIN 8 12 16 20 30	G 07/10/21 07/10/21 07/10/21	Will McAdams Lee McAdams Will McAdams	1 lb 2 oz 1 lb 2 oz 1 lb 0 oz	Technique Technique Technique	Wip McCuen Wip McCuen Wip McCuen



**BILLFISH REGISTRY** 

If a billfish is released an estimate of the length and weight is entered on the application form. The completed form should be given to the tournament Weighmaster or Chairman of the Gamefish Records Committee.

Add to SSFC history... register your Billfish.

	Weight Lbs-Oz	200	210	283	228	103	289-8	177	162	264	186	162	247	236	163-4	166	199-8	353	348	311	323	357	115-12	195	190-8	200	184	207	207	175
	Length Inches	122 +	107	126	135	06	113	110	98	117	96	100	66	110																
	Skipper	O. T. Smith	Herbie Skinner	Bobby Haines	Herbie Skinner	Berbie Skinner	J. G. Hardee, III	Ralph Vick	O. T. Smith	Arthur Fleming	Archie Morris	Bob Quattlebaum	Ralph Vick	Bill Hopkins	Tommy Willis	Bobby Groves	Bill Hopkins	Tommy Willis	David Fleming	Richard Glendye, Jr.	Johnny A. Peters, Jr.	Rick Glendye	Tommy Willis	Tommy Willis	Rick Glendye	Tommy Willis	Tommy Willis	Tommy Willis	Rick Glendye	Rick Glendye
	Boat	Hairy Dog	Crème De Mint	Lavango IV	One Bull	One Bull	Squall	Waterway	Hairy Dog, II	Sanshi	Another World	Full House	Waterway	Wicked Witch	Eagle	High Roller	Wicked Witch	Eagle	Remedy	Ambush	Release 26	Ambush	Eagle	Eagle	Ambush	Eagle	Eagle	Eagle	Ambush	Ambush
TRY		O. T. Smith	John Porter	Robert P. Minis	Richard Shulze	Lindsay Thomas	J. G. Hardee, III	Ted Darvoe	Archie Davis	Michael Fleming	Julian Space	Bob Quattlebaum	Herman Kleinstube	T. A. Hollingsworth	Jerry Barbrey	Bobby Groves	Bill Friday	Johnny Kodak	James P. Black	Robert Groves, III	Johnny B. Peters	W. A. Winburn	A. T. Buddy Dallas	Guy F. Davies	Ray Anderson	James Wright	James H. Dull	Andy C. Thompson	Tony Reardon	Claude Shore, Jr.
<b>BLUE MARLIN REGISTRY</b>	Date	APR 25, 1970	MAY 2, 1971	JUN 19, 1971	JUN 25, 1972	SEP 23, 1972	MAY 11, 1973	MAY 16, 1974	MAY 16, 1974	MAY 16, 1974	MAY 16, 1974	MAY 16, 1974	MAY 6, 1976	MAY 7, 1976	MAY 3, 1977	MAY 11, 1977	MAY 13, 1977	JUN 3, 1978	JUN 1, 1979	JUN 2, 1979	JUN 2, 1979	JUN, 1979	MAY 14, 1980	MAY 20, 1980	MAY 30, 1980	MAY 13, 1981	MAY 23, 1981	MAY 23, 1981	MAY 2, 1982	MAY 2, 1982

Weight <i>Lbs-Oz</i> 317 180 164 491-8 96	85	
Length <i>Inches</i>	96 Released Released Released Released Released Released Released	Released Rel
<b>Skipper</b> Tommy Willis Ralph Vick John Phillips Sandy Dixon, IV Richard Grant, Sr.	Sandy Dixon John Phillips Ray Crawley Jim Bond Tommy Willis Bob Spencer Michael Fleming Jim Bond Michael Fleming Jie Bond	Tommy Willis Tommy Willis Tommy Willis Tommy Willis Henry Minis Roger Hammond Gene Sauers J. T. Turner Charlie Kilpatrick Charlie Kilpatrick Bruce Greene Bruce Greene Bruce Greene Burke Wall O. T. Smith O. T. Smith D. T. Smith Stan Strickland Jimmy Dewberry
<b>Boat</b> Eagle Waterway Bad Habit L'il Man Antares	L'il Man Bad Habit No Problem Gulfstream IV Eagle AWOL Sanshi Gulfstream IV Sanshi Mo Io II	Eagle Eagle Eagle Gulfstream IV Red Heads Salemwolf Sea Green Strike III Fish Finder II Fish YN' Fool Fish Seol Fish Seol Fi
RY (Continued) Angler Henry Shuman Ray C. Crawley John Phillips John Howard, Jr. Richard Grant, Jr.	Eugene Curry June Bobby Birchler Bobby Birchler Bobby Boyette Shack Wimbish, Jr. Walt Bazemore Larry Hauser Charlie Kilpatrick Michael Fleming George Richter	Scott Sharkle Hank McKenney Jim Bond Harry Lowe Joe Sadler Willie Weil David Coxon Michael Simmons Pete Pearson Jane Greene Bruce Greene
BLUE MARLIN REGISTRY <b>Date</b> MAY 19, 1982 JUN 20, 1982 JUN 20, 1982 JUN 20, 1985 JUN 20, 1985	JUN 14, 1985 JUN 14, 1986 AUG 15, 1987 JUN 24, 1988 JUL 2, 1988 MAY 20, 1989 JUN 11, 1989 JUN 11, 1989 JUN 11, 1989	<ul> <li>147 10, 1900</li> <li>147 19, 1990</li> <li>148 19, 1990</li> <li>148 19, 1990</li> <li>148 19, 1991</li> <li>148 1991</li> <li>148 1993</li> <li>1493</li> <li>1494</li> <li>1994</li> <li>1494</li> <li>1494</li> <li>1994</li> <li>1494</li> <li>1994</li> <li>1494</li> <li>1</li></ul>

s Weight Lbs-Oz	ss Weight Lbs-Oz 43 42-3
Length Inches Released Release	Length Inches Released Released Released Released Released Released Released Released Released
Skipper John Bradshaw Frank Boyd John Bradshaw Walter Carson Burke Wall Carl Powell Jackie Johnson Joe Joachimowski Joe Joachimowski Joe Joachimowski Joe Joachimowski Joe Joachimowski Joe Joachimowski Jim Shefifield Jay Ryczkowski Shelby Myrick Shelby My	Skipper Arthur Fleming Michael Fleming Robbie Reid Larry Young Walter Carson, III Matt Key Bill Baker Shelby Myrick Billy Groves Billy Groves
<b>Boat</b> Seaphoria Lonesome Dove Seaphoria Jobsite Trash Man Rusty Hooks Coastal Movers Lazy Bonz Lazy Bonz Hatta Dream Lonesome Dove Sandfiy Early Bird Lucid Interval Lucid Interval Lucid Interval Lucid Interval Samer II Lonesome Dove Wake Up Call Mojito Splitshot War Wolfe Lonesome Dove Lonesome Dove	<b>Boat</b> Sanshi Sanshi Sanshi High Cotton Jacquelyne Jobsite Legal Holiday Miss Lila Miss Lila Misadi Miladi
STRY (Continued) Angler Kevin Bradshaw Paul Tuttle James Cowart Ashley Bart Laura Wall Steve Schmelter Donnie Arpin Don Karpin Don exherry Jimmy Dewberry Jimmy Rodey Thomas Patterson Jim Myrick Thomas Roddey Thomas Roddey Thomas Roddey Thomas Roddey Thomas Roddey Thomas Roddey Wallace Woodward Casey Spivey Chris Lain Jackson Davis	GISTRY Angler Pat Hahn Bobby Boyette Mike McCullough Jack Shearouse Walter Carson, Jr. Drew McCullough Mason Heidt Chris Cook Sam Lewis Walker Groves
BLUE MARLIN REGISTRY Date MAY 13, 2001 JUNE 24, 2001 JUNE 24, 2001 JUNE 24, 2001 MAY 15, 2003 MAY 15, 2003 MAY 15, 2003 MAY 15, 2003 MAY 15, 2003 MAY 15, 2003 MAY 15, 2001 MAY 21, 2011 MAY 21, 2011 MAY 21, 2011 MAY 21, 2013 MAY 21, 2013 MAY 15, 2013 MAY 21, 2013 MAY 21, 2013 MAY 21, 2013 MAY 15, 2020 MAY 15, 2020 MAY 16, 2023 MAY 16, 2023 MAY 16, 2023 MAY 16, 2023 MAY 16, 2023	WHITE MARLIN REGISTRY <b>Date A</b> IUN 20, 1982 PR JUN 22, 1984 BB JUN 22, 1991 MB JUN 12, 1991 MB JUN 12, 2003 DD JUN 25, 2009 MB JUN 22, 2013 CC JUN 22, 2019 SS APRIL 30, 2019 SS

<b>Skipper</b> Arthur Fleming Tommy Miller Tom Guerry Arthur Fleming	J. A. Peters J. A. Peters Archie Morris Charles W. Pidgeon Bob Quattlebaum Herbie Skinner Bobby Haines Bob Quattlebaum Frank M. Johnson W. W. Buckhaults Henry Ambos Johnny Peters Johnny Peters Johnny Smith Tommy Smith	Bill Hopkins Archie Morris Bruce Greene Lee Adler Arthur Fleming Bruce Greene Bruce Greene Bruce Greene Bruce Greene Richard Grant Richard Grant Rick Glendye Tony Reardon Tony Reardon Tony Reardon
<b>Boat</b> Sanshi Phyllis Clara "C" Sanshi	Jaeger III Jaeger III Another World Cysto Kid Crème De Mint Lovango III Full House Skyi II Kitten Lou Cindy Jaeger Jaeger Hairy Dog	Another World Sunchaed Witch Another World Fish 'N Fool Sweet Potatoe Sanshi Fish 'N Fool Fish 'N Fool Fish 'N Fool Antares Ambush Crack of Dawn Crack of Dawn Crack of Dawn
<b>Angler</b> Bill Vonier Don McKissick A. Pratt Adams Oscar Davis	Sam M. Peters Betty Morris Joyce Pidgeon Fred Quattlebaum Tommie Green Bob Minis, Jr. Julian Quattlebaum William Wolfe, Jr. Douglas Salter, Jr. Mildred Ambos Jeanne Papy John Peters, Jr. Gil Stacy Bobby Groues	Annette Ford Bill Friday Henry Monsees Ann McGaughey Fred Wessels Joe Slaughter Thomas Ewaldsen Lloyd Newberry Lloyd Newberry Cane Tanner Ray P. McCullough Willlie Fields Bruce Greene, Jr. Richard Grant John Zook Bruce Greene, Jr. Bruce Greene, Jr. Ralph Hinz Ralph Hinz
SAILFISH REGISTRY Date JUL 25, 1968 JUL 27, 1968 SEP 2, 1968 II N 18, 1969	JUN 29, 1969 JUL 4, 1969 JUL 4, 1969 JUL 25, 1970 JUL 7, 1970 JUL 7, 1971 AUG 7, 1971 AUG 7, 1971 AUG 5, 1972 JUL 22, 1972 JUL 22, 1972 JUL 22, 1972 JUL 22, 1972 JUL 22, 1972 SEP 7, 1974 SEP 7, 1974 SEP 7, 1974	

Weight Lbs-Oz	37	46	48	38 35	45-12 40	43 26	52 32-8 25	26 3-4 2-12 2-12
Length <i>Inches</i> 81 71 71 74 74 79 79 79 79 73	76 86	77 68 62 82 82	37 81 Released	78 76 79	89 + 87	89		

hes Weight Lbs-Oz		, 34-6	34-8	27-8		34-8	34-8	38-3	28			42-8				26-1							38-5			24									
Length Inches	)				Released				75	Released	57	06	Released	Released	Released	80	Released	Released	Released	Released	Released	Released	59 +	Released	Released	64	Released	Released	Released	Released	Released	Released	Released	Released	Released
Skipper	Tommy Willis Iim Peised	Tommy Willis	Tommy Willis	David Avant	Tommy Willis	Tommý Willis	Judy Helmey	Barry Scott	Sandy Dixon	Richy Glendye	Brent McCullough	Bobby Boyette	John Porter	Jackie Johnson	Ernie Rubadue	Ray Darley	Bruce Spencer	Bruce Greene	Wip McCuen	Tommy Willis	Jim Bond	Jack Mullican	Brent McCullough	Fred Bergen	Tommy Willis	Toby Roberts	Duane Eurek	Eddie Perry	Bruce Greene	Ron Owen	Ron Owen	Ron Owen	Jim Lynah	Bobby Boyette	Bobby Boyette
Boat	Eagle Only Money	Eagle	Eagle	Unreel	Eagle	Eagle	Miss Judy Too	Top Banana	Ľil Man	Ambush	Dealer's Choice	Silverheels	Charisma	Priority	Ruff Stuff	Pain Killer	AWOL	Fish 'N Fool	Policy Change	Eagle	Hines Farley 34	Reel Excited II	Salemwolf	Legal Holiday	Eagle	Do It Cuz	Sure Strike	Obsession	Fish 'N Fool	Hat Cat Blue	Hat Cat Blue	Hat Cat Blue	My Cin	Silverheels	Silverheels
<ul><li>(Continued)</li><li>Angler</li></ul>	David C. Runcy lim Peicel	Jimmy Matthews	Don F. Hulsey	Mark Covington	Jim Trapnell	Jack Donaldson	Joe Phillips, Jr.	Charles Rockwell	Wistar Lewis	Jay Smith	Frank Hernandez	Lon Stull	Sam Marshall	Jim Lynch	Rex Nomeyko	Ray Darley	Dan Spencer	Jane Greene	Virginia Broderick	Bill Price	Lewis Hazel	Tew Martin	Laura Hammond	Stuart Sligh	Jim Mercer	Travis Roberts	Duane Eurek	Scott Buck	Bruce Greene, Jr.	Mike Sancomb	Peggie Owen	Peggie Owen	Jessica Lynah	Steve Magune	Frank Bedell
SAILFISH REGISTRY (Continued) Date Anglei	SEP 18, 1982 OCT 3 1982	JUN 29, 1983	JUN 29, 1983	AUG 6, 1983	AUG 31, 1983	AUG 31, 1983	SEP 4, 1983	SEP 10, 1983	JUN 14, 1986	JUL 25, 1987	JUN 13, 1988	SEP 3, 1988	MAY 13, 1989	MAY 27, 1989	OCT 7, 1989	SEP 1, 1990	MAY 11, 1991	JUN 1, 1991	JUL 6, 1991	JUL 31, 1991	AUG 18, 1991	JUN 20, 1992	JUL 25, 1992	MAY 22, 1993	JUN 4, 1993	JUL 3, 1993	AUG 6, 1994	APR 22, 1995	JUL 29, 1995	APR 27, 1996	APR 27, 1996	MAY 4, 1996	JUN 22, 1996	AUG 17, 1996	AUG 17, 1996

Weight Lbs-Oz

Angler

ength Inches teleased Released teleased teleased teleased teleased teleased teleased teleased teleased teleased Released teleased teleased teleased teleased teleased

**3rent McCullough** oe loachimowski oe Joachimowski Walter Carson, II iruce Green, Jr taphael Roybal Stan Strickland ohn Bradshaw ohn Bradshaw ay Ryczkowski ay Ryczkowski Carter Mobley Carter Mobley Carter Moblev **Bruce Greene** Shelby Myrick **Bruce Greene** ommy Willis **Bruce Greene 3ruce Greene 3ruce Greene Bruce Greene** ommv Willis shelby Myrick **Arne Vorwig Burke Wall 3urke Wall** O. T. Smith **3urke Wall Burke Wall** Frank Boyd **3urke Wall Surke Wall Burke Wall** rank Boyd rank Boyd ikipper

onesome Dove V -onesome Dove V onesome Dove V **Nother Fool Miss Carlisle** ish 'N' Foo ish 'N' Foo Fish 'N' Foo Fish 'N' Fool Fish 'N' Foo Fish 'N' Fool Fish 'N' Foo Fish 'N' Foo [ ]'s Hooker Early Bird Fish N Fool Covey Rise Fool 'ish'n Fool Covey Rise Hairy Dog Covey Rise rash Man rash Man **Frash Man Irash Man** rash Man rash Man rash Man Lazy Bonz Seaphoria Seaphoria .azy Bonz Early Bird Reposado obsite chatzi oat

Mitch Pennington **Davis Levengood** 

celly Wall

Jary Wammock

syan S. Martin

Capt. Shelby Myrick, IV Bruce Greene, Jr. ay Ryczkowski Jr. shelby Myrick IV Walter Carson, Jr. **Bruce Greene**, Jr. **3ruce Greene**, Jr. 3ruce Greene, Jr. Alex Kalinowski **Sevin Broderick** Norbert Stenzel ay Ryczkowski homas Koncul tyan S. Martin oseph Koncul oseph Koncul Carter Mobley **Kelly Schubert** oseph Koncul Rachel Parnell oel Shanklin Clav Moblev **Duane Eurek** Clay Mobley **Brian O'Dell Billy Dorsey** Scott Gelok Charlie Roy ulio Cortes **David Lane** Ben Wall

SAILFISH REGISTRY (Continued) AUG 13, 2005 AUG 13, 2005 AUG 13, 2005 AUG 13, 2000 MAY 26, 2004 MAY 14, 2005 AUG 13, 2005 MAY 23, 2008 MAY 30, 2015 MAY 14, 2016 MAY 21, 2016 MAR 25, 2017 MAY 25, 2018 MAR 25, 2001 MAY 17, 2003 MAY 30, 2003 OCT 21, 2006 IUN 29, 2007 IUN 25, 2009 IUN 24, 1999 IUN 30, 2002 AUG 4, 2007 UN 25, 2009 MAY 1, 2004 AUG 6, 2005 SEPT 2, 2005 AUG 5, 2017 IUL 29, 2001 MAY 1, 2003 ULY 5, 2008 APR 7, 2001 IUL 29, 2001 IUL 8, 2000 UN 9, 2018 UL 8, 2000 SEP 9, 1996 Date

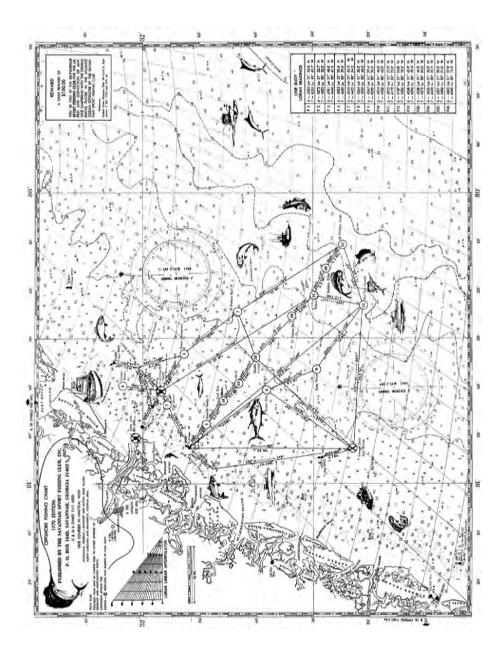
Weight <i>Lbs-Oz</i>	Weight Lbs-Oz 325 37-4 61-6 86 47-12 78-7	Weight Lbs-Oz	Weight <i>Ibs-Oz</i>
Length Inches Released Released Released Released Released Released Released Released Released Released Released	Length Inches 137	<b>Length <i>Inches</i></b> Released	Length Inches Released Released Released Released Released Released Released Released Released Released Released Released
<b>Skipper</b> Bert Klein Billy Croves Shelby Myrick Shelby Myrick RI Schmelter Billy Groves RI Schmelter RJ Schmelter RJ Schmelter	<b>Skipper</b> Sumner Pingree Arthur Fleming Bill Hopkins Bill Hopkins R] Schmelter	<b>Skipper</b> Bert Klein	<b>Skipper</b> Oliver Whipple Shelby Myrick Larry Austin Larry Austin Larry Austin Larry Austin Larry Austin Scott Stroop Scott Stroop Scott Stroop
<b>Boat</b> Wake Up Call Miladi Trash Man War Wolfe Miladi Miladi No Frustrations Doubled Up	<b>Boat</b> Roulette Ambush II Sanshi Wicked Witch Wicked Witch Doubled Up	<b>Boat</b> Wake Up Call	<b>Boat</b> Solace Money Shot River Rat River Rat Red Rider Red Rider Red Rider
iontinued) Angler Jim Myrick Walker Groves Kyle Clarke Lee Kennedy Casey Spivey Bruce Greene III Preston Andrews RJ Schmelter Steve Schmelter	.Y Angler Bruce Ford Rick Glendye Erwin Woodward, III W. H. Lippitt W. E. Hutchinson Amy Funderbark	<b>Angler</b> Jim Myrick	Angler Oliver Whipple Karen Loufridge Ben Gross Larry Austin James Austin Jim Austin Mike DeMell Scott Stroop Jack Groover Richard Gernier
SAILFISH REGISTRY (Continued) <b>Date</b> OCT 6, 2018 APR 28, 2020 JUN 25, 2020 JUN 25, 2020 MAY 2, 2021 MAY 2, 2021 MAY 17, 2021 MAY 17, 2021 APR 20, 2023 Steve 5, 2023 APR 20, 2023 APR 20, 2023 Steve 5, 2023 Steve 6, 2014 Continued) Continued Contin	SWORDFISH REGISTRY Date AUG 27, 1977 1978 JUN 2, 1979 MAY 31, 1980 MAY 31, 1980 MAY 31, 1980 MAY 4, 2023	SPEARFISH REGISTRY <b>Date</b> APR 30,2019	TARPON REGISTRY Date JULY 24,2009 JULY 24,2009 JUN 30, 2014 JULY 19, 2015 JULY 14, 2018 JULY 14, 2018 JULY 14, 2018 JULY 14, 2018 JULY 6, 2019 AUG 4, 2021 JUL 2, 2022

## GEORGIA SALTWATER GAMEFISH MEN'S AND WOMEN'S RECORDS UPDATE: 2022

SPECIES	М	EN'S RECORD	W	OMEN'S RECORD
SPECIES	WEIGHT	MALE ANGLER (year)	WEIGHT	FEMALE ANGLER (year)
Amberjack, Greater	92 lb. 1 oz.	Ben W. Key. Jr. (1975)	72 lb. 8 oz.	Tricia L. Nicosia (1986)
Barracuda, Great	54 lb. 8 oz.	Wayne Hall (1999)	47 lb. 8 oz.	Marie Franklin (1999)
Bass, Black Sea (tie)	5 lb. 11 oz.	J.C. Hadden, Jr. (1994)	4 lb. 8 oz.	Evelyn B. Carter (1983)
	5 lb. 12 oz.	Willie J. Oakman (1998)		
Bluefish*	17 lb. 12 oz.	Gary Q. Altman (1980)	14 lb. 4 oz.	Kathy Sikes (1986)
Cobia	88 lb. 12 oz.	Jeffrey Clark (1985)	68 lb. 5 oz.	Wanda Carroll (1999)
Croaker, Atlantic	5 lb. 12 oz.	David Flynt (1977)	2 lb. 11 oz.	Caroline Hicks (2014)
Dolphin (tie)	67 lb. 6 oz.	Michael Sheppard (1997)	54 lb. 8 oz.	Romona Arsenault (1977)
Dolphin (de)	67 lb. 9.6 oz.	Will Owens (2019)	54 10. 0 02.	Nomona Aisenadir (1377)
Drum, Black	92 lb. 0 oz.	John H. Thomas Jr. (2010)	80 lb. 0 oz.	Jennifer Swenson (2009)
Drum, Red (Channel Bass)*	47 lb. 7 oz.	Richard Price (1986)	38 lb. 13 oz.	Sandra Price (1986)
Flounder (Composite)	15 lb. 8 oz.	Walter C. Hewitt (1982)	15 lb. 10 oz.	Janice Youmans (1990)
Grouper, Gag	38 lb. 0 oz.	David Sapp (2002)	20 lb. 0 oz.	Joyce L. Richards (1984)
Grouper, Goliath*	124 lb. 0 oz.	James Chumley (1976)	Harvest prohibited,	therefore record no longer allowed.
Grouper, Red	26 lb. 6.4 oz.	Bruce C. Barlett, Jr (2021)	19 lb. 2 oz.	Karen Kratzer (2016)
Grouper, Scamp	27 lb. 2 oz.	Jakob Hallstrom (2014)	23 lb. 6 oz.	Kathy Wash (1987)
Grouper, Warsaw	252 lb. 0 oz.	Gene Whitehurst (1981)	Harvest prohibited,	therefore record no longer allowed.
Jack, Crevalle	38 lb. 8 oz.	Lex Bazemore (2001)	30 lb. 6 oz.	Ann Allen (1981)
Kingfish (Whiting)	2 lb. 12 oz.	Harold Guinn (1975)	2 lb. 4 oz.	Lois E. Guinn (1975)
Ladyfish	3 lb. 12 oz.	Dwight Thornton (1977)	5 lb. 0 oz.	Marjorie Nighbert (1978)
Mackerel, King	75 lb. 12 oz.	Joe H. Bell (2004)	45 lb. 7 oz.	Jessica Pace (2016)
Mackerel, Spanish	8 lb. 4 oz.	James I. Geiger (1991)	7 lb. 14 oz.	Ida Knight (1988)
Marlin, Blue*	491 lb. 8 oz.	John C. Howard, Jr. (1985)	178 lb. 0 oz.	Susan D. Meek (1985)
Marlin, White*	49 lb. 12 oz.	Thomas Hester (1986)	Harvest prohibited,	therefore record no longer allowed.
Mullet, Striped	9 lb. 3 oz.	Steve Middleton (1994)	Mir	nimum weight: 4 lbs.
Pinfish	1 lb. 15 oz.	Ty Cobb (2017)	12.8 oz.	Jordan McCullough (2018)
Pompano, African	40 lb. 0.48 oz.	Richard Bjorneby (2021)	25 lb. 13 oz.	Jennifer Roberts (2016)
Pompano, Florida	5 lb. 4 oz.	Bill Knightbuford (2002)	1 lb. 7 oz.	Laura A. Cheek (1982)
Porgy (Composite)	15 lb. 14 oz.	Louis F. Jiran (1988)	Mir	nimum weight: 3 lbs.
Porgy, Red	5 lb. 6 oz.	Jimmy Ginn (1980)	Mir	nimum weight: 4 lbs.
Runner, Rainbow	17 lb. 12 oz.	Tyler Bond (1984)	Mir	nimum weight: 5 lbs.
Sailfish*	65 lb. 0 oz.	Vann Downs (1981)	38 lb. 5 oz.	Laura Hammond (1992)

## GEORGIA SALTWATER GAMEFISH MEN'S AND WOMEN'S RECORDS UPDATE: 2022

	М	EN'S RECORD	W	'OMEN'S RECORD
SPECIES	WEIGHT	MALE ANGLER (year)	WEIGHT	FEMALE ANGLER (year)
Seatrout,Spotted	9 lb. 7 oz.	Tommy Hall (1976)	7 lb. 8 oz.	Amanda Wooten (1990)
Shark, Blacktip	131 lb. 0 oz.	Albert Lee Boyd (1978)	148 lb. 0 oz.	Allison Gerber (2008)
Shark, Bonnethead	22 lb. 8 oz.	Zachery Gross (2009)	22 lb. 11.5 oz.	Amanda Page (2012)
Shark, Bull	455 lb. 0 oz.	Mark D. Noble (1978)	121 lb. 9 oz.	Jennifer Swenson (2011)
Shark, Dusky*	272 lb. 8 oz.	Bill Hunter (1978)	6 lb. 2 oz.	Wendy Mead (1982)
Shark, Hammerhead	770 lb. 0 oz.	Charlie Marshall (1973)	10 lb. 0 oz.	Katherine Bullis (1985)
Shark, Lemon	375 lb. 0 oz.	Thomas Winslow (1974)	322 lb. 0 oz.	Deborah Carpenter (2011)
Shark, Mako	440 lb. 0 oz.	Tyler Gary (2017)	N	o minimum weight
Shark, Nurse	244 lb. 0 oz.	Bill Watson (1981)	Mir	imum weight: 50 lbs.
Shark, Sandbar (Brown)*	158 lb. 8 oz.	Chet Lee Kirby (1979)	124 lb. 0 oz.	Dorothea Bays (1985)
Shark, Sand Tiger*	290 lb. 0 oz.	Billy Castle (1977)	212 lb. 6 oz.	Clara Adams (1984)
Shark, Spinner	145 lb. 6 oz.	Edward J. Hawie (2009)	Mir	imum weight: 50 lbs.
Shark, Thresher	116 lb. 0 oz.	Mark D. Noble (1976)	Mir	imum weight: 50 lbs.
Shark, Tiger	794 lb. 0 oz.	Chuck Hall (1975)	190 lb. 0 oz.	Pam Page (2012)
Sheepshead	14 lb. 14 oz.	Ralph V. White (2002)	12 lb. 9 oz.	Linda Carroll (2003)
Snapper, Cubera	10 lb. 0 oz.	Chris Gray (2012)		-
Snapper, Gray	12 lb. 9 oz.	David Blackshear (2011)	10 lb. 4 oz.	Becky Manley (2015)
Snapper, Mutton	18 lb. 6.56 oz.	Benjamin Lewis (2019)	18 lb. 9.92 oz.	Janet Monroe (2019)
Snapper, Red	37 lb. 8 oz.	Bill Shearin, Jr. (1988)	29 lb. 8 oz.	Phyllis Thompson (1989)
Snapper, Vermillion	3 lb. 11 oz.	Scott Funderburk (2018)	3 lb. 10 oz.	Alli Deyoung (2018)
Snapper, Yellowtail	5 lb. 0 oz.	Eddie N. Vanmeter II (2014)		-
Snook	10 lb. 2 oz.	Lester Rooks (1990)	10 lb. 6 oz.	Marlene Patton (2008)
Spadefish, Atlantic	13 lb. 2 oz.	Shahram Zare (2004)	11 lb. 5 oz.	Deidra H. Jeffcoat (2003)
Swordfish	205 lb. 8 oz.	Brendin A. Page (2014)	N	o minimum weight
Tarpon	161 lb. 0 oz.	C. Edwards (1995)	139 lb. 0 oz.	Wendy A. Mead (1986)
Triggerfish, Gray	11 lb. 3 oz.	Dean Williams (1989)	11 lb. 5 oz.	Elizabeth Zeagler (1987)
Tripletail	38 lb. 14 oz.	Kyle Thigpen (2005)	29 lb. 6 oz.	Jordan Davis (2017)
Tuna, Blackfin	40 lb. 8 oz.	Tyler Deal (2016)	30 lb. 8 oz.	Penny Morgan-Turner (1999)
Tuna, Yellowfin	249 lb. 2 oz.	Ken Cooper (1980)	165 lb. 4 oz.	Anne Smith (1973)
Tunny, Little	22 lb. 1 oz.	Rusty Blackburn (2017)	20 lb. 0 oz.	Str. Mary Clarice (1973)
Wahoo	123 lb. 3 oz.	Michael Stefanick (2000)	77 lb. 0 oz.	Linda Li-Chao Yang (1988)
Weakfish (Summer Trout)	6 lb. 8 oz.	Frank Taylor (1976)	Mi	nimum weight: 3 lb.



Designated on Offshore Fishing Chart published by Savannah Sport Fishing Club, 1970 Edition **OFFSHORE FISHING DROPS** 

DRC	DROP DESIGNATION	LOR	LORAN C	Latitude/Longitude	Longitude
F2	Fish Haven	45574.0	61272.9	31° 55,8' N	80° 43.7' W
F3	Tower Obstruction	45499.6	61196.3	31° 52.7' N	80° 33.2' W
F5	Spanish Banks South	45562.0	61345.5	31° 48.8' N	80° 47.5' W
F6	Gaskin Banks	45587.5	61192.4	32° 03.6' N	80° 39.6' W
F7	10 Fathom Reef North	45403.1	61173.0	31° 43.2' N	80° 24.5' W
F8	Bonito Hole	45467.4	61173.0	31° 38.2' N	80° 40.5' W
F9	King Haven	45395.8	61350.9	31° 29.4' N	80° 36.3' W
F10	Coal Ship	45521.9	61320.5	31° 46.0' N	80° 43.0' W
FII	Sailfish Ground	45274.2	61280.3	31° 21.2' N	80° 23.0' W
F12	20 Fathoms South	45227.1	61156.7	31° 24.8' N	80° 10.6' W
F15	SE-15	45485.4	61305.4	31° 42.9' N	80° 39.4' W
F20	Middle Ground	45440.6	61272.5	31° 40.2' N	80° 34.0' W
F30	15 Fathom Reef	45411.8	61178.3	31° 43.8' N	80° 25.5' W
F35	Wahoo	45312.8	61215.8	31° 30.0' N	80° 21.0' W
F40	Dolphin Ridge	45270.5	61181.3	31° 27.8' N	80° 15.5' W
Nort	North Snapper Banks	45349.2	61044.1	31° 46.3' N	80° 11.9' W
King	Kingfish Drop	45401.6	61124.9	31° 46.5' N	80° 21.1' W
NOA	NOAA Buoy	45153.4	60818.2	31° 39.7' N	79° 39.6' W





MEN'S & WOMEN'S APPAREL & ACCESSORIES



BROUGHTON STREET PLANT RIVERSIDE TWELVE OAKS BLUFFTON

jparkerItd.com f 💿

CAPTAIN'S SIGNATURE	-	WEIGHMAST	TER	DATE	ANGLER TOTAL	WEIGHT #OFFISH
ANGLER		BOAT		AREA	BOAT TOT	ALWEIGHT
$\square MEMBER \square Y$ $S A V A N$		GUEST	ORT F	IS	HING	CLUB
						HEET
SPECIES		QTY	TOTAL WEI			
COBIA <sup>*</sup>		EDERALREGS	Lbs.	Tenths	1 PER LB.	TOIRT TOTAL
DOLPHIN <sup>*</sup>	20FL	10	Lbs.	Tenths	1 PER LB.	
MACKEREL, King <sup>*</sup>	24FL	3	Lbs.	Tenths	1 PER LB.	
MACKEREL, Spanish <sup>*</sup>	12FL	15	Lbs.		1 PER LB.	
SNAPPER <sup>*</sup>		REGULATIONS	Lbs.	Tenths	1 PER LB.	
GROUPER*		REGULATIONS	Lbs	Tenths	1 PER LB.	
SWORDFISH		REGULATIONS	Lbs	Tenths	1 PER LB.	
TUNA, Blackfin		REGULATIONS		Tenths	1 PER LB.	
TUNA, Bluefin		REGULATIONS	Lbs	Tenths	1 PER LB.	
TUNA, Yellowfin	SEE FEDERAL	REGULATIONS	Lbs	Tenths	1 PER LB.	
WAHOO		2	Lbs	Tenths	1 PER LB.	
BASS, Black Sea <sup>~</sup> 13 inch limit in Federal Waters	12TL /7 per angler	15	Lbs	Tenths	1 PER LB.	
BASS, Striped	22TL	2	Lbs	Tenths	1 PER LB.	
DRUM, Black	14TL	15	Lbs.	Tenths	1 PER LB.	
DRUM, Red <sup>*</sup>	14TL	5	Lbs	Tenths	1PERLB.	
	23TL	N/A	RELEASE (Area	a A Only)	15 EACH	
FLOUNDER	12TL	15	Lbs.	Tenths	1 PER LB.	
SEATROUT	14TL	15	Lbs.	Tenths	1 PER LB.	
SHEEPSHEAD	10TL	15	Lbs.	Tenths	1 PER LB.	
TARPON	68TL	1	RELEAS	E	75 EACH	
TRIGGER FISH	12FL	20	Lbs.	Tenths	1 PER LB.	
TRIPLETAIL	18TL	2	Lbs.	Tenths	1 PER LB.	
WEAKFISH	13TL	1	Lbs.	Tenths	1 PER LB.	
WHITING		N/A	Lbs.	Tenths	1 PER LB.	
BLUE MARLIN*	N/A	N/A	RELEASE (Area		300 EACH	
WHITE MARLIN*	N/A	N/A	RELEASE (Area	• /	200 EACH	
SAILFISH <sup>*</sup>	N/A	N/A	RELEASE (Area		100 EACH	
UNIDENTIFIABLE BILLFISH	N/A	N/A	RELEASE (Area	• /	SCOREDas SAILFISH	
*These species are also federa		3 to 200 miles of				


\*These species are also federally managed from 3 to 200 miles offshore. Amberjack, Barracuda, Bluefish, Bonito, Jack Crevalle and Little Tunny may be weighed for line class records only

Amoepjack, Baffacuda, Bluensi, Bolino, Jack Crevine and Line 1 unity may be weighed for mic cass feed Red Drum Release (23" of longor) Per Angler - 15 Points, One fish per boat, Area A Only (1) inshore (A) 70' or less (B) 71' -160' (C) 161' or more 5 Fish Maximum for Area 1. The 5 fish can be comprised of trout, flounder and up to 2 red fish. 10 Fish Maximum for Areas A,B,&C (FL) Fork Length (TL) Total Length (LJIL) Lower Jaw Fork Length

Inshore Young Anglers may weigh 10 fish of any species on score sheet.

Source 2018 Georgia Sport Fishing Regulations. Regulations subject to change. Also see Federal Regulations

ANGLERS ARE RESPONSIBLE FOR COMPLIANCE WITH CURRENT REGULATIONS





## COOMER, COOMER & ROUTHIER, P.C.

Certified Public Accountants Professional Consultants

# Richard A. Coomer, C.P.A. Donald R. Coomer, C.P.A. Michael D. Routhier, C.P.A.

P.O. Box 1598 810 East 67th Street Savannah, GA 31402 912-691-1929 fax 912-356-3837